# LONG TERM MONITORING PLAN

# STUDY AREA 5

# NEW JERSEY CITY UNIVERSITY (SITES 090 AND 184) AND FORMER MORRIS CANAL SITE (SITE 153 NORTH)

JERSEY CITY, NEW JERSEY

Prepared for:



115 Tabor Road Morris Plains, New Jersey 07950

Prepared by:

Amec Foster Wheeler Environment & Infrastructure, Inc. 200 American Metro Boulevard, Suite 113 Hamilton, New Jersey 08619



**NOVEMBER 2016** 

# **TABLE OF CONTENTS**

1.0	INTRODUCTION1						
	1.1	1 Purpose and Scope					
	1.2	Document Organization3					
2.0	SITE	SITE BACKGROUND5					
	2.1	Site Description					
		2.1.1	NJCU West Campus (Sites 090 and 184)	5			
		2.1.2	Former Morris Canal (Site 153 North)	9			
		2.1.3	Existing Administrative and Institutional Controls	11			
3.0	MONITORING PLAN						
	3.1	Comn	nercial AOC Quarterly Inspections and Monitoring	20			
		3.1.1	Timing of Inspections	20			
		3.1.2	Chromium Remedy Visual Inspections	20			
		3.1.3	Surface Grade Visual Inspections	21			
		3.1.4	Differential Settlement Visual Inspections	21			
		3.1.5	Disturbance Visual Inspections	21			
		3.1.6	Burrowing Animals Visual Inspection	22			
		3.1.7	Vegetative Cover Visual Inspection	22			
		3.1.8	Warning Sign Inspections	22			
		3.1.9	Groundwater Monitoring and Sampling	22			
		3.1.10	Residential AOC Monitoring	23			
	3.2	Site 1	53 North Annual Inspections	24			
		3.2.1	Timing of Inspections	24			
		3.2.2	Chromium Remedy Inspections	25			
		3.2.3	Warning Sign Inspections	25			
	3.3	Conti	ngency Plan	25			
		3.3.1	Asphalt Degradation and Maintenance	26			
		3.3.2	Commercial AOC Chromium Remedy Disturbance	27			
		3.3.3	Commercial AOC Groundwater Levels and Quality	38			
		3.3.4	Vegetative Cover Degradation	39			
4.0	REPORTING						
	4.1	Quart	terly and Annual Reporting	40			
		4.1.1	Chromium Remedy Disturbance Reports	41			
		4.1.2	Reporting on Follow-Up to Quarterly Visual Inspection	ns42			
		4.1.3	Reporting on Follow-Up to Quarterly Groundwater Mo	nitoring42			

TABLE OF CONTENTS Honeywell

	4.2	Biennial Certification Reports	42
	4.3	Monitoring Plan Update and Procedures for Changes	44
	4.4	Contingency Plan Update/Notice to Stakeholders	44
5.0	HON	NEYWELL PROGRAM ORGANIZATION	47
6.0	REF	'ERENCES	49
7.0	LIST	Γ OF ACRONYMS AND ABBREVIATIONS	50

# **ILLUSTRATIONS**

Illustration 1: NJCU Commercial Area – Cap Profile

Illustration 2: Site 153 North - Cap Profile

# **TABLES**

Table 1: LTMP Inspection & Reporting Timetable

#### **FIGURES**

Figure 1: Site Location Map of Study Area 5 NJCU & Site 153 North

ii

Figure 2: Remedial Actions for Chromium

Figure 3: Cap Cross Sections

Figure 4: Groundwater Monitoring Well Location Map

TABLE OF CONTENTS Honeywell

#### **APPENDICES**

Appendix A: Relevant Regulatory Correspondence
- NJDEP No Further Action Letter: Sites 090/184 and 153 North

- NJDEP Remedial Action Soil Permit for NJCU Commercial Area

Appendix B: As-Built Drawings of NJCU Chromium Remediation and

Commercial AOC Redevelopment

B-1: NJCU Chromium Remedy As-Built Figures

B-2: NJCU Commercial AOC Redevelopment As-Built Figures

B-3: Site 153 North Chromium Remedy As-Built Figures

Appendix C: Deed Notice NJCU Commercial Area

Appendix D: Deed Notice Site 153 Former Morris Canal

Appendix E: Example Annual / Quarterly Inspection Forms

Appendix F: NJDEP Remedial Action Protectiveness/Biennial Certification Form

Appendix G: Subsurface Work Authorization Form / Digging and Excavation

Permit for the NJCU West Campus Chromium Remedy

Appendix H: Subsurface Work Authorization Forms / Digging and Excavation

Permit for Site 153 Former Morris Canal

H-1: Site 153 Dig Permit for Work by BMUA

H-2: Site 153 Dig Permit for Work by Non-BMUA Entities

Appendix I: Map Showing Locations of Warning Signs in the NJCU Commercial

AOC and Example Signage

Appendix J: Reference Cap/Liner Specifications for NJCU Commercial Area

Appendix K: Worker Training Manual (separate bound document)

Appendix L: Shallow Groundwater Document (to be included with finalized)

Appendix M: Quarterly Groundwater and Soil Chromium Remedy Monitoring

Report Format

# **TABLE OF CONTENTS**

This Long Term Monitoring Plan is hereby approved by the following parties and each agrees to abide by the obligations placed upon them by this Long Term Monitoring Plan.

John Dr. monis	1/4/17
Heneywell - Global Remediation Director	Date
Bayonne Municipal Utilities Authority - Director	Date
New Jersey City University	Date
Director of Campus Planning	
Facilities and Construction Management	A contract of the second of the second
Vice President for Administration and Finance S.B. 1/17/20	The same of the sa
Alicia C. Alcorn, counsel for plaintiffs	Date
Hackensack Riverkeeper, Inc.,	
William Sheehan, Lawrence Baker,	

Rev. Winston Clarke

This Long Term Monitoring Plan is hereby approved by the following parties and each agrees to abide by the obligations placed upon them by this Long Term Monitoring Plan.

*	<u> </u>
Honeywell - Global Remediation Director	Date
E Bal	12,27.16
Bayonne Municipal Utilities Authority - Director	Date
V	
New Jersey City University	Date
Director of Campus Planning Facilities and Construction Management Use President For Johnstra from and Finance J. 1/17/2	2017
Alicia C. Alcorn, counsel for plaintiffs	Date
Hackensack Riverkeeper, Inc.,	
William Sheehan, Lawrence Baker,	

Rev. Winston Clarke

This Long Term Monitoring Plan is hereby approved by the following parties and each agrees to abide by the obligations placed upon them by this Long Term Monitoring Plan.

Honeywell - Global Remediation Director

Date

Bayonne Municipal Utilities Authority - Director

Date

New Jersey City University

Director of Campus Planning

Facilities and Construction Manager

Date Date

Alicia C. Alcorn, counsel for plaintiffs

Hackensack Riverkeeper, Inc.,

William Sheehan, Lawrence Baker,

Rev. Winston Clarke

Date

This Long Term Monitoring Plan is hereby approved by the following parties and each agrees to abide by the obligations placed upon them by this Long Term Monitoring Plan.

Honeywell - Global Remediation Director

Date

Bayonne Municipal Utilities Authority - Director

Date

New Jersey City University

Director of Campus Planning

Vice the dent for timere did.

Alicia C. Alcorn, counsel for plaintiffs

Hackensack Riverkeeper, Inc.,

William Sheehan, Lawrence Baker,

Rev. Winston Clarke

# 1.0 INTRODUCTION

#### 1.1 PURPOSE AND SCOPE

For any terms used in this document that are defined terms in the Consent Decree Regarding Remediation of the New Jersey City University (NJCU) Redevelopment Area (including Site 153 North) (the "NJCU Consent Decree"), the NJCU Consent Decree definitions will apply. <sup>1</sup>

Any reference to Honeywell, NJCU, or BMUA in this document shall include Honeywell, NJCU or BMUA, as the case may be, and its respective agents and contractors. Reference to Honeywell, BMUA, NJCU, or plaintiffs shall include each party's successors, assigns, heirs, corporate parents, subsidiaries and affiliates as set forth in paragraph 152 of the NJCU Consent Decree. For purposes of this Long Term Monitoring Plan, the provisions of this Long Term Monitoring Plan are not applicable to NJCU lessees or sub-lessees that are prohibited from conducting subsurface work in the Commercial AOC and intrusive activities that will disturb the Chromium Remedy.

On or about September 21, 2015, NJCU entered into a Ground Lease with CRT Holdings, LLC ("CRT") of property known as Block 6 of the West Campus a/k/a Block 21902.01, Lot 1 as shown on the Major Subdivision Plan of Block 21902 ("Block 6"). Part of Block 6 is within the NJCU Commercial AOC on the NJCU West Campus Site and thus subject to Court oversight under the NJCU Consent Decree. On the same date, NJCU also entered into a Project Development Agreement with CRT. The Ground Lease requires, among other things, that CRT develop and construct on Block 6 a building known as Building 6 and, in connection therewith, comply with the obligations of NJCU under the provisions of the Deed Notice and Consent Decree. The Project Development Agreement also requires that CRT comply with the Deed Notice and Consent Decree relating to any and all planned

<sup>&</sup>lt;sup>1</sup> The Consent Decree Regarding Remediation of the New Jersey City University Redevelopment Area, ECF No. 302, was entered by the United States District Court for the District of New Jersey on January 21, 2010, in Civil No. 05-05955, later consolidated with Civil No. 95-2097. It is available from the Court and at the following website URL: http://tpmlaw.com/lawyer/More-Information-Current-RCRA-Hazardous-Waste-Cases\_cp9945.htm.

INTRODUCTION Honeywell

construction work, emergency work and/or disturbance on Block 6, performed by CRT or any of its employees, agents, servants and/or contractors with respect to the Chromium Remedy, and in connection with such work, relating to the regulatory notification process, restoration of engineering controls in the event of disturbance of the Chromium Remedy and coordination of such work with Honeywell and NJCU. The Project Development Agreement further requires CRT (i) to familiarize itself with the Worker Training Manual, which must be followed by its agents, servants and contractors in connection with work on the Building, portions of which are in the Commercial Area of Concern and the Residential Area of Concern; and; (ii) to complete and execute a subsurface work authorization for digging and excavation permit checklist before any intrusive subsurface work is performed in the Commercial Area of Concern; and (iii) to comply with and to use all reasonable and good faith efforts to cause its Contractors to comply with all of CRT's responsibilities in the Project Development Agreement described above.

NJCU shall provide to Honeywell any subsurface dig authorization form submitted by CRT and all plans provided to NJCU by CRT for all proposed construction work by CRT, or any of its employees and/or contractors for Building 6 involving proposed subsurface work or disturbance of the Chromium Remedy. Honeywell shall review and determine whether to approve all such subsurface dig authorization forms and plans for such work before it is undertaken. NJCU shall seek to enforce all of CRT's contractual obligations under the Ground Lease and Project Development Agreement relating to CRT's compliance with the Consent Decree, Deed Notice and Worker Training Manual with respect to any disturbance of the Chromium Remedy.

Honeywell has prepared this Long Term Monitoring Plan (LTMP) for the following sites which are part of Study Area 5 (SA-5) in Jersey City, Hudson County, New Jersey (also referred to herein as the "Sites"):

Site No.	Site Name
090	Baldwin Steel
184	M.I. Holdings

153 North Morris Canal (portion)

The LTMP satisfies the requirements of the NJCU Consent Decree, paragraphs 96 through 105, and other referenced paragraphs (including paragraphs 73, 74[a], 77, 82, 87 and 91[a]).

INTRODUCTION Honeywell

Honeywell has been conducting environmental investigations and/or remediation activities at sites referred to by the New Jersey Department of Environmental Protection (NJDEP) as the Hudson County Chromium Sites, and has completed the remediation of the soils at Sites 090, 184 and 153 North, with the exception of additional remediation that may be required pursuant to paragraph 77 of the NJCU Consent Decree. This work was conducted in accordance with the Administrative Consent Order (ACO) between Honeywell (formerly Allied Signal, Inc.) and the NJDEP dated June 17, 1993, the New Jersey Technical Requirements for Site Remediation (TRSR) (N.J.A.C. 7:26E), NJDEP's Chromium Policy Directive, and the NJCU Consent Decree. The 1993 ACO was incorporated into a Consent Judgment between the NJDEP et al. and Honeywell et al. dated September 7, 2011.

According to the terms of the NJCU Consent Decree Paragraph 96:

Honeywell shall be responsible for implementing, monitoring, maintaining, repairing, and replacing the Chromium Remedy at (i) the NJCU Commercial AOC until Honeywell's completion of further remedial activities pursuant to Paragraph 77 and its receipt of an Unrestricted Use No Further Action Determination for hexavalent chromium for the NJCU Commercial AOC; and (ii) Site 153 North until Honeywell's completion of further remedial activities pursuant to Paragraph 82 and its receipt of an Unrestricted Use No Further Action Determination for hexavalent chromium for Site 153 North. Honeywell shall satisfy this responsibility through establishment and implementation of a Long Term Monitoring Plan.

The objectives of the LTMP are as follows:

- Monitor and maintain the integrity and effectiveness of the Chromium Remedies; and
- Monitor and document that the restrictions of the institutional controls, including the deed notices for the sites, are being satisfied.

## 1.2 DOCUMENT ORGANIZATION

This document was prepared in accordance with the requirements specified in the NJCU Consent Decree, the NJDEP TRSR and applicable provisions of the United

INTRODUCTION Honeywell

States Environmental Protection Agency (EPA) Comprehensive Five-Year Review Guidance (Office of Solid Waste & Emergency Response [OSWER] Directive 9355.7-03B-P, dated June 2001), and contains the following sections:

**Section 1:** Introduction. This section describes the purpose, scope, and organization of the document.

Section 2: Site Background. This section provides site background information including location, contaminants of concern and remedial action work implemented.

**Section 3:** Monitoring Plan. This section provides details of the monitoring program and contingency plan.

**Section 4:** Reporting. This section describes reporting requirements.

**Section 5:** Honeywell Program Organization. This section describes Honeywell's program organization for the monitoring program.

Section 6: References. This section lists references used in preparing this document.

**Section 7:** List of Acronyms/Abbreviations. This section includes a list of commonly referenced acronyms used in this document.

# 2.0 SITE BACKGROUND

#### 2.1 SITE DESCRIPTION

This section presents background information for NJCU West Campus (including Site 090 and Site 184) and Former Morris Canal (Site 153 North) including remedial measures and engineering controls for chromium. A site location map is included as **Figure 1**. A figure showing the chromium remedial measures and engineering controls is included as **Figure 2**.

# 2.1.1 NJCU West Campus (Sites 090 and 184)

Remedial actions for chromium within the NJCU West Campus (formerly part of Sites 090 and 184) included engineering controls in the Commercial Area of Concern (AOC) and excavation of soils in the Residential AOC (see **Figure 2**). The majority of monitoring and reporting requirements of this LTMP pertain to the Commercial AOC which contains engineering and institutional controls, located in the western portion of NJCU's West Campus abutting the northern portion of Site 153. This LTMP also addresses soil management and monitoring requirements for the Residential AOC which may be required during redevelopment activities. Background information for these sites and the Chromium Remedy follows.

#### 2.1.1.1 Baldwin Steel (Site 090)

The former Baldwin Steel property is located at 500 Route 440, designated as Block 21902, Lots 13 and 14 (formerly Block 1286, Lots 5 and 6D) on the Jersey City tax maps. Site 090 encompasses approximately 6.8 acres, currently owned by NJCU.

The property consists of a rectangular parcel (approximately 1,000 feet long and about 300 feet wide) bordered on the north by M.I. Holdings (Site 184), on the east by property occupied by NJCU, on the south by a retail shopping center (Site 117 Former Ryerson Steel; currently occupied by Home Depot), and on the west by the Former Morris Canal (Site 153 North) and Route 440. Prior to the remedial actions, the majority of the property was covered by concrete and pavement, including the slab (estimated 650 feet long by 250 feet wide or 162,000 square feet) of a former building used for steel fabrication and distribution.

# 2.1.1.2 M.I. Holdings (Site 184)

The former M.I. Holdings property is located southeast of the intersection of Carbon Place and Route 440, designated as Block 21902, Lots 2 and 3 (formerly Block 1286.5, Lots 1 and 2) on the Jersey City tax maps. The property encompasses approximately 7 acres and was formerly occupied by a chemical manufacturing facility. The property is currently owned by NJCU.

#### Remedial Actions - NJCU Commercial AOC

Construction of the remedial actions for chromium were completed at the NJCU site during 2010-2011 in accordance with a Remedial Action Work Plan approved by the NJDEP on July 26, 2007. The Chromium Remedy for the NJCU Commercial AOC included installation of engineering controls consisting of a multi-layered cap with the following components above chromium-contaminated soils (from bottom to ground surface):

- Impervious geo-membrane linear low density polyethylene (LLDPE) liner;
- Geo-composite drainage layer (consisting of geotextile and clay soils);
- Orange demarcation warning layer (the warning layer consists of an orange colored geotextile material with markings in English and Spanish that state "DANGER DO NOT DIG" and "PELIGRO NO EXCAVAR" to prevent penetration of the underlying cap materials); and
- Clean soil cover (minimum 1 foot in paved areas, 2 feet in landscaped areas, and 3 feet in tree planting areas.

The Chromium Remedy in the NJCU Commercial AOC includes the above referenced cap materials (from the ground surface down to underlying chromium soils) including asphalt pavement, clean fill, drainage layer and LLDPE geomembrane liner. The following illustration presents a simplified profile of the cap components.

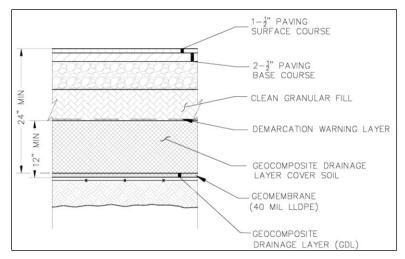


Illustration 1: NJCU Commercial Area Cap Profile

In addition, focused soil excavation was conducted to allow for clean utility corridors (which will be located under streets as shown in Appendix B-1, i.e., future Mallory and Stegman Boulevards) for site redevelopment, allowing for new utilities to be installed above the cap.

The shallow groundwater remedy includes a perimeter hydraulic barrier partially encompassing the NJCU Commercial AOC cap consisting of sealed sheet pile, groundwater monitoring wells, and a groundwater recovery and treatment system. The shallow groundwater extraction system was activated in April 2016. Extracted groundwater is conveyed for ultimate treatment at the Passaic Valley Sewerage Commission facility in Newark, New Jersey. In September 2016, Honeywell proposed, and the parties agreed, that Honeywell would construct approximately 500 additional linear feet of an underground barrier wall to fully encompass the NJCU Commercial AOC cap in order to restrict the flow of the shallow groundwater and facilitate the maintenance of an inward gradient. This LTMP and its appendices will be updated in 2017 after the completion of the additional groundwater remedy to reflect the modifications to the groundwater remedy and its attendant monitoring and maintenance requirements.

The remedial actions were documented in a Remedial Action Report dated March 2012; revised September 2012. The NJDEP issued a Conditional No Further Action Letter (Restricted Use) on May 7, 2012 (included for reference in **Appendix A**).

The chromium remedial measures and cap cross sections are shown on Figure 2 and Figure 3, respectively. Relevant regulatory correspondence is included in Appendix A. As-built drawings of the NJCU Chromium Remedy are provided in Appendix B-1. As-built drawings of the NJCU Chromium Remedy shall be updated and added to this LTMP as a reference as required by Section 2.2 of the Worker Training Manual. As-built figures of the NJCU Commercial AOC site redevelopment that has been conducted as of June 1, 2016, are provided in Appendix B-2. The as-built figures for the NJCU Commercial AOC site redevelopment shall be updated and included, as necessary, as part of future LTMP updates pursuant to paragraph 99(l) of the NJCU Consent Decree. The as-built figures associated with future site redevelopment shall include all improvements and features; including but not limited to: buildings and their related structures, such as the guard house(s) and their foundation(s); utilities, such as electrical conduits to buildings, light posts and pedestrian signal lights; and other infrastructure, such as the bus shelter and its foundation.

# Future Redevelopment - NJCU Commercial AOC

Currently, the majority of the NJCU Commercial AOC consists of a parking area for NJCU. Future site redevelopment features will continue to include paved roads and parking areas, concrete sidewalks, landscaped areas, and underground utilities (i.e., electric, sewer, water). With the exception of existing utilities within the portion of Site 153 abutting NJCU property and the trench drains, sumps, monitoring wells, and piezometers associated with the remedial actions, all utilities in the Commercial AOC shall be installed above the LLDPE geomembrane liner. Therefore, future utility work in the Commercial AOC, other than actions associated with the shallow groundwater extraction system, including necessary repairs to the trench drains and sumps and installation of monitoring wells, is not expected to involve disturbance of the geomembrane liner or potential exposure to chromium soils. This LTMP includes a contingency plan in the event of any planned or unplanned activity that disturbs or penetrates the engineering controls or otherwise compromises the integrity of the Chromium Remedy in the Commercial AOC (see Section 3.3).

#### Remedial Actions - Residential AOC

Remedial actions for chromium in the Residential AOC consisted of excavation of soils to 20 ppm hexavalent chromium to a depth of 20 feet in designated areas next to the Commercial AOC (Building 5 and Building 6 areas), and excavation of soils

greater than 5 ppm to a depth of 4 feet below final redevelopment grade in other designated areas (see **Figure 2**).

#### Future Development - Residential AOC

The NJCU Consent Decree (paragraph 73) requires soils within the top 4 feet of final site redevelopment grade to meet hexavalent chromium concentration of 5 ppm or less. Therefore, during future construction or development activities in the Residential AOC, soils containing less than 5 ppm hexavalent chromium (in the top 4 feet) must be segregated from soils which may contain hexavalent chromium between 5 and 20 ppm below 4 feet (relative to final site redevelopment grade). Refer to Section 3.1.10 for monitoring requirements in the Residential AOC.

# 2.1.2 Former Morris Canal (Site 153 North)

Site 153 consists of a narrow strip of land (24 feet approximate width) located along the eastern side of Route 440 (between Carbon Place and Danforth Avenue) and was the location of a portion of the Former Morris Canal, which operated from the 1860s to the early 1900s. COPR was used to fill portions of the canal during its closure between 1924 and 1935. The property is designated as Block 21902, Lot 1 (formerly Block 1289.5, Lot E) on the City of Jersey City Tax Map and was owned by the Bayonne Municipal Utilities Authority (BMUA) for the purpose of constructing and maintaining a 36-inch sanitary sewer force main. Honeywell purchased the property from the BMUA in August 2007, and the BMUA maintains an easement for the existing sewer line. The BMUA force main is constructed of concrete encased PCCP (pre-stressed concrete cylinder pipe), with depths to the top of the pipeline ranging from just below the surface pavement (next to NJCU and Home Depot) to approximately 4 to 6 feet below grade (south of Home Depot). The force main conveys sewage from the City of Bayonne to the Jersey City MUA for ultimate treatment at the Passaic Valley Sewerage Commission facility in Newark.

Site 153 is divided into three sections designated as Site 153 North, Site 153 South Upper Segment and Site 153 South Lower Segment. Site 153 North comprises the portion of the Morris Canal abutting the NJCU property to the west.

This document addresses the Site 153 North Segment of the Former Morris Canal in accordance with the requirements of the NJCU Consent Decree. Existing engineering controls for Site 153 North include asphalt pavement in the western portion (above and west of the BMUA force main sewer line) and a multi-layered cap

system associated with the Commercial AOC in the eastern portion of Site 153 North (east of the force main). Engineering controls east of the force main include: linear low density polyethylene (LLDPE) liner and geo-composite drainage layer; orange demarcation warning layer (geotextile); two to eighteen inches of clean granular fill; and four inches of pavement surface. The eastern perimeter of Site 153 North also has a sheet pile wall along the property boundary with NJCU. The following illustration presents a simplified profile showing the engineering controls and subsurface features for Site 153 North.

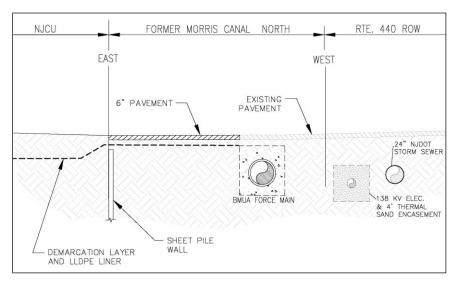


Illustration 2: Site 153 North Cap Profile

Remedial actions at Site 153 North were coordinated with the NJCU Chromium Remedy and documented in the September 2012 Remedial Action Report (RAR). Site 153 South (Lower and Upper segments) has been remediated pursuant to the Consent Decree Regarding Sites 79 and 153 South. A separate LTMP applies to Study Area 5 Sites 079 and 153 South (dated April 2014) in accordance with paragraphs 79 and 80 of that Consent Decree.<sup>2</sup>

<sup>&</sup>lt;sup>2</sup> The LTMP for Sites 79 and 153 South is maintained by Honeywell at 115 Tabor Road, Morris Plains, NJ 07950. The Sites 79 and 153 South LTMP is also available from the following website: http://www.jerseycitychromiumcleanup.com/progress/

# 2.1.3 Existing Administrative and Institutional Controls

Key existing administrative/institutional controls for the protection of the chromium remedial measures in the NJCU Commercial AOC and Site 153 North include:

- The NJCU Consent Decree
- This Long Term Monitoring Plan
- Worker Training Manual Morris Canal Site and NJCU Commercial Area (see Section 2.1.3.1)
- Standard Operating Procedure (SOP) for Coordinating Utility Work in Chromium Soil Areas – Bayonne Force Main (see Section 2.1.3.1)
- Subsurface Work Authorization Form/Digging and Excavation Permit for the NJCU Commercial Area and 153 North (see Section 2.1.3.2)
- Deed Notices for the NJCU Commercial Area and Site 153 Morris Canal (see Section 2.1.3.3)
- Remedial Action Soil Permits (see Section 2.1.3.4)
- Periodic communications via calls or meetings (see Section 2.1.3.5)
- Posting of signage with number to call before digging (see Section 2.1.3.6)
- Notice provided in NJCU construction project documents (see Section 2.1.3.7)

In addition, Honeywell is incorporating into the administrative controls use of the Terradex LandWatch system to obtain notification of any proposed soil disturbances at NJCU or Site 153 North through the New Jersey One Call system (see Section 2.1.3.8).

#### 2.1.3.1 Worker Training Manual and SOP

In accordance with the NJCU Consent Decree, Honeywell has prepared a Worker Training Manual (separate bound document) which addresses requirements for training and protection of workers who potentially may be exposed to chromium-impacted soils or groundwater in conjunction with utility or other subsurface work in the area of the Morris Canal (including Site 153 North and South) and the NJCU Commercial AOC, and provides steps for the coordination of work between Honeywell and the BMUA, NJCU, and any entity conducting subsurface work at the

Sites. The Worker Training Manual is attached as **Appendix K** and incorporated by reference.

The Worker Training Manual is applicable to subsurface work performed on utilities or other subsurface work at the Commercial AOC. In addition to the Worker Training Manual, an accompanying SOP for Coordinating Utility Work in Chromium Soil Areas contains details for coordination of work between the BMUA and Honeywell related to the force main at Site 153. The Worker Training Manual and SOP address identification of work, notification, response and coordination of work, and handling and disposal of chromium soils in conjunction with utility or other subsurface work that may involve disturbance of engineering controls and potential exposure to chromium soils.

As part of the Worker Training Manual implementation, Honeywell will provide initial and periodic awareness training to BMUA, NJCU, and CRT supervisory and maintenance personnel on the Worker Training Manual and to any other entity known by Honeywell intending to perform subsurface work on the sites. The training shall include health and safety requirements, chromium remedial measures, and coordination of work involving the disturbance of engineering controls. The periodic training shall be conducted when appropriate, based on site development or maintenance activities. In addition, for BMUA, NJCU, and CRT, Honeywell shall provide training at least biennially. The BMUA is responsible for providing a copy of the Worker Training Manual to their employees and contractors performing work at the sites. Honeywell is responsible for providing a copy of the Worker Training Manual (a) to any Honeywell contractor performing work at the site; (b) to any entity known to Honeywell to be intending to perform subsurface work at the Commercial AOC; and (c) upon the written request of NJCU or CRT, to any NJCU or CRT, contractor performing work at the Commercial AOC.

# 2.1.3.2 Subsurface Work Authorization Form/Digging and Excavation Permit

Completion of a Subsurface Work Authorization Form/Digging and Excavation Permit ("Dig Permit Form") checklist is required prior to any subsurface work at the Sites. The Dig Permit Form is intended to facilitate coordination with Honeywell prior to conducting utility work or any other subsurface work that may potentially disturb the Chromium Remedy in the area of the Commercial AOC or subsurface soils in the NJCU Residential AOC.

Completion of the NJCU West Campus Dig Permit Form is a prerequisite for any subsurface work at the NJCU West Campus which includes the NJCU Commercial AOC and NJCU Residential AOC. The NJCU West Campus Dig Permit Form is included in **Appendix G**. The NJCU West Campus Dig Permit Form is also included as an attachment to the Worker Training Manual.

Completion of the Site 153 Dig Permit Form is a prerequisite for any subsurface work at Site 153. For work by BMUA, the BMUA and/or its contractors will initiate completion of the form and coordinate work with Honeywell. For work by non-BMUA entities (e.g., other utilities or easement holders), Honeywell will initiate completion of the form following notification of work, and then work with the entity and/or its contractors for coordination of any work involving chromium soils or repair/restoration of engineering controls. Site 153 Dig Permit Forms are included in **Appendix H**. Site 153 Dig Permit Forms are also included as an attachment to the Worker Training Manual. Dig Permit Forms for Site 153 will also be included in the Site 79/153 South Long Term Monitoring Plan when it is updated in 2017.

#### 2.1.3.3 Deed Notices

A Deed Notice for the NJCU Commercial AOC was recorded on May 4, 2012 with the Hudson County Register of Deeds (see **Appendix C**). The Deed Notice is expected to be modified (to add reference to the LTMP and Worker Training Manual) and will be included in **Appendix C** when finalized.

A Deed Notice for the Morris Canal Site was recorded on November 30, 2010 (see **Appendix D**). A modified Deed Notice has been prepared for Morris Canal Site to reflect the completed remedial actions, current block and lot information, and current NJDEP deed notice format. It is expected to be recorded by Honeywell in 2017. When recorded, a copy of the modified Deed Notice for the Morris Canal Site will be included in **Appendix D**.

The Deed Notices specify that the NJCU Consent Decree shall govern if there is any conflict or inconsistency between the terms of the Deed Notices and the terms of the NJCU Consent Decree, or if any action to be taken pursuant to the Deed Notices is in conflict or inconsistent with the NJCU Consent Decree.

The Deed Notices specify conditions for any alteration, improvement, and/or disturbance of the engineering controls, and provide monitoring, maintenance,

notification and reporting requirements. These requirements include notification by the site owner/operator to Honeywell and the NJDEP prior to disturbance of engineering controls, and documentation that applicable worker health and safety laws and regulations are followed during the disturbance and restoration of those controls. The Deed Notices contain figures and cross-sections showing the engineering controls and details regarding notification and reporting requirements. Notification to Plaintiffs is also required prior to any disturbance of the Chromium Remedy as indicated in Section 3 of this LTMP.

#### 2.1.3.4 NJDEP Remedial Action Soil Permits

A Remedial Action Soil Permit for the NJCU Commercial AOC was issued by the NJDEP on May 4, 2012 and contains requirements for monitoring, maintenance and reporting to document the protectiveness of the remedial actions and engineering controls. Honeywell has primary responsibility for permit compliance and NJCU is co-permittee as property owner. The permit includes requirements for monitoring of engineering controls (cap) in accordance with the Deed Notice, schedule for submittal of Biennial Certification Reports to the NJDEP, and requirements pertaining to financial assurance and permit transfer, modification and termination. For Site 153, a Remedial Action Soil Permit will be obtained from the NJDEP following recording of the modified Deed Notice.

#### 2.1.3.5 Periodic Communications

Ongoing routine communications between Honeywell and NJCU, include meetings regarding any upcoming work by NJCU, CRT, or their contractors at the NJCU West Campus which includes the Commercial AOC and Residential AOC. The schedule for routine communications between Honeywell and NJCU is indicated below:

- Pre-construction phase monthly
- During construction weekly
- Post-construction quarterly

As of the date of this LTMP, NJCU is in the construction phase and CRT is in the pre-construction phase. The LTMP monitoring and contingency plan is provided in Section 3. LTMP reporting requirements are indicated in Section 4.

#### 2.1.3.6 Signage

Signage has been installed in the Commercial Area with a phone number to call prior to digging so that Honeywell is notified prior to any subsurface work. Example warning/notice signage and a map showing the locations of the signs as of September 2016 are included in **Appendix I**. Signs will be maintained in the locations shown in the map included in **Appendix I** through the construction of Building 6. Once the construction of Building 6 is complete, the parties will review the locations of the warning/notice signs in the vicinity of Building 6 to determine the number and location(s) of sign(s) in that area following construction. An updated map with the locations of the warning/notice signs will be included in **Appendix I** in a future annual update to this LTMP.

# 2.1.3.7 Leases and Construction Project Contract Documents

This section addresses NJCU's contracting obligations for the NJCU Commercial AOC. All leases that must comply with and contain the notice required by paragraph 6A.i of the NJCU Commercial AOC Deed Notice, which is Appendix C to this LTMP, will include in such leases the notices set forth below in sub-paragraphs (a) and (b) of this section.

All contract documents entered into for any portion of the Commercial AOC that allows for the repair, replacement, or maintenance of any portion of the Chromium Remedy in the Commercial AOC and all contract documents that allow for subsurface work that disturbs the Chromium Remedy in the Commercial AOC will include in such documents the notices set forth in sub-paragraphs (a) and (b) of this section.

- (a) In bold noticeable format, a notice of the Chromium Remedy and the requirement that all work in and/or operation of facilities within the Commercial AOC must comply with NJCU's obligations under the NJCU Consent Decree, Deed Notice, Long Term Monitoring Plan and Worker Training Manual.
- (b) Such contract documents shall also include a copy of the NJCU Consent Decree, Deed Notice, Long Term Monitoring Plan and Worker Training Manual and the requirement that all subsurface work and work that impacts the Chromium Remedy must comply with those documents.

Any pre-contract bidding documents related to subsurface work or activities that impact the Chromium Remedy in the Commercial AOC must include a notice of the Chromium Remedy and the statement that the winning contract bidder must comply with NJCU's obligations under the NJCU Consent Decree, Deed Notice, Long Term Monitoring Plan and Worker Training in connection with its performance of any awarded contract.

All commercial tenants in the NJCU Commercial AOC and all easement holders on Site 153 North shall be provided with written notice of the chromium contamination in the NJCU Commercial AOC and the remedial actions that have been undertaken or are planned. NJCU shall provide Honeywell with a list of tenants in any development on the NJCU Commercial AOC, and Honeywell shall provide annual written notice to all tenants in any development on the NJCU Commercial AOC of any long-term monitoring or maintenance activities undertaken with respect to the Chromium Remedy.

# 2.1.3.8 Terradex LandWatch System

Terradex, Inc., a private company, works in conjunction with the New Jersey One Call system to obtain notification of soil disturbances at subject sites. Terradex has installed a transmitter at the Sites, which qualifies as an "underground utility" under the New Jersey Underground Utility Protection Act, which in turn triggers the requirements of the One Call process. Under this process, any person seeking to disturb soil at a site is required to notify One Call, which in turn notifies operators of registered utilities prior to the soil disturbance activity. Installation of the Terradex LandWatch system allows Honeywell and its contractors to be notified through One Call of soil disturbing activities at NJCU and Site 153 North, similar to the way in which a utility would be notified.

The Terradex LandWatch system shall be used pursuant to this Long Term Monitoring Plan. However, Honeywell's use of this system as an institutional control at the Commercial AOC is necessarily dependent on the ongoing operations of Terradex LandWatch, as well as on Terradex's ability to continue to work in conjunction with the New Jersey One Call system. Use of this system also assumes there are no changes in New Jersey law or regulation that would preclude Honeywell's use of the system in this manner. Accordingly, Honeywell will review the viability of continued use of the Terradex LandWatch system during the annual reviews of the LTMP. Provided that Terradex continues to offer Terradex

LandWatch service at a price that is cost-effective, that One Call continues to allow Terradex to operate in this manner, and that no changes to New Jersey law or regulation bar Honeywell from using the Terradex LandWatch system in cooperation with the One Call system, Honeywell will continue to use the Terradex LandWatch system as a component of the institutional controls at the sites to provide for the protectiveness of the remedy. If Honeywell intends to terminate the Terradex system because it becomes unavailable, ineffective or not cost-effective, then Honeywell shall report, at least 90 days in advance of its intended action, to the non-Honeywell Parties Honeywell's decision to terminate Terradex, Honeywell's reasons for doing so, and will discuss with Plaintiffs alternative institutional controls to be considered. The 90 day period shall not apply if the Terradex LandWatch system becomes unavailable sooner than 90 days.

# 3.0 MONITORING PLAN

Pursuant to Paragraph 96 of the NJCU Consent Decree, Honeywell shall be responsible for monitoring, maintaining, repairing and replacing the Chromium Remedy. Honeywell will conduct onsite monitoring during any investigation, development, construction, or other activities in the Commercial AOC that involve disturbance of the Chromium Remedy or any subsurface work.

This section provides the details of the LTMP and Contingency Plan addressing the integrity of the chromium remedies for NJCU and Site 153 North. **Table 1** provides a timetable containing the LTMP inspection/monitoring and reporting requirements. The primary purpose of the monitoring plan is to monitor and verify the effectiveness of the Chromium Remedy in protecting human health and the environment. Monitoring requirements specified in the NJCU Consent Decree (Paragraph 99) include:

- Onsite monitoring during any development construction or other subsurface activities in the Commercial AOC to ensure that, at the conclusion of construction activities, the cap and other engineering controls are restored as set forth in the Final 100% Remedial Design;
- Quarterly inspections of the NJCU Commercial AOC and Site 153 North to
  ensure that neither is being put to any prohibited use or any use that would
  jeopardize the integrity or effectiveness of the Chromium Remedy;
- Quarterly visual inspection monitoring of the grade and slope in the Commercial AOC to identify whether erosion has occurred or is occurring in a manner that jeopardizes the protectiveness of the Commercial AOC cap;
- Quarterly visual inspection monitoring to determine the occurrence of potential settlement or subsidence in the Commercial AOC such that the integrity of the Chromium Remedy may be impaired;
- Quarterly visual inspection monitoring to determine any disturbance to the Commercial AOC Chromium Remedy other than a planned disturbance in connection with the NJCU commercial development, or BMUA sewer repair or replacement in the Commercial AOC;

 Quarterly visual inspection monitoring to ensure that burrowing animals are not materially impairing the integrity of the Chromium Remedy in the Commercial AOC;

MONITORING PLAN

- Quarterly visual inspection monitoring of vegetative cover, including landscaping, if any, to ensure that vegetative cover will not materially impair the integrity of the Chromium Remedy;
- Quarterly groundwater elevation monitoring to ensure that groundwater levels are maintained in accordance with the requirement to maintain an inward gradient for shallow groundwater in the Commercial AOC cap, and in accordance with the NJCU Consent Decree, the 100% Design Report (dated June 2010), and as will be further described in the NJCU Shallow Groundwater Document when it is completed (to be attached as Appendix L);
- Periodic groundwater quality sampling in accordance with the NJCU
  Consent Decree, the 100% Design Report (dated June 2010), and as will be
  further described in the NJCU Shallow Groundwater Document when it is
  completed (to be attached as **Appendix L**);
- Annual inspection of Site 153 North to ensure that all pavement is in good condition and does not have potholes or cracks that penetrate the pavement;
- Annual inspection, and repair and/or replacement as necessary, of all warning signs on the Commercial AOC;
- Onsite monitoring during any development, construction, or other activities in the Residential AOC that involve disturbance of the below 4 feet soils; and
- Annual review of the LTMP, including updates as necessary based on changes to field conditions or regulatory requirements, or changes to the Worker Training Manual.

Details of the Contingency Plan are provided in Section 3.3, which describes the corrective actions and remedy procedure to be implemented if the inspection program identifies evidence of degradation or disturbance of the Chromium Remedy, and requirements in the event of any planned or unplanned disturbance of the chromium remedial measures.

#### 3.1 COMMERCIAL ACC QUARTERLY INSPECTIONS AND MONITORING

#### 3.1.1 Timing of Inspections

The quarterly inspections and monitoring began in March 2012. Subsequent inspections have been performed in March, June, September and December of each year since then, and will continue to be performed on that schedule in the future as set forth in paragraph 99(a) through 99(i) of the NJCU Consent Decree (see **Table 1**). The Contingency Plan, provided in Section 3.3, will be implemented if inspection indicates evidence of erosion, deterioration of the integrity of the Chromium Remedy or recent construction activities impacting the Chromium Remedy. Details regarding the inspection program are provided in the following sections.

# 3.1.2 Chromium Remedy Visual Inspections

Quarterly visual inspections of the Chromium Remedy installed on the Commercial AOC (including the eastern strip of Site 153 North which is part of the Commercial AOC) will be conducted to verify that there is no prohibited use or any use that would jeopardize the integrity of the Chromium Remedy. Evidence of deterioration (e.g., cracking of asphalt, spalling, potholes, vegetative coverage & erosion) or other evidence of disturbance (e.g., digging, drilling, excavation) will be recorded and evaluated. Field observations will include information on the extent of deterioration including dimensions and depth of cracks, potholes, or other disturbance of the Chromium Remedy, including whether or not such deterioration or disturbance fully penetrates the surface cover (e.g., pavement) down to the underlying ground surface. Any prohibited use or unplanned use observed will be documented and all parties to the NJCU Consent Decree and any other appropriate parties, including the party engaged in the prohibited or unplanned use, will be notified by Honeywell. Field observations regarding evidence of deterioration of disturbance of the Chromium Remedy will be addressed as indicated in the Contingency Plan (see Section 3.3).

The observations will be recorded on an inspection form and photo documentation provided. The NJDEP August 2005 Field Sampling Procedures Manual provides guidance for recordkeeping and photo documentation. An example quarterly/annual inspection form is included in **Appendix E**.

If field observations indicate that deterioration or a disturbance fully penetrates the surface cover and underlying cap components in the Commercial AOC (i.e.,

minimum 12 inches clean soil layer beneath pavement, orange demarcation layer, drainage layer and geomembrane liner), then soil sampling and analysis for hexavalent chromium may be performed by Honeywell to evaluate whether there has been any migration of contaminated soils and determine requirements for corrective action.

#### 3.1.3 Surface Grade Visual Inspections

Quarterly visual inspections of the grade and slope in the Commercial AOC will be conducted to identify erosion issues that may have occurred or signs of potential erosion that would jeopardize the protectiveness of the Commercial AOC Chromium Remedy. Field observations regarding evidence of erosion shall be addressed as indicated in the Contingency Plan so as to maintain the cap integrity.

# 3.1.4 Differential Settlement Visual Inspections

Quarterly visual inspections of settlement in the Commercial AOC will be conducted. Potential settlement would be indicated by disturbance or subsidence of surface features (e.g., pavement). If such settlement has occurred, it will be evaluated and if necessary, rectified as required by the Contingency Plan. Corrective actions will restore the area to the original Final 100% Remedial Design specifications or to a level of protection at least equivalent to the original Chromium Remedy.

#### 3.1.5 Disturbance Visual Inspections

Quarterly visual inspections of the Commercial AOC will be conducted to determine evidence of a disturbance, other than planned disturbance in connection with commercial development or BMUA sewer repair or replacement. Evidence of disturbance includes, but is not limited to, surface visual appearance of distinctive warning layer materials or any other cap materials. In the event of disturbance, further evaluation or investigative measures will be undertaken to evaluate whether the integrity of the cap has been compromised or the contingency system for water level maintenance has been disturbed. Based on the results of the evaluation, appropriate action will be taken in accordance with paragraph 99(d) of the NJCU Consent Decree to repair or replace the cap or the contingency system for water levels maintenance, as applicable, so as to conform to the original Final 100% Remedial Design specifications or to a level of protection at least equivalent to the

#### MONITORING PLAN

original Chromium Remedy. Corrective action requirements for asphalt pavement, groundwater levels, and vegetative cover are indicated in the Contingency Plan.

# 3.1.6 Burrowing Animals Visual Inspection

Quarterly visual inspections of the Commercial AOC will be conducted to determine any material disturbance caused by burrowing animals affecting the integrity of Chromium Remedy. If Honeywell finds evidence of burrowing animals, the burrowing animals will be, to the extent practical, humanely removed and the Chromium Remedy repaired or replaced to the original Final 100% Remedial Design specifications. Corrective action requirements are indicated in the Contingency Plan (Section 3.3.4).

# 3.1.7 Vegetative Cover Visual Inspection

Quarterly visual inspections of vegetative cover in the Commercial AOC will be conducted to determine any material disturbance that could affect the integrity of the Chromium Remedy. Field observations will include information on the extent of degradation or disturbance including dimensions and depth of erosion or missing vegetation, or evidence of damage to surface cover materials (e.g., pavement) from tree roots. In the event of material disturbance to the Chromium Remedy, appropriate restoration procedures will be followed to repair or replace the Chromium Remedy to the original Final 100% Remedial Design specifications. Corrective action requirements for vegetative cover are indicated in the Contingency Plan (Section 3.3.4).

#### 3.1.8 Warning Sign Inspections

All warning/notice signs located in the NJCU Commercial AOC shall be inspected annually. When necessary, warning/notice signs must be repaired and/or replaced. An example warning/notice sign and a map showing the locations of the signs as of September 2016 are provided in **Appendix I**.

# 3.1.9 Groundwater Monitoring and Sampling

Groundwater monitoring will be performed in accordance with the NJCU Consent Decree and the 100% Design Report (dated June 2010), and as will be further described in the NJCU Shallow Groundwater Document when it is completed (to be attached as **Appendix L**).

The NJCU Commercial AOC groundwater recovery and treatment system was activated on or about April 20, 2016. In September 2016, Honeywell proposed, and the parties agreed, that Honeywell would construct approximately 500 additional linear feet of an underground barrier wall to fully encompass the NJCU Commercial AOC cap in order to restrict the flow of the shallow groundwater and facilitate the maintenance of an inward gradient. The parties are monitoring the groundwater remedy, and, if it is determined that the shallow groundwater remedy is not creating an inward gradient as required by paragraphs 86 and 99(g) of the NJCU Consent Decree, the parties will determine the necessary corrective actions. Further information concerning the operation, maintenance, and monitoring of the shallow groundwater remedy will be included in the 2017 update to this LTMP and its appendices after the completion of the additional underground barrier wall.

# 3.1.10 Residential AOC Monitoring

The Residential AOC was remediated for hexavalent chromium to allow for unrestricted use. However, the NJCU Consent Decree paragraph 73 requires soils within the top 4 feet of final site redevelopment grade to meet hexavalent chromium concentration of 5 ppm or less. Therefore, during future construction or development activities, soils containing less than 5 ppm hexavalent chromium (in the top 4 feet) must be segregated from soils which may contain hexavalent chromium between 5 and 20 ppm below 4 feet (relative to final site redevelopment grade).

Onsite monitoring will be conducted during any future development, construction, or other activities in the Residential AOC that involve potential disturbance of the Below 4 Feet Soils (with respect to final site redevelopment grade) to document that such activities are being undertaken in a manner consistent with the requirements of paragraph 73 of the NJCU Consent Decree pertaining to the management of soils.

• NJCU and Honeywell shall use reasonable efforts to maintain the soils and clean fill so that Below 4 Feet Soils are segregated and managed in such a way as to prevent such soils from being commingled with top 4 feet soils, unless the top 4 feet soils will be treated as if they are Below 4 Feet Soils for the purpose of handling, return and/or disposal.

MONITORING PLAN Honeywell

 NJCU and Honeywell are responsible for handling and offsite disposal of any Below 4 Feet Soils that cannot be returned to a depth greater than 4 feet below final redevelopment grade.

NJCU shall notify Honeywell and Plaintiffs prior to work involving disturbance of Below 4 Feet Soils relative to final redevelopment grade to coordinate monitoring of work and soil handling and disposal (if required). Monitoring will be coordinated between Honeywell and NJCU based on the development or construction work being performed. The Dig Permit Form includes requirements to facilitate monitoring and coordination of work with Honeywell.

Honeywell and NJCU shall use all reasonable efforts to work with any entity conducting work in the Residential AOC to meet the requirements of this Section concerning the disturbance of Below 4 Feet Soils.

Within 60 days of completion of work, Honeywell will provide to plaintiffs a report, including a certificate by a New Jersey Professional Engineer, documenting whether soils were managed consistent with the requirements of the Final 100% Remedial Design and the NJCU Consent Decree.

Excavation or dewatering in the Residential AOC may also affect groundwater levels in the Commercial AOC and thus affect the establishment or maintenance of an inward gradient. NJCU shall notify Honeywell and Plaintiffs of any known activities in the Residential AOC, including any activities conducted by CRT, any entity conducting subsurface work, easement holders and operators of any portion of the Residential AOC, and their respective contractors or consultants, involving excavation or water extraction more than 4 feet below grade, including the new or modified operation of building sump pumps.

# 3.2 SITE 153 NORTH ANNUAL INSPECTIONS

# 3.2.1 Timing of Inspections

The annual inspections and measurements will take place in April or May of each year as set forth in paragraph 99(j) of the NJCU Consent Decree (refer to **Table 1**).

# 3.2.2 Chromium Remedy Inspections

An inspection to assess the protectiveness and integrity of the Chromium Remedy asphalt pavement and concrete surfaces in Site 153 North will be conducted annually. Potholes or cracks shall be repaired in accordance with the Contingency Plan (Section 3.3.1).

Evidence of deterioration (e.g., p cracking of asphalt, spalling, and potholes, and vegetative coverage & erosion) or other evidence of disturbance such as excavation will be recorded and evaluated. Field observations will include information on the extent of deterioration including dimensions and depth of cracks, potholes, or other disturbance of the capped area including whether or not such deterioration or disturbance fully penetrates the pavement down to the underlying ground surface. Any prohibited use or unplanned use will be documented and Honeywell will notify all appropriate parties in accordance with paragraph 104(c) of NJCU Consent Decree, including Plaintiffs, NJCU, CRT, BMUA, and any party creating such disturbance. The observations will be recorded on an inspection form and photo documentation provided. The NJDEP August 2005 Field Sampling Procedures Manual provides guidance for recordkeeping and photo documentation. An example quarterly/annual inspection form is included in **Appendix E**.

# 3.2.3 Warning Sign Inspections

No sewer and/or other utility access points (e.g., manhole covers) are located within Site 153 North. Inspections of warning signs at sewer and/or utility access points within Site 153 South are addressed as part of the LTMP for Sites 79 and 153 South dated April 2014.

#### 3.3 CONTINGENCY PLAN

In conformance with paragraph 101 of the NJCU Consent Decree, the Contingency Plan addresses requirements to provide for the continued integrity of the Chromium Remedy for Site 153 North and the NJCU Commercial AOC in the event of:

 a) any planned penetration or disturbance of the capped areas, underground barrier wall or other planned activity that could compromise the integrity of the Chromium Remedy

b) any unplanned event or accident that causes a disturbance or penetration of the capped areas or underground barrier wall, or otherwise compromises the integrity of the Chromium Remedy

This Contingency Plan also addresses maintenance and repair of asphalt cap areas due to field observations of degradation during cap inspections.

Corrective actions will be implemented to conform to the original Final 100% Remedial Design specifications or to a level of protection at least equivalent to the original Chromium Remedy.

The Contingency Plan requires an annual plan update to notify NJDEP and Non-Honeywell Parties, as specified in the NJCU Consent Decree, of (a) any event penetrating or compromising the integrity of the Commercial AOC and 153 North Chromium Remedy; (b) steps taken to identify the extent of the problem; and (c) standards for remedying the problem. Refer to Section 4.4 Contingency Plan Update/Notice to Stakeholders for details regarding notification of any event penetrating the cap or otherwise compromising the integrity of the Chromium Remedy. Annual plan updates, notification and reporting requirements are discussed in Section 4.0.

#### 3.3.1 Asphalt Degradation and Maintenance

MONITORING PLAN

Potholes or cracks that do not fully penetrate the pavement will be repaired by Honeywell as part of regular maintenance at least annually, in coordination with Honeywell, NJCU, CRT Holdings, LLC, and/or BMUA as appropriate, to avoid further deterioration of the pavement, and in a manner which avoids interference with regular business operations. In most cases such repairs will be made with a sealant or pre-mixed, cold-placed asphalt, using appropriate hand tools, following manufacturers' specifications for placement and curing. An alternate method meeting standard engineering practices may be implemented by the repair contractor, subject to approval by Honeywell, NJCU and BMUA, as appropriate.

Potholes or cracks that fully penetrate the pavement must be repaired by Honeywell immediately (as soon as practicable, in coordination with Honeywell, NJCU, CRT, and/or BMUA) and in a manner which avoids interference with regular business operations. Such repairs may be carried out using sealant or pre-mixed, cold-placed asphalt, using appropriate hand tools, or, at the discretion of the repairing engineer,

using other appropriate materials and application methods, following manufacturers' specifications for placement and curing of pavement. In accordance with the NJCU Consent Decree paragraph 99(j), if 10% or greater of a localized area or 25% or greater of the entire paved area has been impacted by potholes or cracks that penetrate the pavement, Honeywell will repave such portions as necessary to maintain the pavement in good condition, using material and methods that will be specified on a case-by-case basis by the repairing engineer.

Honeywell will communicate and coordinate with NJCU, CRT, and/or BMUA regarding pavement repair or repairing work, as appropriate, and allow for representative(s) of NJCU, CRT, and/or BMUA to be present during the work if needed.

# 3.3.2 Commercial AOC Chromium Remedy Disturbance

# 3.3.2.1 Worker Training Manual

The Worker Training Manual, which is attached as **Appendix K** (in a separate bound document), was developed to provide health and safety information to individuals working in the Commercial AOC. The Worker Training Manual is applicable to any subsurface work performed within the Commercial AOC or Site 153.

#### 3.3.2.2 Notification

This section describes the requirements for notice of disturbances to the Chromium Remedy, as prescribed in Paragraph 104(b) and (c) of the NJCU Consent Decree.

In accordance with Deed Notice requirements, the site owner/operator is required to provide notification to the NJDEP and Honeywell prior to any alteration, improvements, or disturbance of engineering controls, and take steps so that all applicable worker health and safety laws and regulations are followed during the work. NJDEP written approval is required prior to disturbance of engineering controls, except for certain situations, such as emergencies or in cases where the engineering controls are restored within 60 days of the initiation of disturbance. In the event of an emergency that necessitates disturbance to engineering controls, immediate notification to the NJDEP and then Honeywell is required by the person causing such disturbance (see Section 3.3.2.7 on unplanned or emergency cap disturbances for details). Refer to the Deed Notices for specific details on notification and reporting requirements in the event of alterations, improvements or

MONITORING PLAN Honeywell

disturbance of engineering controls.

In the event of any inadvertent disturbance to the engineering controls or underlying soils, workers are advised to stop work, cover and secure the area using appropriate measures (e.g., plastic sheeting, traffic cones or barrier), and notify appropriate site management personnel (BMUA, NJCU, CRT, or other applicable party). Further work would then be coordinated with Honeywell with respect to the management of chromium-contaminated materials and repair/restoration of engineering controls as set forth in the Worker Training Manual.

For any planned disturbances of the Chromium Remedy in the NJCU Commercial AOC, the process for communication and coordination between Honeywell, NJCU and Plaintiffs follows:

- a) NJCU will notify Honeywell at least seven business days prior to any planned disturbance of the Chromium Remedy and initiate completion of the Dig Permit Form.
- b) Honeywell will provide Plaintiffs at least five business days' notice before any planned disturbance of the Chromium Remedy. (In the event that work does not begin on the scheduled date, Plaintiffs will be notified but will not be guaranteed five business days' notice of the new date.)
- c) NJCU and Honeywell will provide a schedule of activities that may disturb the engineering controls to Plaintiffs on a quarterly basis (including sixmonth forward look-ahead and status table on dig permit authorizations). Plaintiffs will have the opportunity to seek additional information about the report from Honeywell and NJCU.
- d) Plaintiffs may have their technical consultants observe the work performed at the NJCU Commercial AOC.

For any planned disturbances of the Chromium Remedy within Site 153 North by the BMUA, Honeywell or their contractors, the process for communication and coordination between Honeywell, BMUA, and Plaintiffs follows:

a) BMUA will notify Honeywell prior to any planned disturbance of the Chromium Remedy and initiate completion of the Dig Permit Form.

MONITORING PLAN Honeywell

b) BMUA or Honeywell will provide Plaintiffs at least five business days' notice before any planned disturbance of the Chromium Remedy. (In the event that work does not begin on the scheduled date, Plaintiffs will be notified but will not be guaranteed five days' notice of the new date).

- c) BMUA and Honeywell will provide a schedule of activities that may disturb the Chromium Remedy to Plaintiffs on a quarterly basis (including six-month forward look-ahead and status table on dig permit authorizations). Plaintiffs will have the opportunity to seek additional information about the report from Honeywell and BMUA.
- d) Plaintiffs may have their technical consultants observe the work performed at Site 153 North.

Refer to the Worker Training Manual and SOP (Section 3.0) for details regarding notification and coordination of work between the BMUA and Honeywell at Site 153.

For any planned disturbance of the Chromium Remedy in the NJCU Commercial AOC and/or Site 153 North by entities other than NJCU, CRT, or BMUA, the process for notification among the entities and Plaintiffs is as follows (see the Worker Training Manual Section 3.4 for additional detail on notification and coordination for work performed by third parties):

- a) The entity notifies Honeywell regarding the work project (e.g., utility repair), or Honeywell is notified of work through the Terradex LandWatch system.
- b) For notification of work through the Terradex LandWatch system, Honeywell will initiate telephone contact with the entity and follow-up with electronic email notification within 24 hours in accordance with the requirements of the Worker Training Manual. Honeywell will copy Plaintiffs on the electronic mail communication to utilities and/or contractors for any proposed actions that Honeywell has determined may impact the Chromium Remedy.
- c) If, after evaluating the proposed work, Honeywell concludes that it will impact the Chromium Remedy, Honeywell will initiate completion of the Dig Permit form.
- d) Honeywell will provide Plaintiffs at least five business days' notice before any planned disturbance of the Chromium Remedy. (In the event that work does

- not begin on the scheduled date, Plaintiffs will be notified but will not be guaranteed five days' notice of the new date).
- e) Plaintiffs will have an opportunity to have their technical representatives present to observe the work.

#### 3.3.2.3 Coordination of Work

Prior to performing subsurface work in the Commercial AOC, any entity conducting such work, including but not limited to the BMUA, NJCU, easement holders and operators of any portion of the Commercial AOC, and their respective contractors or consultants, are required to notify Honeywell to enable coordination of work, onsite observation of work by Honeywell, establish requirements for worker protection, handling and disposal of chromium-impacted media (if applicable), and repair and restoration of the engineering controls by Honeywell. Refer to the Worker Training Manual for details regarding notification, response and coordination of work, and handling and disposal of chromium soils in conjunction with utility or other subsurface work that may involve disturbance of engineering controls and potential exposure to chromium soils.

As part of the Worker Training Manual, Honeywell has established a telephone notification and response system (referred to as the Chromium Response Hotline: 855-727-2658) for use by any entity conducting subsurface work, including but not limited to the BMUA, NJCU, CRT, and other parties, easement holders and operators of any portion of the Commercial AOC, and their respective contractors or consultants, to notify Honeywell of any work activities planned or required on an emergency basis that may disturb engineering controls or affect the force main or other utilities within the Morris Canal or the NJCU Commercial AOC. This number is also included in Deed Notice documents (for providing notification to Honeywell prior to disturbance of engineering controls) and on signage to be posted at the NJCU Commercial AOC. Coordination of work between Honeywell and the BMUA is addressed in the Worker Training Manual and accompanying SOP document for work in the area of the force main at Site 153. Coordination of work between Honeywell and NJCU also includes use of the Dig Permit Form included for reference in **Appendix G**. As indicated on the Dig Permit Form, mechanical digging is restricted within the Commercial AOC; excavation greater than 12 inches below existing grade (or within 12 inches of cap materials, i.e., warning layer) must be performed using hand/soft dig techniques or other method approved by Honeywell which is similarly protective of the Chromium Remedy.

Similarly, mechanical digging is restricted in the area of the warning layer or force main piping within Site 153; excavation within 12 inches of the force main piping or within 12 inches of the warning layer (which is present beneath the pavement east of the force main) must be performed using hand/soft dig methods or other methods approved by BMUA and Honeywell. The Dig Permit Forms for Site 153 include additional details regarding digging in the area of the warning layer or force main piping.

For any planned subsurface work or work that disturbs the Chromium Remedy in the Commercial AOC, all contract documents and contractor bid/design documents are required to include, in bold noticeable format, a notice of the Chromium Remedy and the requirement that all work in the Commercial AOC must comply with the requirements of the NJCU Consent Decree, Deed Notice, Long Term Monitoring Plan and Worker Training Manual. NJCU contract documents which allow for construction projects involving subsurface work or work that disturbs the Chromium Remedy will include descriptive information regarding the Chromium Remedy, as well as a copy of the NJCU Consent Decree, Deed Notice, Long Term Monitoring Plan and Worker Training Manual. NJCU also will include in pre-contract bidding documents involving subsurface work or work that disturbs the Chromium Remedy, in bold format, a notice of the Chromium Remedy and that the winning contract bidder must comply with the portions of the NJCU Consent Decree, Deed Notice, Long Term Monitoring Plan and Worker Training Manual applicable to NJCU and its contractors in connection with the performance of any such subsurface work or work that disturbs the Chromium Remedy in the Commercial AOC.

Subsurface work at the Residential AOC and the Commercial AOC may only be conducted in a manner that will not interfere with or impede the shallow groundwater remedy set forth in paragraph 86 of the NJCU Consent Decree. Subsurface work at the Residential AOC and the Commercial AOC may also need to comply with the Shallow Groundwater Document (to be included in **Appendix L** when finalized).

Reference specifications and manufacturer's information for the cap/liner in the Commercial AOC are included for reference in **Appendix J**.

#### 3.3.2.4 NJCU Future Building 7 Development

If, pursuant to Paragraph 76 of the Consent decree, NJCU determines to undertake development of Building 7, NJCU shall inform Plaintiffs of its intent to construct Building 7 in a six-month look-ahead document, as soon as feasible after such determination is made.

Honeywell and NJCU will cooperate in coordinating the construction schedule. The coordination will address any necessary and/or required disturbance, repair, and replacement of the Chromium Remedy. In accordance with the NJCU Consent Decree paragraph 76, Honeywell will seek and obtain NJDEP or Licensed Site Remediation Professional approval, if required by law, of any further Chromium Remedy activities required in relation to the construction of Building 7 prior to the construction work start.

Honeywell and NJCU recognize that construction of Building 7, consistent with NJCU Consent Decree paragraph 76, may require relocation of clean fill, excavation and disposal of capped soils, removal and reinstallation of the cap materials at an elevation to accommodate the building foundation design, and other work that may impact components of the Chromium Remedy. In that circumstance, Honeywell will be responsible for the removal and disposal of all chromium-contaminated soils and will reinstall all components of the Chromium Remedy to integrate the cap with the Building 7. Prior to any such work, Honeywell shall present a work plan for the additional Chromium Remedy in a document that will be Subject to Review and Comment by the Non-Honeywell Parties with an Interest, and approval by NJDEP. As set forth in paragraph 54 of the NJCU Consent Decree, in the event that the Parties are not able to reach agreement, any Party may seek resolution of the dispute by motion to the United States District Court for the District of New Jersey.

Before lowering the cap below an elevation of +7 feet MSL or installing piles within the Commercial AOC, Honeywell shall conduct an analysis of the effect on the shallow groundwater remedy in order to ensure that lowering the elevation or installing piles will not affect compliance with the requirement of the NJCU Consent Decree to maintain an inward gradient within the Commercial AOC or impede the operation of the groundwater remedy.

#### 3.3.2.5 NJCU Building 6 Development

#### **Pre-Construction Phase**

Pursuant to the Opinion dated April 7, 2016 of The Honorable Jose L. Linares in Case 2:95-cv-02097-JLL, Document 1408 filed April 7, 2016, in the United States District Court for the District of New Jersey "NJCU and Honeywell must submit the detailed construction plans to Plaintiffs for review as soon as they are completed, and the parties are encouraged to meet and confer regarding any disputes over those plans prior to returning to this Court to raise potential issues with such plans." (Slip Op., p. 17).

#### Reporting During Construction of Building 6

NJCU and Honeywell shall cooperate to coordinate the construction schedule and construction of Building 6 with CRT in connection with any necessary and/or required disturbance, repair and/or replacement of the Chromium Remedy as defined in Article III of the NJCU Consent Decree, and shall provide monthly reports to plaintiffs as to the status of work relating to such disturbance, repair or replacement during the period of such work.

Honeywell shall communicate with CRT in order to coordinate the construction of Building 6 with any necessary and/or required disturbance, repair, and replacement of the Chromium Remedy as defined in Article III of the NJCU Consent Decree. NJCU shall use all reasonable efforts to cause CRT to cooperate with Honeywell in coordinating any necessary or required disturbance, repair or replacement of the Chromium Remedy with the construction schedule and construction of Building 6.

# The Further Chromium Remedy - Repair and Restoration in the Vicinity of Building 6

In connection with the construction of Building 6, to carry out its obligations under paragraph 96 of the NJCU Consent Decree to "monitor[], maintain[], repair[], and replac[e] the Chromium Remedy," Honeywell shall undertake the following activities as necessary: (a) relocation of Clean Fill and removal of the geomembrane liner and other components of the cap within some or all of the Building 6 footprint area; (b) excavation and disposal of capped soils from the Building 6 footprint area to allow for reinstallation of the geomembrane layer and other cap components at the appropriate elevation for the construction of Building 6; (c) reinstallation of the geomembrane layer and other cap with the construction of Building 6; (d) any activities necessary to repair or restore the

MONITORING PLAN Honeywell

shallow groundwater remedy set forth in paragraph 86 of the NJCU Consent Decree to maintain an inward gradient of groundwater within the Commercial AOC; and (e) such further work as may be necessary and/or required by NJDEP to implement the above work and so that construction of Building 6 may proceed. The activities in the prior sentence shall be known as "the Building 6 Further Chromium Remedy." Honeywell shall seek and obtain NJDEP approval or Licensed Site Remediation Professional approval, if required by law, for the activities set forth in this paragraph. Honeywell agrees to perform such activities in connection with the construction of Building 6 in a timely manner so as not to unreasonably affect the construction, timing, and schedule of NJCU for the construction of Building 6.

Before lowering the elevation of the cap or installing foundation piles within the Commercial AOC, Honeywell shall conduct an analysis of the effect on the shallow groundwater remedy in order to ensure that lowering the elevation or installing piles will not affect compliance with the requirement of the NJCU Consent Decree to maintain an inward gradient within the Commercial AOC or impede the operation of the groundwater remedy.

Prior to commencement of any activities to disturb the Chromium Remedy, Honeywell shall present the work plan for the Building 6 Further Chromium Remedy in a document to NJCU, NJDEP, plaintiffs, and any other entity which has an ownership or other real property interest in the property on which Building 6 will be constructed. As of the date of this LTMP, such other entities are the following: CRT Holdings, LLC.

The parties shall meet and confer regarding Honeywell's work plan setting forth the Building 6 Further Chromium Remedy, which shall be submitted to NJDEP. The parties other than Honeywell, and NJDEP, shall have the right to submit comments on the work plan for the Building 6 Further Chromium Remedy to Honeywell and/or NJDEP. Honeywell must respond to any comments submitted to Honeywell. The parties agree to provide any such comments in a timely manner so as not to unreasonably affect the construction, timing and schedule for the construction of Building 6. No work that will disturb the Chromium Remedy for Building 6 construction shall begin until (i) the work plan for the Building 6 Further Chromium Remedy has been approved by NJDEP; and (ii) either (a) all Parties have reached agreement on the work plan for the Building 6 Further Chromium Remedy; or (b) at least 10 business days have passed from the date that any Party advises the other

Parties in writing that an impasse has been reached in the meet and confer process with respect to the work plan for the Building 6 Further Chromium Remedy. If the parties do not reach a resolution regarding the work plan for the Building 6 Further Chromium Remedy, any party to the NJCU Consent Decree may present the issue to the United States District Court for the District of New Jersey for resolution on motion.

#### 3.3.2.6 Other Planned Disturbance of the Commercial AOC Chromium Remedy

In accordance with the NJCU Consent Decree paragraph 81, the existing pavement surface in Site 153 North shall constitute the engineering control in areas not covered by the Commercial AOC cap. In the event that the existing pavement is disturbed, Honeywell shall restore the pavement (as soon as reasonably possible, in cooperation with BMUA) unless such pavement is replaced by an equivalent surface material which would then constitute part of the engineering control.

If sections of the BMUA force main sewer pipeline on Site 153 North are being replaced and/or repaired, Honeywell will remove the soil necessary to meet NJDEP's chromium requirement for non-residential use in effect at the time and arrange for the disposal of the excavated material at a facility licensed for the acceptance of this waste and approved by Honeywell.

Pursuant to Paragraph 82 of the NJCU Consent Decree, Honeywell is responsible for the removal, replacement and/or disposal of chromium-contaminated soils whenever:

- Any section of the BMUA force main sewer pipeline on Site 153 North is to be replaced;
- Normal operating repairs for any section of the sewer on Site 153 North results in removal of chromium soils;
- Any portion of ingress and egress and/or roadway areas for which NJCU holds or may in the future hold an easement over Site 153 North is being installed, repaired, or replaced; or
- Normal operating repairs, improvements or any other work on the NJCU property require removal of chromium soils.

#### **MONITORING PLAN**

Areas of excavated materials will be restored with backfill meeting the following criteria: (i) have a hexavalent chromium concentration less than the more stringent of a formal New Jersey soil standard for unrestricted use or 1 milligram per kilogram (mg/kg) and (ii) taking appropriate steps such as the placement of geofabric so that new fill material does not become contaminated by any remaining contaminated soil. Relevant site maps will be updated as necessary subsequent to removal of contaminated materials.

For the NJCU Commercial AOC, future utilities will be installed above the cap, thus potential disturbances in this area would be primarily related to the trench drains, sumps, or monitoring wells associated with the remedial actions, or with future development consistent with the NJCU Consent Decree.

In accordance with Deed Notice requirements, the engineering controls are required to be restored to pre-disturbance conditions within 60 days after the initiation of the disturbance activities and a report filed with the NJDEP. If such disturbance is expected to last beyond 60 days, Honeywell and/or NJCU shall provide additional notification to NJDEP and obtain approval for said disturbance activity. During the period of disturbance, Honeywell will protect the public health and safety and mitigate risk of exposure to contaminants, such as restricting public access to the disturbed area by use of fencing (or other appropriate measures that cannot be bypassed by a trespasser), and measures to minimize erosion, dust generation and water run-on by the use of silt fences, temporary covers (e.g. tarps), sand bags or other appropriate engineering measures.

Upon conclusion of the work, the engineering controls and any other impacted remedial measures must be restored to conform to the original Final 100% Remedial Design specifications or to a level of protection at least equivalent to the original Chromium Remedy as set forth in Article III of the NJCU Consent Decree. A report of the disturbance and restoration activities must be submitted to the NJDEP in accordance with Deed Notice requirements within 60 days after completion of the restoration (in certain situations) or with the biennial protectiveness certification report (refer to the Deed Notices for details regarding reporting requirements). Reports will be made to Plaintiffs in accordance with Section 4 of this LTMP.

#### 3.3.2.7 Unplanned or Emergency Cap Disturbance

In the event of an unplanned activity or emergency that involves disturbance of engineering controls and/or presents the potential for exposure to workers or the public or environment to contaminated materials, NJCU/CRT /BMUA/current owner and/or the party causing such disturbance shall provide notification to the NJDEP Hot Line (1-877-WARNDEP or 1-877-927-6337) upon discovery of such conditions. Honeywell must also be notified via the Chromium Response Hotline (855-727-2658) by the NJCU/BMUA/current owner and/or the party causing the disturbance upon discovery of such conditions (additional Honeywell contact is provided in Section 5).

An unplanned or emergency disturbance of the Chromium Remedy may include major weather events such as a hurricane or other major weather event such as 100-year storm or heavy rainfall that results in flooding in the Commercial AOC area. Within 48 hours following a major weather event (or as soon as practical if conditions prevent access to the Site), an inspection will be performed by Honeywell to determine if there has been any damage to engineering controls, remedy components, or any changes in site conditions or other environmental concern requiring evaluation of impacts to receptors or corrective action. Any new discharges of hazardous substances will be reported to the NJDEP Hotline and remediated in accordance with this Contingency Plan and the NJDEP Technical Requirements for Site Remediation.

Notification to Plaintiffs will be provided by Honeywell or NJCU (for work on the NJCU property) or Honeywell or BMUA (for work at the Site 153 North property) as soon as feasible, and no later than 1 business day after notice to NJDEP, following any emergency or unplanned disturbance of the Chromium Remedy.

Response actions and coordination of work (between Honeywell and any party who disturbs the Chromium Remedy) will follow the procedures and requirements of the Worker Training Manual and SOP, as applicable. To the extent that non-Honeywell entities are performing work in the Commercial AOC, Honeywell must provide written notice to these entities in advance of the commencement of work regarding the need to use properly qualified personnel or contractor(s) to respond and take measures, and of the need to proceed only in accordance with the provisions of the Worker Training Manual to mitigate impacts to workers, the public or the environment from the contaminated materials. Honeywell will document that such written notice was provided to the entities performing the work and will

concurrently provide to Plaintiffs a copy of the communication to the entities regarding the need to comply with the Worker Training Manual.

Upon conclusion of the emergency, the engineering controls and any other impacted remedial measures must be restored by Honeywell and any required reports must be prepared and filed, as may be necessary for the particular emergency. Remedial measures must be restored to conform to the original Final 100% Remedial Design specifications or to a level of protection at least equivalent to the original Chromium Remedy as set forth in Article III of the NJCU Consent Decree.

Deed Notice requirements for emergency situations include taking measures to limit the disturbance of engineering controls and minimizing the time of such disturbance as needed to respond to the emergency; taking measures to limit the risk of exposure to contaminants; restoring the engineering control to pre-emergency conditions as soon as possible; and submittal of report to the NJDEP within 60 days after completion of the restoration of the engineering control (refer to the Deed Notice for specific requirements for emergency situations).

#### 3.3.2.8 Post-Work Documentation

Post-work documentation will be completed consistent with Section 4.1.1.

#### 3.3.3 Commercial AOC Groundwater Levels and Quality

The contingency groundwater extraction and treatment system was activated on April 20, 2016. In September 2016, Honeywell proposed, and the parties agreed, that Honeywell would construct approximately 500 additional linear feet of an underground barrier wall to fully encompass the NJCU Commercial AOC cap in order to restrict the flow of the shallow groundwater and facilitate the maintenance of an inward gradient. Groundwater elevation, extraction flow, and quality monitoring will be performed consistent with the NJCU Consent Decree, the NJCU 100% Design, and as described in greater detail in the NJCU Shallow Groundwater Document that will be developed and attached to this LTMP as an Appendix in 2017. This LTMP and its appendices will be updated in 2017 after the completion of the additional underground barrier wall to reflect the modifications to the groundwater remedy and its attendant monitoring and maintenance requirements.

#### 3.3.4 Vegetative Cover Degradation

Vegetative cover degradation and the need for replacement of vegetation will be determined based on field observations from the quarterly monitoring program and professional judgment regarding the potential for adverse impact to the underlying Chromium Remedy. Disturbances in the vegetative cover area such as soil erosion, settlement, or missing vegetation will be promptly (as soon as practicable in coordination with NJCU, CRT, and/or BMUA, as appropriate) corrected by either regrading, repairing or replacement of vegetation, and if appropriate, the area restored to its original grade. Additional topsoil will be added along with planting of new grass or other vegetation to restore the vegetative cover areas.

If field conditions or weather do not permit prompt repair of vegetative cover, appropriate interim measures will be taken (e.g., geotextile mesh, silt fence or straw bales) so that the affected area is adequately protected until site conditions allow for the implementation of the appropriate corrective actions.

Burrowing animals present a potential problem for maintaining the integrity of the Chromium Remedy, even in an urban environment. Once a burrow has been located, the inhabiting animal(s) will be removed to prevent further damage. If necessary, local animal control experts would be consulted for recommended control or removal methods. After the animal has been removed, the burrow will be inspected to determine the integrity of underlying Chromium Remedy. Areas exhibiting evidence of damage will be repaired by removing sufficient area of the soil cover to repair the damage section. Following repairs, the soil will be replaced in accordance with the original condition and will be seeded.

If field observations during the monitoring program indicate that tree roots are causing damage to nearby paved areas, then the vegetation causing the damage will be promptly removed and the pavement repaired as soon as practicable in coordination with NJCU, CRT, and/or BMUA and in a manner which avoids interference with regular business operations.

## 4.0 REPORTING

This section provides requirements for reporting and periodic plan updates. **Table 1** provides a timetable of the LTMP monitoring and reporting requirements.

#### 4.1 QUARTERLY AND ANNUAL REPORTING

Honeywell will maintain written logs and/or other records to document monitoring and remediation activities undertaken as part of this LTMP. Monitoring and remediation activities will be documented in writing, utilizing industry standard methods (such as bound field books). Quarterly monitoring visual inspections of the Commercial AOC and annual visual inspections of Site 153 North pavement are documented on inspection forms provided in **Appendix E**. All repairs to the Chromium Remedy will be documented in the quarterly inspection forms by including a copy of the Report of Deed Notice Disturbance as required by Section 4.1.1 (below). Copies of records will be provided by Honeywell to the Parties quarterly, as required in paragraph 102 of the NJCU Consent Decree within 30 days of the conclusion of each calendar quarter. Honeywell provides copies of inspection reports to NJDEP on a biennial basis as part of the Biennial Protectiveness Certification Reports (beginning May 4, 2014 and every 2 years thereafter for the NJCU Commercial AOC and beginning November 30, 2012 and every 2 years thereafter for Site 1533). Copies of the Biennial Protectiveness Certification Reports are provided to the Parties concurrent with submittal to NJDEP (see Section 4.2 for further information regarding biennial reports).

Quarterly groundwater monitoring results will be provided by Honeywell to all parties within 30 days of the conclusion of each calendar quarter in the format attached as **Appendix M**. Annual reporting of groundwater monitoring results is performed by Honeywell as part of the Integrated Annual Groundwater Performance Reports for Study Areas 5, 6 and 7 by Cornerstone; the most recent report was submitted June 30, 2016 (Cornerstone, June 2016). It is anticipated that future reporting requirements will also include Remedial Action Protectiveness Biennial Certification Reports for Groundwater to be submitted by Honeywell, following NJDEP issuance of a Remedial Action Permit for Groundwater.

<sup>&</sup>lt;sup>3</sup> The timing of future biennial protectiveness certification reports for Site 153 is expected to be revised following NJDEP issuance of a Remedial Action Permit for Soil.

The applicable requirements of this LTMP and the Integrated Groundwater Sampling and Analysis Plan for Study Areas 5, 6, and 7 will be incorporated by reference into a future Remedial Action Permit for Groundwater. The Remedial Action Groundwater Permit application will be submitted by Honeywell to the NJDEP following completion of remedial actions at SA-6, so that permit applications for the sites and groundwater zones can be coordinated consistent with the existing regional Classification Exception Areas (shallow, deep overburden, bedrock), as well as coordination of timing for submittal of future biennial protectiveness certification reports following NJDEP issuance of the permit.

#### 4.1.1 Chromium Remedy Disturbance Reports

Following completion of work involving the disturbance and restoration of the Chromium Remedy (e.g., engineering controls or cap materials) in the Commercial AOC, Honeywell will provide documentation of the completed work (including that, in advance of the work, the entities performing the work were provided training and with copies of the Worker Training Manual), and certification by a New Jersey Professional Engineer, that the work was completed in compliance with the NJCU Consent Decree and that remedial measures were restored in conformance with the original Final 100% Remedial Design specifications or to a level of protection at least equivalent to the original Chromium Remedy as set forth in Article III of the NJCU Consent Decree, as applicable.

Post-work documentation will be addressed either as part of the Report of Deed Notice Disturbance to the NJDEP when such a report is required, or in the completed closed out Dig Permit Form if the Report of Deed Notice Disturbance is not required or is not completed and submitted within 60 days of restoration of the Chromium Remedy. A Dig Permit Form is considered completed and closed out when all work pursuant to a Dig Permit is complete, the Chromium Remedy has been fully restored, and the section of the Dig Permit Form entitled "After Work Is Complete" has been completed. A copy of the Report of Deed Notice Disturbance will be provided to Plaintiffs concurrent with submittal to the NJDEP, and will also be provided with the next submittal of quarterly inspections pursuant to Section 4.1 (above). Copies of completed closed out Dig Permit Forms will be also provided to Plaintiffs as soon as available. If the Report of Deed Notice Disturbance is not completed and submitted to NJDEP within 60 days of restoration of the Chromium

REPORTING Honeywell

Remedy, Honeywell will provide Plaintiffs the completed closed out Dig Permit Form as soon as it is available.

Once the Chromium Remedy has been disturbed, after 60 days have elapsed and until the time the completed closed out Dig Permit Form is submitted to Plaintiffs, upon Plaintiffs' request, which shall be limited to no more than once per month, Honeywell shall provide a status report detailing the nature and current status of the disturbance (including any temporary measures to prevent exposure to contaminated soils and/or groundwater), the work to design an appropriate repair, the anticipated schedule for the repair of the disturbance, and any repair work conducted as of the time of the status report.

Based upon the completed work to restore the Chromium Remedy, Honeywell shall make updates, if necessary, to the 100% Design As-Built drawings and the design drawings that are part of the Worker Training Manual.

#### 4.1.2 Reporting on Follow-Up to Quarterly Visual Inspections

In the post-work documentation following a quarterly field inspection that indicated deterioration or a disturbance of the Chromium Remedy, Honeywell will provide the results of the sampling if sampling was conducted. If no sampling was conducted, Honeywell will provide the basis for the decision to not sample.

#### 4.1.3 Reporting on Follow-Up to Quarterly Groundwater Monitoring

The reporting requirements for any necessary follow-up or corrective activities based on the results of shallow groundwater monitoring, construction planned or undertaken, or other modifications of the groundwater flow system, or defects identified in the design or construction of the Chromium Remedy, shall be included in the Shallow Groundwater Document to be developed that will be **Appendix L** to this LTMP.

#### 4.2 BIENNIAL CERTIFICATION REPORTS

Remedial Action Protectiveness Biennial Certification Reports for Soils as part of Deed Notice requirements for the NJCU Commercial AOC and Site 153 North will be prepared by Honeywell summarizing the observations of the quarterly and annual inspections and documenting any changes or alteration to the engineering REPORTING Honeywell

controls. The NJDEP reporting form(s) required by the TRSR will be used for this report. The current form is included in **Appendix F.** 

As required by the TRSR, the report will compare New Jersey laws, remediation standards, and other regulations applicable at the time the engineering or institutional controls were established with any relevant subsequently promulgated or modified laws, regulations or remediation standards to determine whether any changes in applicable laws, regulations, or remediation standards have occurred, and whether the institutional controls comply with the requirements of any new laws and regulations. The report will also assess whether the remedy is functioning as intended, whether the exposure assumptions and remedial action objectives used at the time of the remedy selection are still valid, and whether any other information has come to light that requires a reassessment of the protectiveness of the remedy. If necessary, any such decision points will be documented in the appropriate attachments of the NJDEP forms.

Copies of the Biennial Certification Report will be provided by Honeywell to the plaintiffs and stakeholder parties as set forth in paragraph 91 of the NJCU Consent Decree, and all parties mandated by the TRSR including:

- Office of the City Clerk
- Hudson County Clerk
- Owner of Property indicated on the Deed Notice (NJCU)
- Current Property Owner (NJCU)/Operator (BMUA and CRT)

The Biennial Certification Reports are required to be submitted every two years following the recording date of Deed Notices or NJDEP issuance of a Remedial Action Soil Permit. Deed Notice recording dates and Biennial Report due dates are as follows:

Site	Deed Notice	First Biennial	
	Recording Date	Certification Due Date	
NJCU Commercial AOC	May 4, 2012	May 4, 2014 (1)	
Site 153 North	November 30, 2010 (2)	November 30, 2012 (2)	

(1) Next biennial report is due May 4, 2018 and every 2 years thereafter as specified in the NJDEP Remedial Action Soil Permit dated May 4, 2012.

(2) Modified Deed Notice for Site 153 is in progress; timing of future biennial reports will be based on NJDEP issuance of Remedial Action Soil Permit for Site 153.

#### 4.3 MONITORING PLAN UPDATE AND PROCEDURES FOR CHANGES

This LTMP is prepared on the basis of information known by the parties as of the date on its cover. Because the functioning of the shallow groundwater system to create and maintain an inward gradient within the Commercial AOC is being evaluated as of the date of this LTMP, it is not addressed in the LTMP.

In accordance with paragraph 99(l) of the NJCU Consent Decree, the LTMP will be reviewed annually and updated as needed based on changes to field conditions, regulatory requirements, of the Worker Training Manual and/or other relevant project documents for the NJCU Commercial AOC and Site 153 North. The process for making changes to the LTMP is described below.

In accordance with paragraph 100, any Party to the NJCU Consent Decree may propose changes to the scope of monitoring activities in the LTMP. If the parties agree to proposed changes, then the LTMP will be revised to incorporate the agreed upon changes, subject to approval by the NJDEP or a New Jersey Licensed Site Remediation Professional. If the Parties are unable to reach agreement, the Party proposing the change may submit the dispute to the Court for resolution.

#### 4.4 CONTINGENCY PLAN UPDATE/NOTICE TO STAKEHOLDERS

In accordance with paragraph 101 of the NJCU Consent Decree, Contingency Plan requirements include annual notification by Honeywell to the relevant parties (NJDEP and Non-Honeywell Parties) of any event penetrating/compromising the cap or harming the integrity of the Chromium Remedy; the steps taken to identify the problem; and the standards for remedying the problem. This notification will be coordinated with annual notification by Honeywell to Plaintiffs documenting compliance with the requirement to notify other stakeholders (including owners, tenants, and utilities) regarding conditions and activities affecting NJCU Commercial AOC and Site 153 North pursuant to paragraph 104 of the NJCU Consent Decree:

REPORTING Honeywell

Notice, updated annually, to New Jersey One Call and any other underground utility companies that exist now or are implemented in the future that identifies the location of Cr(VI) contaminated fill at or near pipelines under Site 153 North. In order to address this requirement, Honeywell has provided notice to New Jersey One Call. However, New Jersey One Call has informed Honeywell that it cannot function as a hotline service for Cr(VI) issues as it is purely a utility hotline. As a result, in order to assure proper notification of affected entities, Honeywell has been providing notification to individual utility companies identified as having utilities within Site 153. The notification indicates that if a given utility company is contemplating work in the affected area, it needs to notify Honeywell in advance of implementing such work. Honeywell will strive to remain informed about any changes in the presence of utilities in the affected sites and will continue to provide appropriate annual updates. Honeywell has also contracted with Terradex to receive notifications of any entities, including utilities, seeking to engage in subsurface activities at Site 153 North or the NJCU Commercial Area (see Section 2.1.3).

- Notice describing any excavation that either was planned by an owner/operator or Honeywell or was undertaken in an emergency and the safety measures implemented to protect individuals near Site 153 North and the NJCU Commercial AOC during such excavation. Annual summary notice of the Chromium Remedy that is made available on any Honeywell developed website to inform the public of contamination at Study Area 5, Study Area 6 North and Study Area 6 South. The website is located at the following URL: http://www.jerseycitychromiumcleanup.com. This notice will include a description of remedial actions undertaken and contamination remaining at the Commercial AOC. This annual update is required upon completion of the annual long-term monitoring requirements.
- NJCU shall provide Honeywell with a list of tenants in any development on the NJCU Commercial AOC, and Honeywell shall provide annual written notice to the tenants describing the long term monitoring or maintenance activities undertaken with respect to the Chromium Remedy.

Honeywell will provide a letter to the Plaintiffs documenting compliance with the above notification requirements on an annual basis. The first annual notification was provided by Honeywell on April 21, 2011. Future annual notification letters will

REPORTING Honeywell

be provided on or about April 21 each year of any event penetrating/compromising the cap or harming the integrity of the Chromium Remedy within the preceding 12 months from April 1 through March 31.

Pursuant to paragraph 88 of the NJCU Consent Decree, NJCU is required to provide annual written notice, beginning on January 15, 2011, to Honeywell and the Plaintiffs indicating whether NJCU is in compliance with the Deed Notice and whether there are any uses in the Commercial AOC that are prohibited under the Deed Notice or paragraph 87 of the NJCU Consent Decree.

## 5.0 HONEYWELL PROGRAM ORGANIZATION

This section provides Honeywell's program organization and key personnel as of the date of this document. This section will be updated at least annually as necessary.

#### Honeywell Project Manager - Maria Kaouris, Remediation Manager

Honeywell has designated Maria Kaouris as the Remediation Manager and primary contact for this project. Her business address and telephone number follow:

Honeywell 115 Tabor Road Morris Plains, NJ 07950 Phone (973) 455-3302

#### NJDEP Primary Contact - David Doyle

The primary contact for the NJDEP for this project will be the NJDEP Case Manager, Mr. David Doyle. His business address and telephone number is:

New Jersey Department of Environmental Protection Division of Responsible Party Site Remediation 401 E. State Street, P.O. Box 420, Mail Code 401-06 Trenton, NJ 08625-0420 (609) 292-2173

# Environmental Consultant – Amec Foster Wheeler Environment & Infrastructure, Inc.

Amec Foster Wheeler is responsible for conducting cap inspections and preparing the biennial certification reports and, at the direction of Honeywell, may also provide other services, such as oversight of cap repair, if necessary.

47

Amec Foster Wheeler Environment and Infrastructure, Inc. American Metro Center

 $200~\mathrm{American}$  Metro Blvd, Suite 113

Hamilton, NJ 08619 Phone: (609) 689-2829 Primary contacts for Amec Foster Wheeler are as follows:

Project Responsibility	Name	Telephone
		Number
Program Manager	Ed Gaven	609-631-2905
Project Manager	John Heller	609-631-2908
Principal Engineer	Brent O'Dell	609-631-2915
Designated Local Health & Safety Officer	Andrew Shust	609-631-2921
Field/Technical Support	Telly Giouzelis	609-631-2906
	Dave Ambrose	484-542-0980
	Brian Shea	201-323-2557

## 6.0 REFERENCES

- Amec Environment & Infrastructure, Inc., 2012. Remedial Action Report, Study Area 5, Baldwin Steel (Site 90), M.I. Holdings (Site 184), and Portion of Morris Canal Site (Site 153 North); March 2012; revised September 2012.
- Cornerstone, 2014a. Integrated Groundwater Sampling and Analysis Plan, Study Areas 5, 6 and 7; November 5, 2013; last revised April 29, 2014.
- Cornerstone, 2016. Integrated Annual Groundwater Performance Report for 2014, Study Areas 5, 6 and 7; June 17, 2016.
- Mactec Engineering and Consulting, Inc., 2007. Final Supplemental Remedial Investigation Report/Remedial Action Selection Report/Remedial Action Work Plan; Study Area 5 New Jersey City University Redevelopment Former Baldwin Steel Site (Site 090) Former MI Holdings Site (Site 184) Former Morris Canal Site (Site 153 North) Abutting Sites 090 and 184 Jersey City, NJ. July 2007.
- Mactec Engineering and Consulting, Inc., 2010. Chromium Remedy 100% Design Report, SA-5 NJCU Redevelopment, NJDEP Sites 090, 184 and 153, Jersey City, New Jersey; May 10, 2010. Final 100% Design Report June 10, 2010.
- New Jersey Department of Environmental Protection, 2012. Technical Requirements for Site Remediation: N.J.A.C. 7:26E. May 7, 2012.
- TetraTech NUS, 1999. Draft Remedial Investigation Report for Study Area 5, Sites 079, 090, 117, 153 and 184. Jersey City, New Jersey. November 1999.

# 7.0 LIST OF ACRONYMS AND ABBREVIATIONS

ACO Administrative Consent Order

AOC Area of Concern

BMUA Bayonne Municipal Utilities Authority

Cr(VI) Hexavalent Chromium

EPA United States Environmental Protection Agency

LLDPE Linear Low Density Polyethylene

LTMP Long Term Monitoring Plan

mg/kg milligrams per kilogram

N.J.A.C. New Jersey Administrative Code

NJCU New Jersey City University

NJDEP New Jersey Department of Environmental Protection

OSWER Office of Solid Waste & Emergency Response

RAR Remedial Action Report

SA Study Area

SOP Standard Operating Procedure

TRSR Technical Requirements for Site Remediation

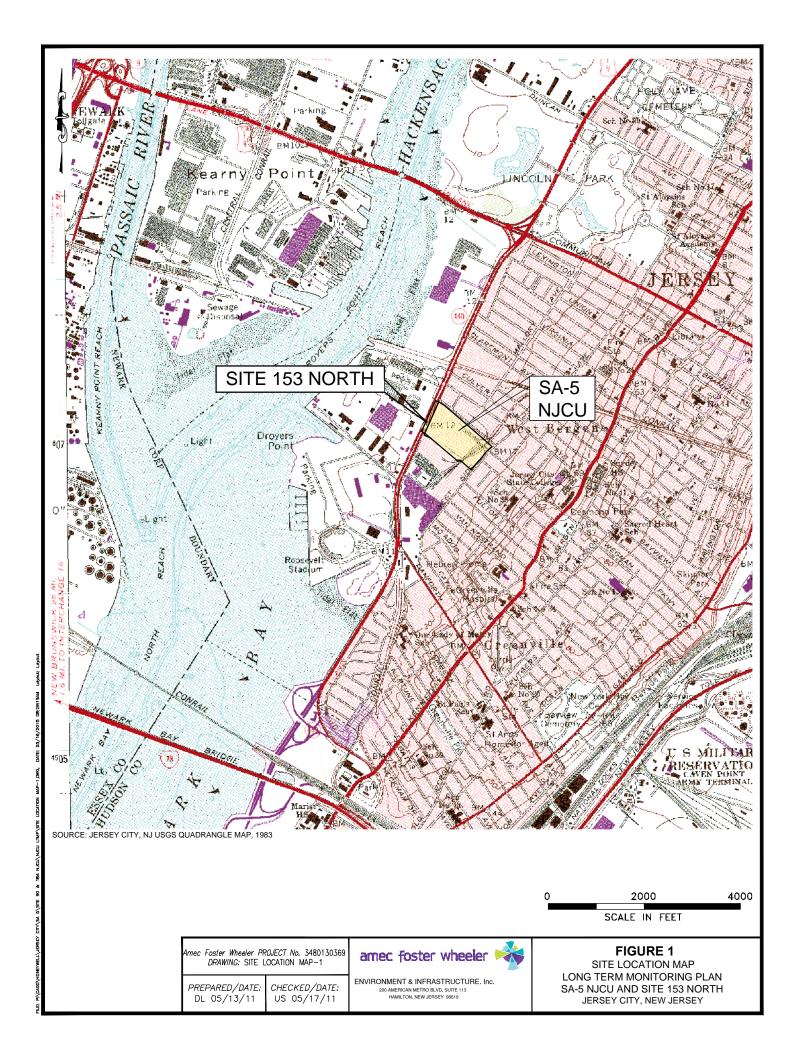


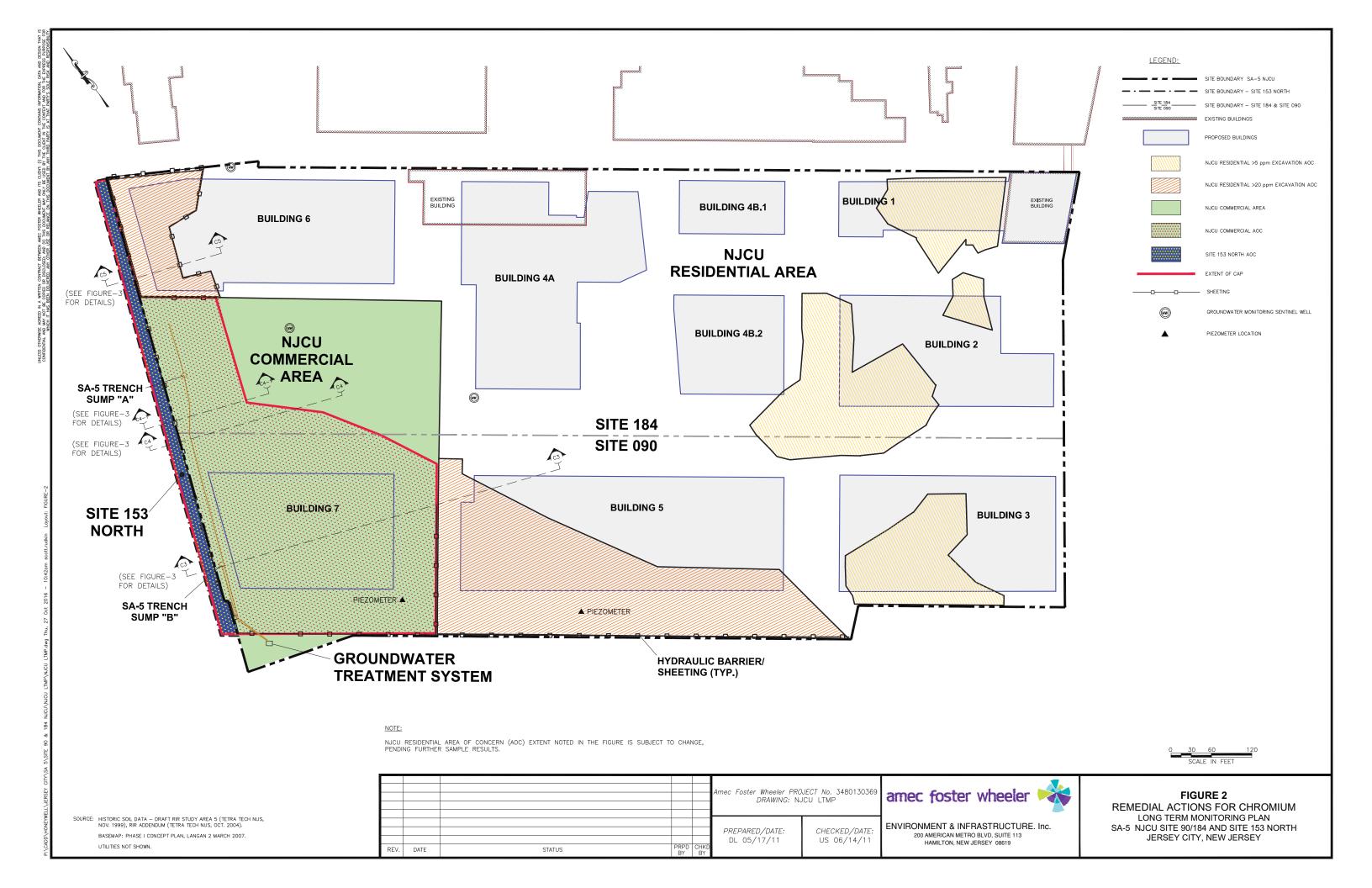
# Table 1 LTMP Inspection/Monitoring and Reporting Timetable Study Area 5 NJCU Commercial AOC and 153 North

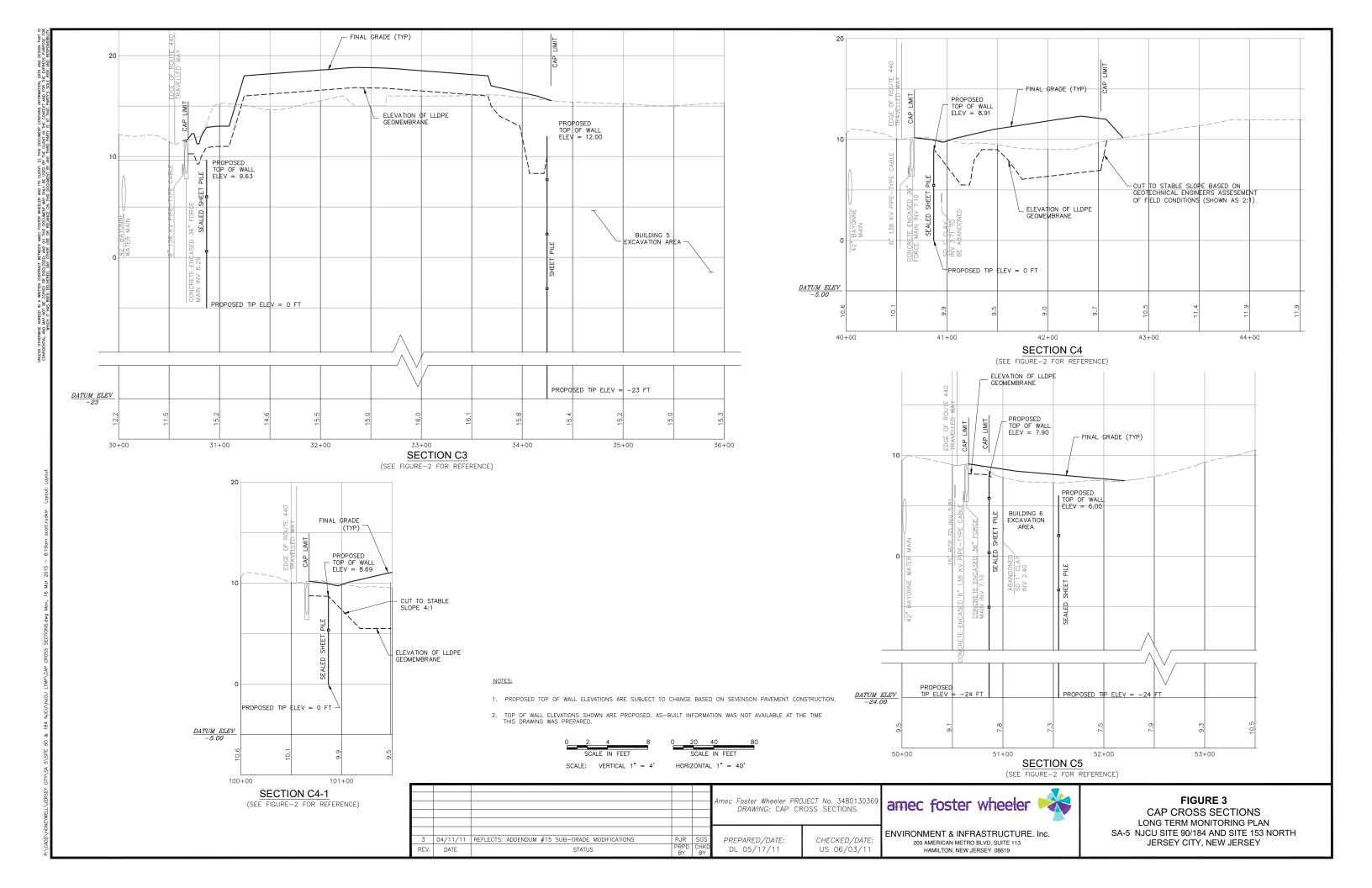
MONTORING PLAN TASK	FREQUENCY	SCHEDULE	REFERENCE / COMMENTS
INSPECTIONS / MONITORING			
Visual inspection of Commercial AOC, including grade and slope; settlement/ subsidence; vegetative cover; animal burrowing; disturbances due to development or BMUA sewer repairs	Quarterly	Beginning March 2012; quarterly thereafter	Consent Decree Par. 99(a) through (f) (Deed Notice recorded 5/4/2012)
NJCU Commercial AOC signage	Annual	Annual	LTMP Section 3.1.8
Construction and development of NJCU Commercial AOC and Residential AOC below 4 feet soil	During Construction	To be determined prior to construction	Consent Decree Par. 99(h & i)
NJCU Commercial AOC Shallow Groundwater: GW Level Measurements at Monitoring Wells and Piezometers	Quarterly	Beginning March 2012; quarterly thereafter	Consent Decree Par. 99(g) Timing to be coordinated with quarterly annual cap inspections.
NJCU Commercial AOC Shallow Groundwater: Sampling of Monitoring Wells	Quarterly	Quarterly Beginning March 2012	NJCU 100% Design; Shallow Groundwater Monitoring Document
Site 153 North Pavement Cap	Annual	Beginning April 2012; Annual thereafter	Consent Decree Par. 99(j)
Commercial AOC – visual inspection following major weather event (such as 100-year storm or heavy rainfall resulting in flooding)	As applicable	Within 48 hours of major weather event, as practicable	LTMP Section 3.3.2.7; inspection to evaluate any damage to engineering controls or environmental concerns requiring corrective action
REPORTING			
Deed notice compliance by NJCU	Annual	First submittal by 1/15/2011; annually thereafter	Consent Decree Par. 88 Honeywell will remind NJCU 30 days prior to due date for submitting report
Biennial Certification Report - NJCU Commercial AOC	Biennial	First submittal by 5/4/2014; every 2 years thereafter	Consent Decree Par. 91(b)
Biennial Certification Report - Site 153 North	Biennial	First submittal by 11/30/2012; every 2 years thereafter	Consent Decree Par. 91(a)(iii) The timing of future biennial reports may change following NJDEP issuance of Remedial Action Soil Permit
Inspection/Monitoring Logs Records - Commercial AOC	Quarterly	Quarterly, by end of month following calendar quarter	Consent Decree Par.102 Maintain logs/submit quarterly and with biennial report
Inspection/Monitoring Logs or Records - Site 153 North Pavement Cap	Annual	Annual; concurrent with Commercial AOC quarterly logs	Consent Decree Par.102 Maintain logs/submit annually and with biennial report
Post-Disturbance Reports for work involving disturbance and restoration of the chromium remedy	As applicable	As applicable, per LTMP and Deed Notice	Deed Notice and LTMP Section 4; Reporting includes Deed Notice Disturbance Reports or completed Dig Permit (if Deed Notice Disturbance Report is not required or submitted within 60 days of restoration)
LTMP/Contingency Plan Annual Review and Notification to Riverkeeper and NJDEP	Annual	First submittal April 21, 2011; annually thereafter	Consent Decree Par.101 (part of annual notification to stakeholders/utilities under Paragraph 104)
Annual review, updated if necessary based on changes to field conditions or regulatory requirements, of the Worker Training Manual	Annual	Annual by March 31	Consent Decree Par.99(l)
Work Plan for Additional Chromium Remedy prior to Building 7 development	As applicable	Prior to work involving removal of chromium soils and restoration of cap materials	Consent Decree Par.76 and LTMP Section 3.3.2.4; Honeywell submit work plan to the NJDEP and non-Honeywell Parties with an Interest

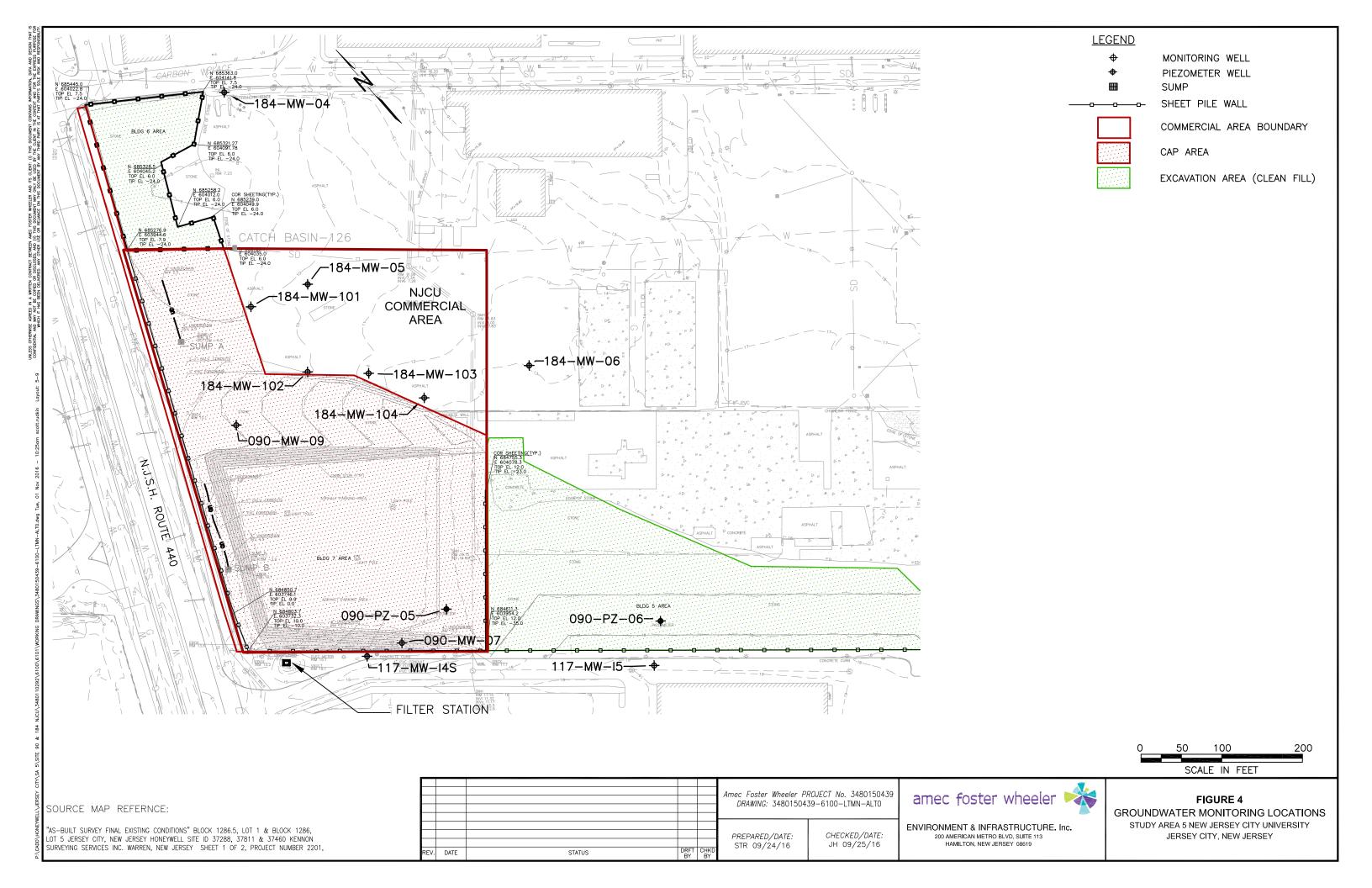
Work Plan for Further Chromium	As applicable	Prior to work	LTMP Section 3.3.2.5; Honeywell submit			
Remedy in the area of Building 6		involving	work plan to the NJDEP, NJCU,			
		disturbance of	Plaintiffs, and any other entity with			
		chromium remedy	ownership or real property interest			
PUBLIC NOTICE						
New Jersey One Call notification on the	Annual	Beginning April	Consent Decree Par.104(a)			
location and type of contamination at or		21, 2011; annually				
near pipeline (153 North)		thereafter				
Annual Notice to Stakeholders/Utilities	Annual	same as above	Consent Decree Par.104(b)(c)			
regarding planned or emergency						
disturbance of the chromium remedy at						
153 North or the Commercial AOC						
Annual update website to inform the public about chromium remedies	Annual	same as above	Consent Decree Par.104(d)			
NJCU provide to Honeywell a list of	Annual	Annual as	Consent Decree Par.104(e)			
tenants in any development on the NJCU		applicable, for	(-)			
Commercial AOC. Honeywell to provide		tenants in the				
annual notice to tenants of any long term		NJCU Commercial				
monitoring and maintenance activities		AOC				
with respect to the chromium remedy						
OTHER NOTIFICATIONS						
Owner/Operator of Commercial AOC:	As applicable	In the event of	Deed Notice;			
notify NJDEP in the event of disturbance		disturbance of	Notify NJDEP at 877-WARNDEP within			
of engineering controls		engineering	24 hours (for planned disturbance) or			
		controls	immediately (for emergency disturbance)			
NJCU notify Honeywell prior to planned	As applicable	At least 7 business	LTMP Section 3.3.2.2			
disturbance of chromium remedy		days prior to				
		disturbance				
Honeywell notify Plaintiffs prior to	As applicable	At least 5 business	Same as above			
planned disturbance of chromium remedy		days prior to				
		disturbance				
NJCU and Honeywell provide schedule of	Quarterly	By the end of each	Same as above;			
activities that may disturb engineering		calendar quarter	schedule includes 6-month look ahead			
controls to Plaintiffs			and dig permit status table			
BMUA notify Honeywell prior to any	As applicable	Prior to	Same as above			
planned disturbance of chromium remedy		disturbance of				
		chromium remedy				
BMUA or Honeywell notify Plaintiffs	As applicable	At least 5 business	Same as above			
prior to planned disturbance of chromium		days prior to				
remedy		disturbance				
BMUA and Honeywell provide schedule	Quarterly	By the end of each	Same as above;			
of activities that may disturb chromium		calendar quarter	schedule includes 6-month look ahead			
remedy at Site 153 North to Plaintiffs			and dig permit status table			














# APPENDIX A

RELEVANT REGULATORY CORRESPONDENCE

NJDEP No Further Action Letter

NJDEP Remedial Action Soil Permit for NJCU Commercial Area



# State of New Jersey

CHRIS CHRISTIE
Governor

DEPARTMENT OF ENVIRONMENTAL PROTECTION

BOB MARTIN Commissioner

KIM GUADAGNO Lt. Governor

> Site Remediation Program P.O. Box 028 Trenton, NJ 08625-0028 Phone #: 609-292-1250 Fax #: 609-777-1914

> > May 7, 2012

Honeywell International Inc. Attn: Mr. John Morris, Remediation Director 101 Columbia Road Morristown, NJ 07962-1057

#### Re: Area of Concern - Conditional No Further Action Letter

Remedial Action Type: Soils Only - Restricted Use for the CCPW Area of Concern Only as Defined Below

Hudson County Chromate - Honeywell

Study Area 5, New Jersey City University – Former Baldwin Steel (Hudson County Chromate Site 090) and Former MI Holdings (Hudson County Chromate Site 184)

Route 440 and West Side Avenue, Jersey City, Hudson County

Program Interest #: Site 090 PI# 031779 and Site 184 PI# 000015

Activity Number: RPC 920001 (Site 090) RPC930001 (Site 184)

Document Title: Honeywell\_SA5\_090\_184\_AOC\_NFA\_050712

Blocks 1286, 1286.5, Lots 5&6D, 1&2

Dear Mr. Morris:

Pursuant to N.J.S.A. 58:10B-13.1 and N.J.A.C. 7:26C, the New Jersey Department of Environmental Protection (Department) issues this Conditional No Further Action Letter for the remediation of the Chromate Chemical Production Waste (CCPW) area of concern (AOC) specifically referenced above, so long as Honeywell International Inc. (Honeywell) did not withhold any information from the Department. This action is based upon information in the Department's case file and Honeywell's final certified report dated March 2012. In issuing this AOC - No Further Action (AOC-NFA) letter, the Department has relied upon the certified representations and information provided to the Department. To remain in compliance with the terms of this AOC-NFA letter, Honeywell, as well as each subsequent owner, lessee and operator must comply with the conditions noted below.

By issuance of this AOC-NFA letter, the Department acknowledges the completion of a Remedial Action pursuant to the Technical Requirements for Site Remediation (N.J.A.C. 7:26E), and the Consent Judgment dated September 7, 2011, for the CCPW AOC and no

other areas. CCPW is defined in the Consent Judgment as "the residual solid material produced by the processing of raw chromite bearing ore at a facility in Hudson County formerly owned or operated by one of the Companies or their predecessors. CCPW shall include COPR (chromite ore processing residue), and/or hexavalent chromium associated with COPR, and/or other metals associated with COPR and/or other material containing COPR."

By operation of law, a Covenant Not to Sue pursuant to N.J.S.A. 58:10B-13.1 applies to this remediation. The Covenant Not to Sue is subject to any conditions and limitations contained herein. The Covenant Not to Sue remains effective only as long as the real property referenced above continues to meet the conditions of this AOC-NFA letter and applicable permits.

#### NO FURTHER ACTION CONDITIONS

Pursuant to N.J.S.A. 58:10B-12o, Honeywell and any other person who was liable for the cleanup and removal costs, and remains liable pursuant to the Spill Act, shall inform the Department in writing within 14 calendar days whenever its name or address changes. Any notices submitted pursuant to this paragraph shall reference the above case numbers and shall be sent to: Bureau of Case Assignment and Initial Notice - Case Assignment Section, 401-05H, P.O. Box 420, Trenton, N.J. 08625-0420.

Honeywell, as well as each subsequent owner, lessee and operator (collectively Successors) shall comply with each of the following:

Honeywell has obtained all applicable permit(s) and authorization(s) to ensure that this remedial action remains protective of public health, safety and the environment into the future provided that Honeywell, as well as each subsequent owner, remains in full compliance with the terms and conditions of those permit(s) and authorization(s). The designation permit number for the Remedial Action Soil Permit is RAP120001 (effective May 4, 2012).

#### **NOTICES**

#### Building Interiors Not Addressed

Please be advised that the remediation that is covered by this AOC-NFA letter does not address the remediation of hazardous substances that may exist in building interiors or equipment; including, but not limited to, radon, asbestos and lead. As a result, any risks to human health presented by any building interior or equipment remains. A complete building interior evaluation should be completed by the owner before any change in use or re-occupancy is considered.

Soils-Only NFA when Ground Water Contamination remains from that Area(s) of Concern or Site

This AOC-NFA letter only applies to soils at the referenced site. By issuing this AOC-NFA letter, the Department has relied on the completion of remedial activities for soils and groundwater as per the NJDEP approved Remedial Action Work Plan (July 26, 2007). As per the referenced document, the implemented groundwater remedy includes a vertical hydraulic barrier, groundwater collection system with two extraction sumps, and a treatment system vault with connection to the local Publically-Owned Treatment Works. Three sentinel wells installed outside of the capped area will be monitored for groundwater levels and quality in accordance with provisions detailed in the Final Long Term Monitoring Plan. Results of the groundwater monitoring form the basis for need of any operation of the treatment system.

Please be advised that if changes in future ground water data no longer support the completed soils remedy, additional soil remediation may be necessary. Please note that there is an affirmative obligation to remediate the remaining contamination, within specific regulatory and mandatory timeframes, pursuant to the Spill Compensation and Control Act, N.J.S.A. 58:10-23.11 et seq. and the Site Remediation Reform Act, N.J.S.A. 58:10C-1 et seq.

Thank you for your attention to these matters. If you have any questions regarding this matter, please contact me at (609) 984-2905.

Sineerely,

Thomas J Cozzi Assistant Director

Site Remediation MDPP

c: Honorable Jerramiah T. Healy, Mayor of Jersey City
 William Matsikoudis, Jersey City Corporation Counsel
 Joseph Castagna, Jersey City Division of Health
 Robert Ferraiuolo, Hudson Regional Health Commission
 David S. Doyle, Case Manager, NJDEP
 Teruo Sugihara, Section Chief, NJDEP-BEERA
 David Van Eck, NJDEP -BGWPA
 NJDEP-BOMM – Rob Hoch (as applicable for sites with Deed Notices)

NJDEP- BISPS – Nick Sodano (CEA, Deed Notice and Historic Fill applicable)



# State of New Jersey

CHRIS CHRISTIE

Governor

DEPARTMENT OF ENVIRONMENTAL PROTECTION

BOB MARTIN Commissioner

KIM GUADAGNO Lt. Governor

Site Remediation Program

Bureau of Operations Maintenance and Monitoring 401 E. State Street P.O. Box 420 Mail Code 401-06F Trenton, NJ 08625-0420 Phone: (609) 984 – 2990

Fax: (609) 777- 0899

May 4, 2012

Maria Kaouris Remediation Manager Honeywell International, Inc. 101 Columbia Road Morristown, NJ 07962

Mr. William Fellenberg Vice President New Jersey City University 2039 Kennedy Boulevard Hepburn Hall Room 321 Jersey City, NJ 07305

RE: Remedial Action Soil Permit

Site Name: NEW JERSEY CITY UNIVERSITY

A/K/A: Study Area 5 New Jersey City University

A/K/A: Former Baldwin Steel (Site #90) A/K/A: Former MI Holdings Site (Site #184)

A/K/A: Hudson County Chrome Site # 90 A/K/A: Hudson County Chrome Site # 184 Address: Route 440 and West Side Avenue

City: Jersey City County: Hudson

SRP Program Interest #: 031779

Remedial Action Soil Permit #: RAP120001

Block: 21902, Lot(s): 14, 13, 2 and 3

Dear: Co-Permittee:

Enclosed is a Soil Remediation Permit issued pursuant to the Site Remediation Reform Act, 58:10C-1 et seq. and the Administrative Requirements for the Remediation of

Contaminated Sites at N.J.A.C. 7:26C-1 <u>et seq.</u> This permit became effective on 05/04/2012. Please note the referenced permit and program interest numbers and refer to them when corresponding with the Department.

The enclosed permit requires the permittee to conduct monitoring, maintenance and evaluation for compliance and effectiveness of the remedial action and its associated institutional and engineering control(s). The permit establishes all requirements necessary for demonstrating that the remedial action and control(s) continue to be protective of public health, safety and the environment.

Please be aware that there are annual fees associated this permit in accordance with N.J.A.C. 7:26C-4.4. These annual permit fees will be handled by invoicing the fee billing contact we have on record:

Honeywell International, Inc.
Maria Kaouris
Remediation Manager
101 Columbia Road
Morristown, NJ 07962

Any changes to this contact should be brought to the Departments attention. Changes to fee billing contacts are updates and <u>are not</u> considered modifications to the permit.

The Department looks forward to future continued cooperation in working together to provide a healthy environment for the citizens of New Jersey and to protect its resources. Going forward, questions or comments regarding this permit should be addressed to the Bureau of Operations, Monitoring and Maintenance at 609-984-2990, attention Robert Soboleski, Chief.

Sincerely,

Wayne C. Howitz, Assistant Director

Remedial Management and Operations Element

#### Enclosure

cc: Robert Soboleski, Chief, BOMM Nick Sodano, Manager, GIS

> Honorable Jerramiah T. Healy Mayor Jersey City 280 Grove Street Jersey City, New Jersey 07302

Jersey City Construction Code Office 30 Montgomery Street Room 412 (Main Office) Jersey City, NJ 07302

Jersey City Department of Planning 30 Montgomery Street Room 412 (Main Office) Jersey City, NJ 07302

Jersey City Department of Health and Human Services 201 Cornelison Avenue Jersey City, NJ 07304

Hudson County Division of Planning Meadowview Complex 595 County Avenue Building 1, Floor 2 Secaucus, N.J. 07094

Hudson County Regional Health Commission Meadowview Campus, Building 1 595 County Avenue Secaucus, NJ 07094

Hudson County Clerk's Office Hudson County Plaza 257 Cornelison Avenue - 4th Floor Jersey City NJ 07302

Kinjal Shah Project Manager AMEC Environment & Infrastructure, Inc. 200 American Metro Boulevard Suite 113 Hamilton, NJ 08619

#### **New Jersey Department of Environmental Protection**



**Bureau of Operations Maintenance & Monitoring 401 East State Street** P.O. Box 420 Mail Code 401-06F Trenton, NJ 08625-0420

Phone #: 609-984-2990 Fax #: 609-633-2360

# SOIL REMEDIAL ACTION PERMIT

The New Jersey Department of Environmental Protection hereby grants you a Remedial Action Permit pursuant to N.J.S.A. 58:10C-1 et seq. and N.J.A.C. 7:26C-1 et seq. for the facility/activity named in this document. This permit is the regulatory mechanism used by the Department to help ensure your remedial action will be protective of human health and the environment.

This permit establishes the monitoring, maintenance, and evaluation requirements for determining the effectiveness of the deed notice's engineering control.

Site Name: **Program Interest ID #:** 

**NEW JERSEY CITY UNIVERSITY** 

A/K/A: Study Area 5

A/K/A: Former Baldwin Steel A/K/A: Former MI Holdings Site

A/K/A: Hudson County Chrome Site # 90 A/K/A: Hudson County Chrome Site # 184

031779 - (Site # 90) 000015 - (Site # 184)

Facility Address:

**Route 440 and West Side Avenue** 

Jersey City, NJ 07304

**Hudson County** 

Block: 21902 Lot: 13, 14, 2, 3

Block: 2190 Lot(s):13 & 14 (Formerly Block: 1286, Lot(s):5

& 6D) - Site # 90

Block: 2190, Lot(s):2 & 3 (Formerly Block: 1286.5, Lot(s):

1 & 2) - Site # 184

RA PERMIT #:

RAP120001

Permit Type: Deed Notice w/Engineering Control

Person Responsible for Conducting the Remediation - Co-Permittee:

**Maria Kaouris** 

**Remediation Manager** 

Honeywell International, Inc.

101 Columbia Road Morristown, NJ 07962

Phone #: (973) 455-3302 Fax #: (973) 455-3082

Email Address: maria.kaouris@honeywell.com **Primary Responsibility for Permit Compliance** 

Remedial Action Soil Permit #: RAP120001 Site Name: NEW JERSEY CITY UNIVERSITY

**Property Owner/ Co-Permittee:** 

William Fellenberg
Vice President
Division of University Advancement
New Jersey City University
2039 Kennedy Boulevard
Hepburn Hall
Room 321

Jersey City, NJ 07305 Phone #: (201) 200-3344 Fax #: (201) 200-2168

Email Address: wfellenberg@njcu.edu

 Issuance Date:
 Effective Date:

 05/04/2012
 05/04/2012

# I. Authority

The Department is issuing this permit in accordance with N.J.S.A. 58:10C-1 et seq. and N.J.A.C. 7:26C-1et seq.

# **II. Permit Requirements**

#### A. MONITORING REQUIREMENTS

- 1. The permittee shall conduct monitoring and maintenance pursuant to Exhibit C of the attached Deed Notice. [N.J.A.C. 7:26C-7.5(a)2]
- 2. The permittee shall conduct periodic inspections of each engineering control to determine its integrity, operability and effectiveness. [N.J.A.C. 7:26C-7.5(a)2]
- 3. The permittee shall conduct periodic inspections of any excavations or disturbances that have resulted in unacceptable exposure to the soil contamination. The permittee shall maintain a detailed maintenance and evaluation log. [N.J.A.C. 7:26C-7.5(a)2]

#### B. REMEDIAL ACTION PROTECTIVENESS BIENNIAL CERTIFICATION

## 1. Reporting Requirements

a. The permittee shall prepare and submit to the Department a remedial action protectiveness certification every two years following the anniversary of the date of the effective date of this permit. The certification shall be submitted on the required form provided by the Department. Submit a remedial action protectiveness biennial certification biennially from the effective date of this permit. [N.J.A.C. 7:26C-7.4(b)1]

# 2. Evaluation Requirements

a. The permittee shall hire a licensed site remediation professional to prepare and certify that the remedial action continues to be protective of the public health and safety and the environment. [N.J.A.C. 7:26C-1]

Remedial Action Soil Permit #: RAP120001 Site Name: NEW JERSEY CITY UNIVERSITY

- b. The permittee shall conduct the remediation in accordance with all applicable statutes, rules, and guidance. [N.J.A.C. 7:26C-1.2(a)]
- c. The permittee shall provide the results of the periodic inspections required under the monitoring requirements of this permit. [N.J.A.C. 7:26C-1.2]
- d. The remedial action protectiveness biennial certification shall include an evaluation of any actual or pending zoning or land use changes to determine if these changes are consistent with the use restrictions contained in the attached deed notice/declaration of environmental restriction. If the evaluation finds that the engineering/institutional controls are no longer protective of the public health and safety and the environment, the permittee shall implement appropriate remedial action to ensure that the engineering/institutional controls are protective of the public health and safety and the environment. [N.J.A.C. 7:26C-1.2]
- e. The remedial action protectiveness biennial certification shall include a comparison of the laws, Remediation Standards, and other regulations applicable at the time the engineering or institutional control was established with any relevant subsequently promulgated or modified laws or regulations to determine whether the engineering or institutional control remains protective. The results shall be provided in table format, comparing of applicable laws, regulation and standards. [N.J.A.C. 7:26C-1.2]

#### C. FINANCIAL ASSURANCE REQUIREMENTS

- 1. Reporting Requirements Letter of Credit
  - a. The permittee that uses a line of credit to satisfy the requirements of financial assurance shall submit to the Department a written statement from the lender confirming the value of the line of credit in an amount that the Department has approved or a licensed site remediation professional has certified, and confirming that the lender has renewed the line of credit for the next consecutive 12-month period. Submit a statement confirming the value of the remediation funding source/financial assurance annually, starting 30 days prior to the initial anniversary date of this permit. [N.J.A.C. 7:26C-5.6(b)]
  - b. The permittee shall prepare an estimate of the future costs to operate, maintain, and inspect all engineering controls subject to this permit, and submit it to the Department. Submit engineering controls maintenance cost estimate with the protectiveness biennial certification biennially from the effective date of this permit. [N.J.A.C. 7:26C-7.7(a)1]

#### 2. Financial Assurance - Maintenance

c. The permittee shall maintain financial assurance in accordance with the remediation funding source in an amount equal to or greater than the most recent estimated full cost to operate, maintain, and inspect all engineering controls that are part of any remedial action over the life of the permit. [N.J.A.C. 7:26C-7.7(a)2]

## D. FEES

1. For each year hereafter on the anniversary of the effective date of this permit, the Department shall invoice the permittees the amount of the annual remedial action permit fee. [N.J.A.C. 7:26C-4.4]

Remedial Action Soil Permit #: RAP120001 Site Name: NEW JERSEY CITY UNIVERSITY

#### E. PERMIT TRANSFERS

 The permittee shall, at least 60 days prior to the sale or transfer of the property, or transfer of the operation of the property, or termination of a lease, submit a Remedial Action Permit Transfer/Change of Ownership Application and pay the permit transfer fee to the Department. [N.J.A.C. 7:26C-7.8]

## F. PERMIT MODIFICATIONS

#### 1. Soil Permit Modifications

- a. The permittee shall apply to have the Department modify a remedial action permit within 30 days after a statement that the permittee has completed a protectiveness evaluation required in its permit and has determined that the remedial action is not adequately protective of the public health and safety and of the environment, and stating the reasons for coming to this conclusion. [N.J.A.C. 7:26C-7.9(b)1]
- b. The permittee shall apply to have the Department modify a remedial action permit within 30 days after any person proposes to change the engineering controls applicable to the site, as described in the deed notice filed for the property. [N.J.A.C. 7:26C-7.9(b)3]
- c. The permittee shall apply to have the Department modify a remedial action permit within 30 days after the municipality has revised the lot and block designations of the property. [N.J.A.C. 7:26C-7.9(b)4]
- d. The permittee shall apply to have the Department modify a remedial action permit within 30 days after the permittee changes its name or address. [N.J.A.C. 7:26C-7.9(b)5]

# G. PERMIT TERMINATIONS

1. A request for a permit termination can be filed by submitting a Remedial Action Permit Application to terminate the permit to the Department when the remedial action meets all applicable remediation standards without the need for the remedial action permit and the remedial action is protective of the public health and safety and of the environment without the presence of the remedial action permit. [N.J.A.C. 7:26C-7.10(a)]

#### H. FORM SUBMITTAL

- 1. Any forms, applications or documents required by this chapter that can be submitted in an electronic format shall be submitted electronically 90 days after the date that the Department informs the public in the New Jersey Register that the relevant electronic application is functional. [N.J.A.C. 7:26C-1.6(c)]
- 2. All submissions required pursuant to this permit shall be made on forms approved and available from the Department. These forms and instructions for completing these forms can be found at http://www.nj.gov/dep/srp/srra/forms. [N.J.A.C. 7:26C-1.6(b)]

#### I. RESTRICTED LAND USES

1. Contaminated sites remediated to non-residential soil remediation standards that require the maintenance of engineering and/or institutional controls cannot be converted to a child care facility, public, private or charter school without the Department's prior approval, unless

Remedial Action Soil Permit #: RAP120001 Site Name: NEW JERSEY CITY UNIVERSITY

a presumptive remedy is implemented pursuant to the Department's Presumptive Remedy Guidance (http://www.nj.gov/dep/srp/guidance/srra/presumptive\_remedy\_guidance.pdf). [N.J.A.C. 7:26C-1.2]

# **III. Permit Schedule**

Permit Effective Date: 05/04/2012		
Submission Requirement	Due Date	
Submit a statement confirming the value of the remediation funding source/financial assurance	04/04/2014	
Submit a remedial action protectiveness biennial certification	05/04/2014	
Submit a statement confirming the value of the remediation funding source/financial assurance	04/04/2015	
Submit a statement confirming the value of the remediation funding source/financial assurance	04/04/2016	
Submit a remedial action protectiveness biennial certification	05/04/2016	
Submit a statement confirming the value of the remediation funding source/financial assurance	04/04/2017	
Submit a statement confirming the value of the remediation funding source/financial assurance	04/04/2018	
Submit a remedial action protectiveness biennial certification	05/04/2018	
Submit a statement confirming the value of the remediation funding source/financial assurance	04/04/2019	
Submit a statement confirming the value of the remediation funding source/financial assurance	04/04/2020	
Submit a remedial action protectiveness biennial certification	05/04/2020	
Submit a statement confirming the value of the remediation funding source/financial assurance	04/04/2021	
Submit a statement confirming the value of the remediation funding source/financial assurance	04/04/2022	
Submit a remedial action protectiveness biennial certification	05/04/2022	
Submit a statement confirming the value of the remediation funding source/financial assurance	04/04/2023	
Submit a statement confirming the value of the remediation funding source/financial assurance	04/04/2024	
Submit a remedial action protectiveness biennial certification	05/04/2024	
Submit a statement confirming the value of the remediation funding source/financial assurance	04/04/2025	
Submit a statement confirming the value of the remediation funding source/financial assurance	04/04/2026	
Submit a remedial action protectiveness biennial certification	05/04/2026	
Submit a statement confirming the value of the remediation funding source/financial assurance	04/04/2027	
Submit a statement confirming the value of the remediation funding source/financial assurance	04/04/2028	
Submit a remedial action protectiveness biennial certification	05/04/2028	
Submit a statement confirming the value of the remediation funding source/financial assurance	04/04/2029	
Submit a statement confirming the value of the remediation funding source/financial assurance	04/04/2030	
Submit a remedial action protectiveness biennial certification	05/04/2030	
Submit a statement confirming the value of the remediation funding source/financial assurance	04/04/2031	

Remedial Action Soil Permit #: RAP120001 Site Name: NEW JERSEY CITY UNIVERSITY

Permit Effective Date: 05/04/2012	
Submission Requirement	Due Date
Submit a statement confirming the value of the remediation funding source/financial assurance	04/04/2032
Submit a remedial action protectiveness biennial certification	05/04/2032
Submit a statement confirming the value of the remediation funding source/financial assurance	04/04/2033
Submit a statement confirming the value of the remediation funding source/financial assurance	04/04/2034
Submit a remedial action protectiveness biennial certification	05/04/2034
Submit a statement confirming the value of the remediation funding source/financial assurance	04/04/2035
Submit a statement confirming the value of the remediation funding source/financial assurance	04/04/2036
Submit a remedial action protectiveness biennial certification	05/04/2036
Submit a statement confirming the value of the remediation funding source/financial assurance	04/04/2037
Submit a statement confirming the value of the remediation funding source/financial assurance	04/04/2038
Submit a remedial action protectiveness biennial certification	05/04/2038
Submit a statement confirming the value of the remediation funding source/financial assurance	04/04/2039
Submit a statement confirming the value of the remediation funding source/financial assurance	04/04/2040
Submit a remedial action protectiveness biennial certification	05/04/2040
Submit a statement confirming the value of the remediation funding source/financial assurance	04/04/2041
Submit a statement confirming the value of the remediation funding source/financial assurance	04/04/2042

Biennial certifications are required to be performed and submitted according to the schedule(s) in the Permit Requirements, and shall continue to be submitted until the Permit is terminated or modified.

Your Soil Remediation Action Permit under Administrative Requirements for the Remediation of Contaminated Sites, N.J.A.C. 7:26C-1 <u>et seq.</u> has been approved by the New Jersey Department of Environmental Protection.

Sincerely,

**Date:** May 4, 2012

Wayne C. Howitz, Assistant Director

Remedial Management and Operations Element

# IV. Attachments:

A. Deed Notice

Deed Notice ID: DER987335

Filed Deed Notice in the Hudson County Clerk's Office

Book Number the Deed Notice is filed in: 8847

Remedial Action Soil Permit #: RAP120001 Site Name: NEW JERSEY CITY UNIVERSITY

Page Numbers: 173-214 Date Filed: 05/04/2012

Block: 21902 Lot(s): 3, 2, 14,13

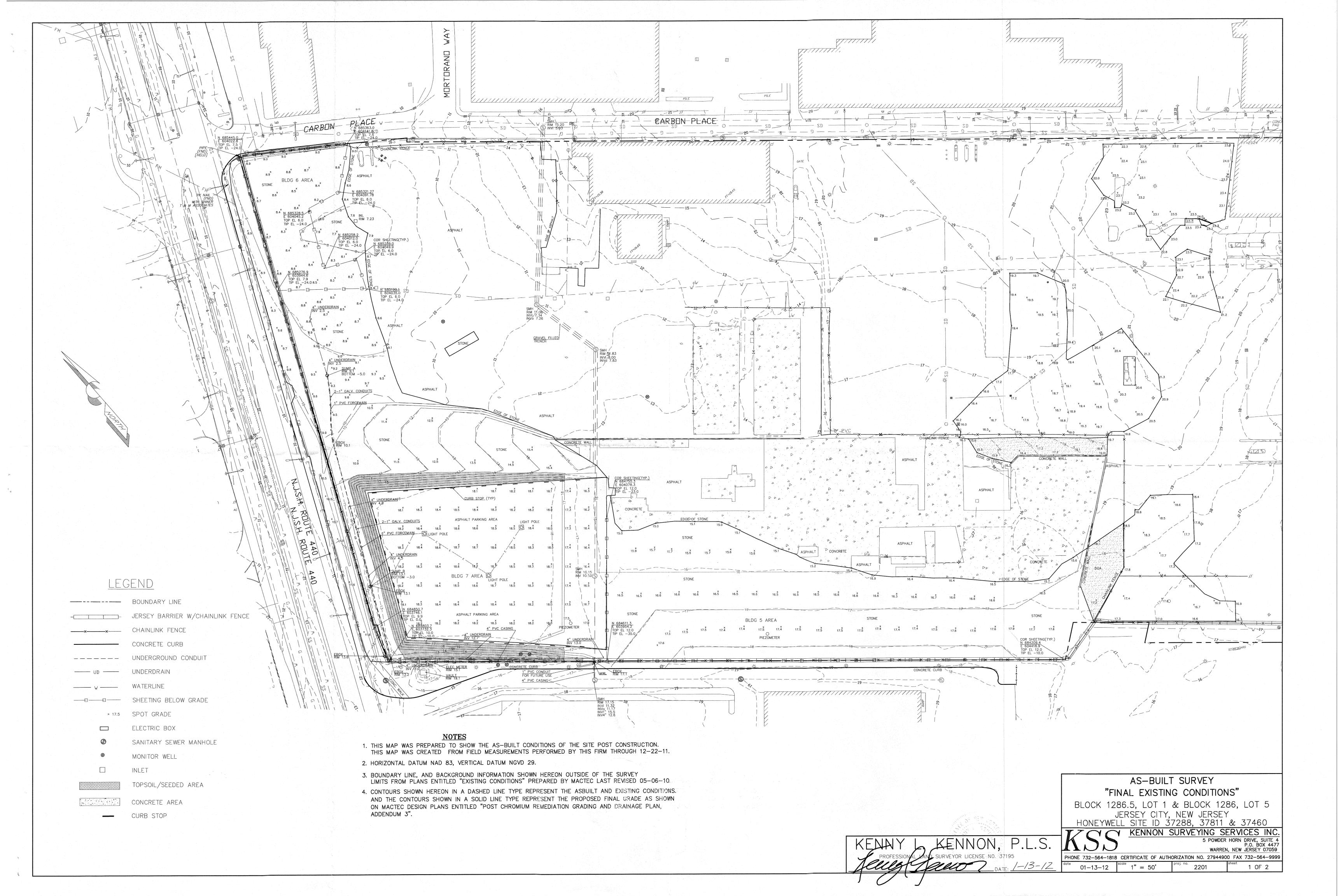
Remedial Action Soil Permit #: RAP120001 Site Name: NEW JERSEY CITY UNIVERSITY PI#: 031779

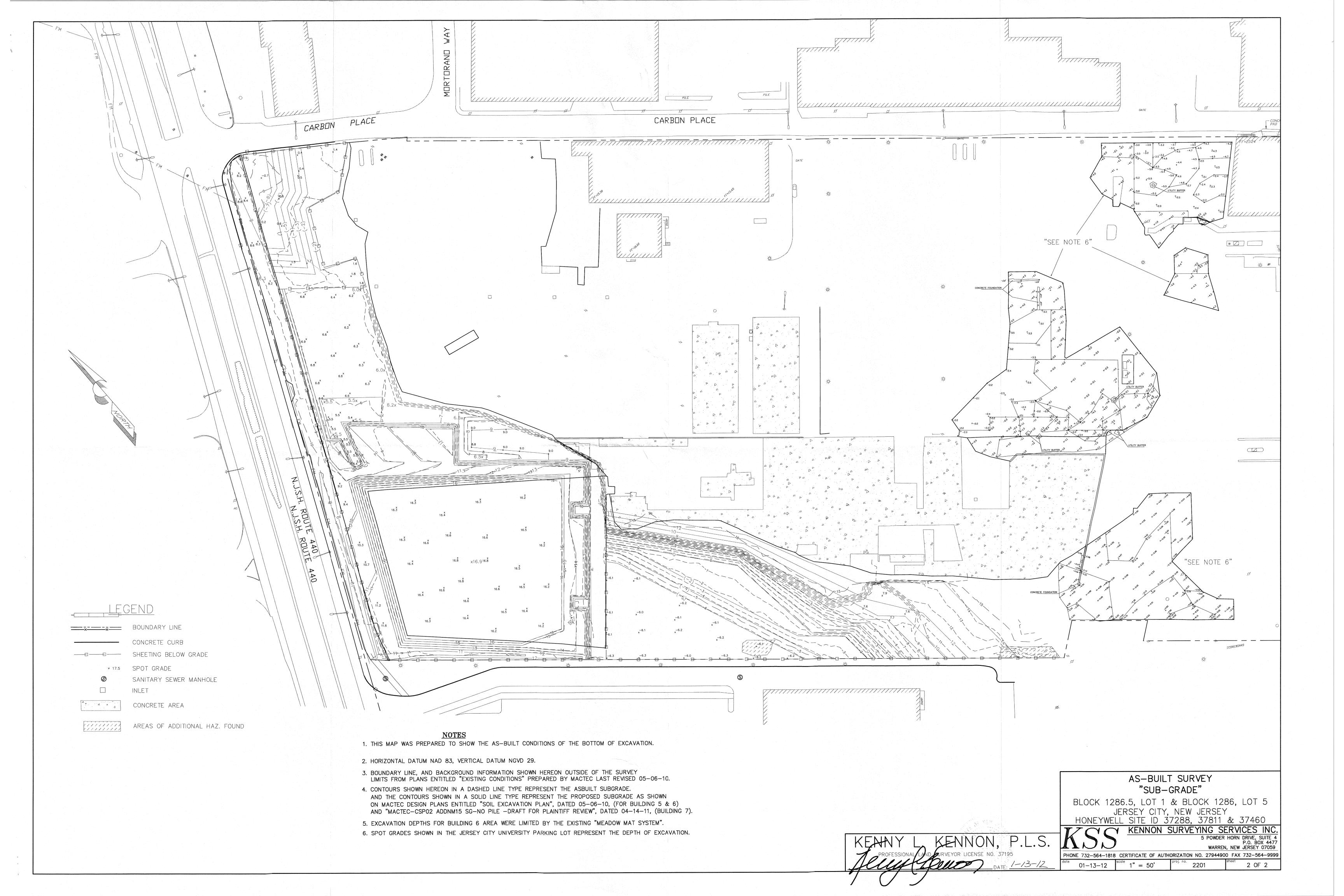
# APPENDIX B

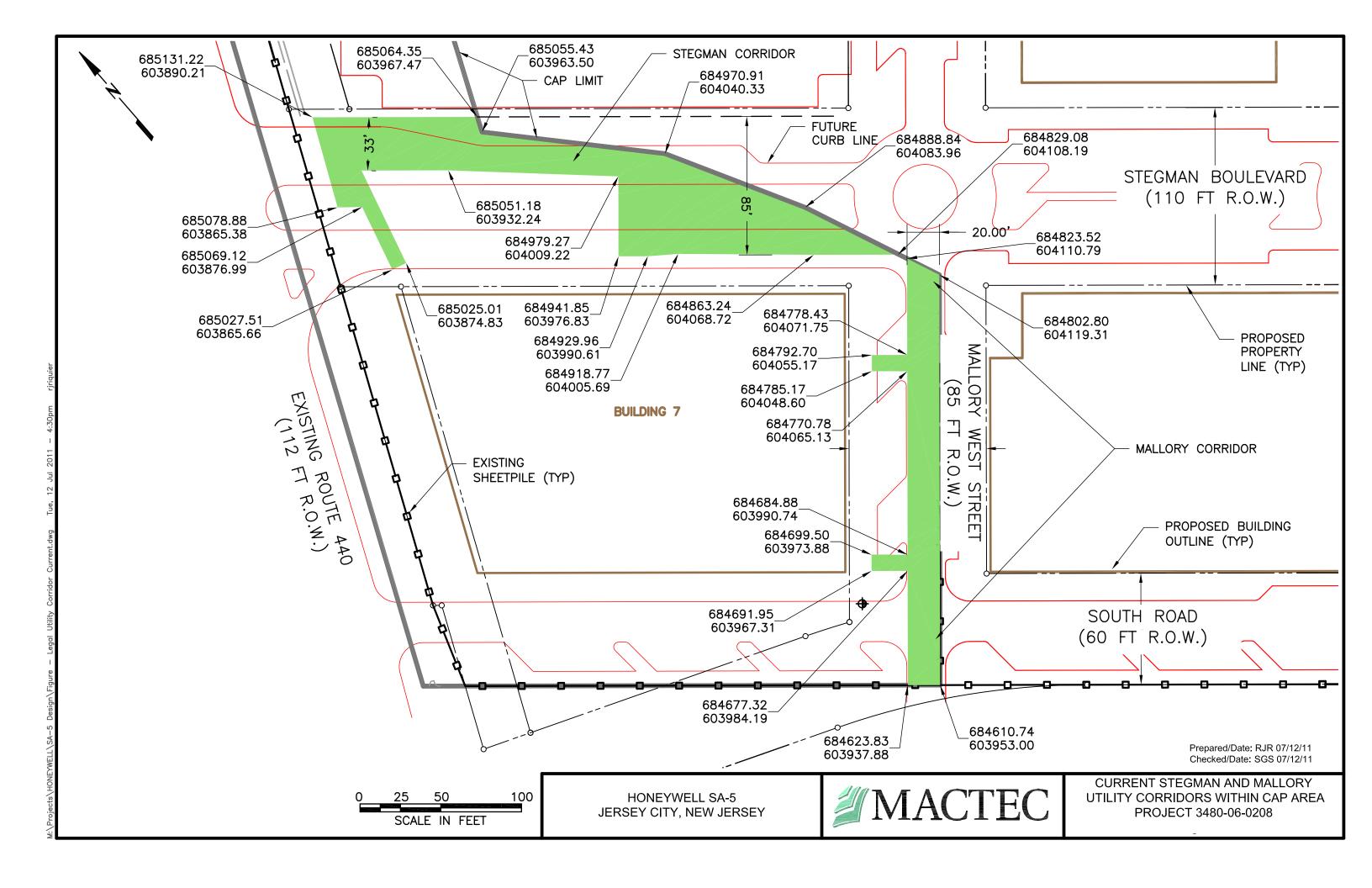
AS-BUILT DRAWINGS OF NJCU CHROMIUM REMEDIATION AND COMMERCIAL AOC REDEVELOPMENT

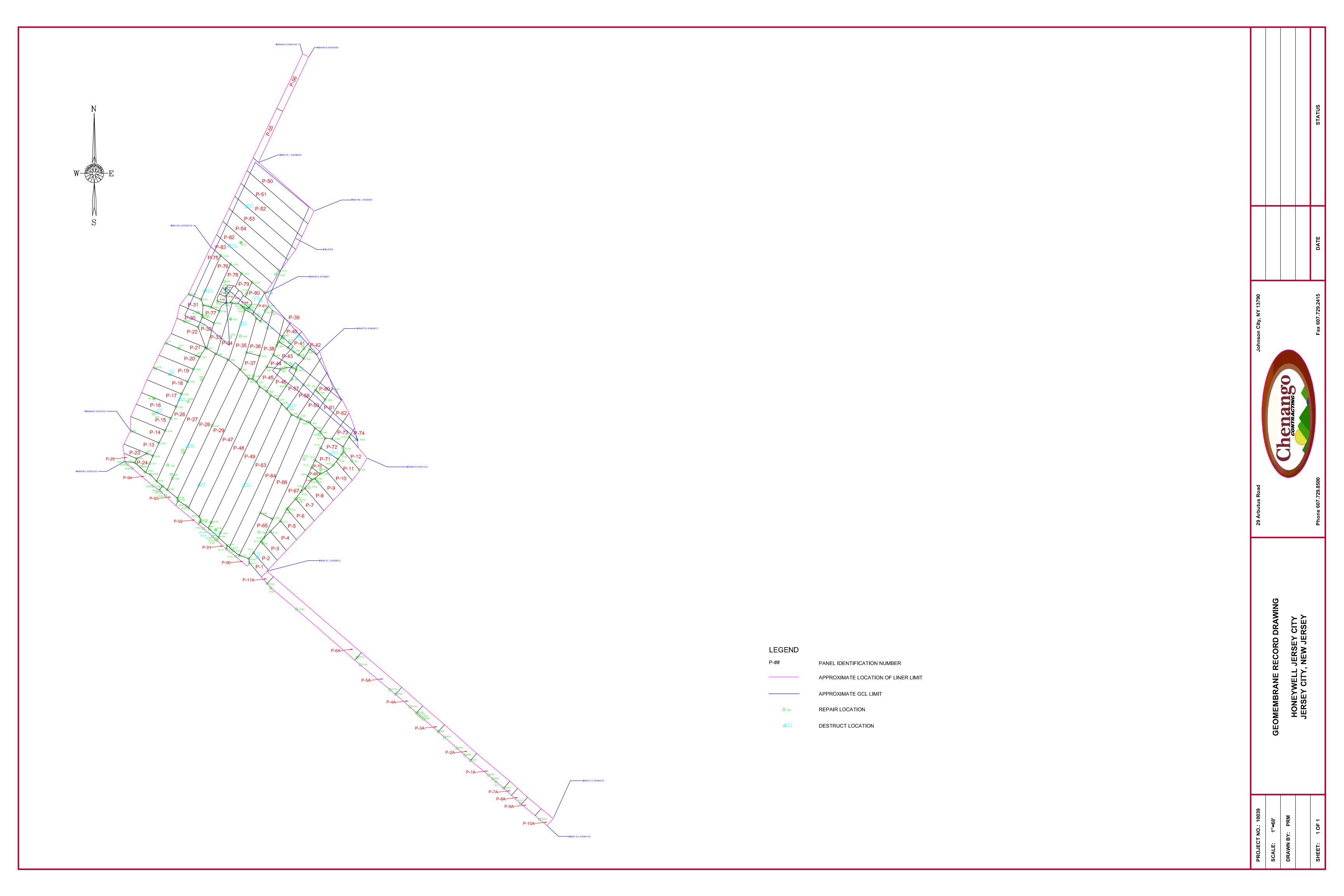
# **APPENDIX B-1**

# NJCU CHROMIUM REMEDY AS-BUILT FIGURES



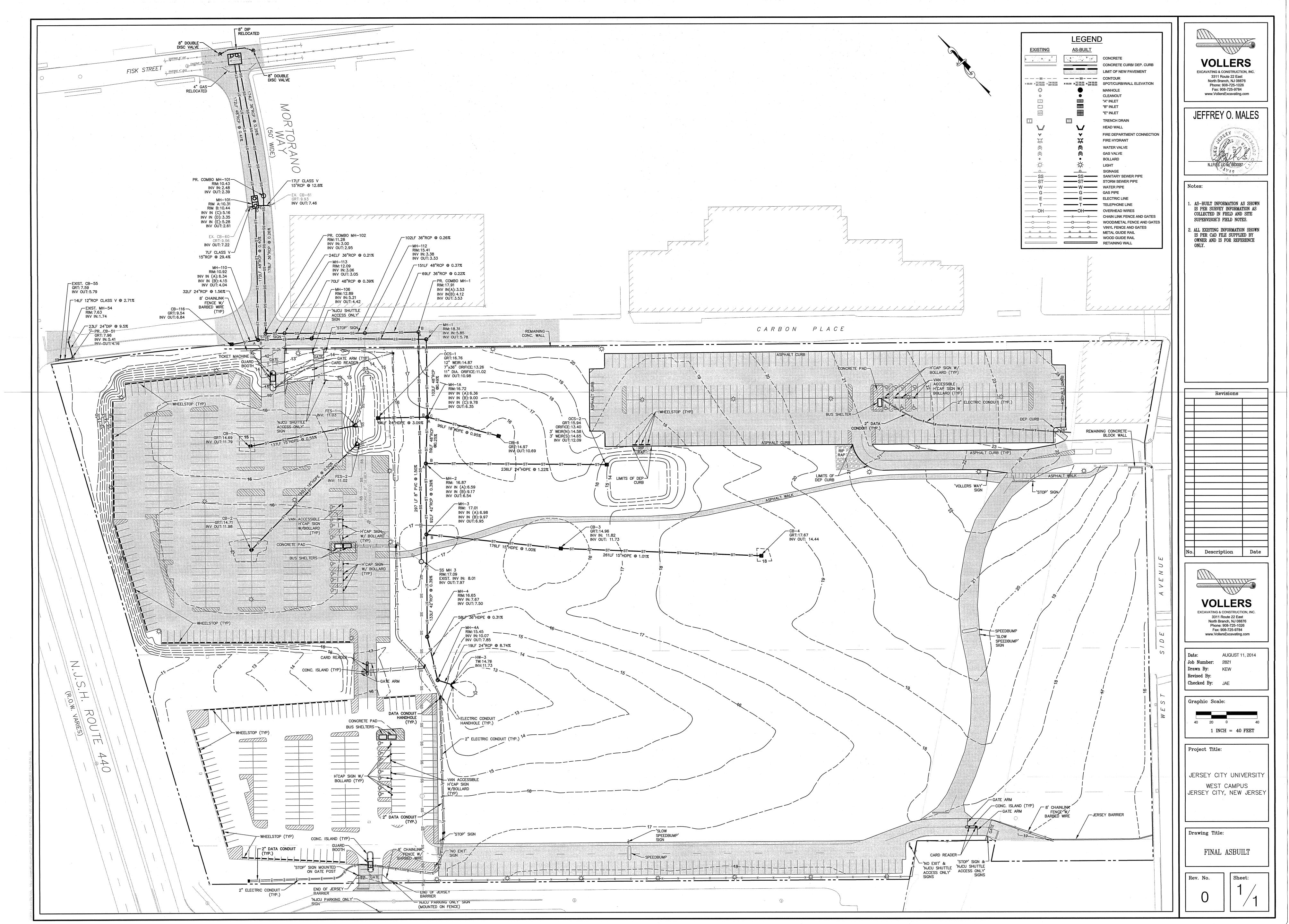






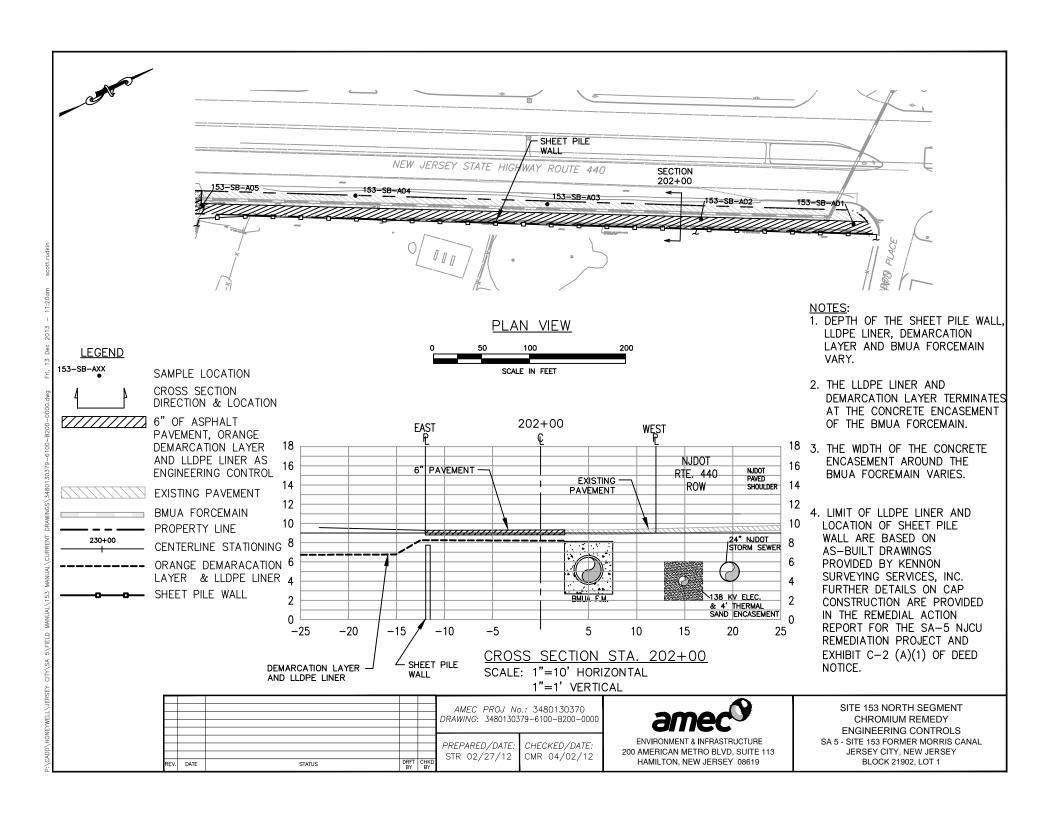
# **APPENDIX B-2**

# NJCU COMMERCIAL AOC REDEVELOPMENT AS-BUILT FIGURES



# APPENDIX B-3

# SITE 153 NORTH CHROMIUM REMEDY AS-BUILT FIGURES



# APPENDIX C

DEED NOTICE
NJCU COMMERCIAL AOC

# **DEED NOTICE**

IN ACCORDANCE WITH N.J.S.A. 58:10B-13, THIS DOCUMENT IS TO BE RECORDED IN THE SAME MANNER AS ARE DEEDS AND OTHER INTERESTS IN REAL PROPERTY.

Prepared by: <u>CAROL CARANASSI</u> [Signature]	HELITAGE
Carl Caracese	
Recorded by:	20120504010032560 1/41 05/04/2012 11:48:43 AM DEED Bk: 8847 Pg: 173 Pamela E. Gardner
[Signature, Officer of County Recording Office]	Hudson County, Register of Deeds Receipt No. 671410
[Print name below signature]	

# DEED NOTICE CONCERNING CONTROLS INSTALLED TO CONTAIN CHROMIUM CONTAMINATION UNDERLYING THE NJCU COMMERCIAL AOC

This Deed Notice is made as of the day of may, 2012, by New Jersey City University, whose post office address is 2039 Kennedy Boulevard, Jersey City, New Jersey 07305, together with his/her/its/their successors and assigns (collectively "Owner").

1. THE PROPERTY. New Jersey City University is the owner in fee simple of certain real property designated as Block 21902, Lots 14, 13, 2 and 3 (formerly Block 1286, Lots 5 & 6D; and Block 1286.5, Lots 1 & 2, respectively) on the tax map of the City of Jersey City, Hudson County, New Jersey; the New Jersey Department of Environmental Protection Program Interest Numbers (PI#s) for the contaminated site which includes this property are Hudson County Chromate Site No. 090 – PI#031779 [Block 21902, Lots 13 & 14] and Hudson County Chromate Site No 184 – PI#000015 [Block 21902, Lots 2 & 3], and the property is more particularly described in Exhibit A, which is attached hereto and made a part hereof (the "Property"). Part of the Property is known as the NJCU Commercial AOC pursuant to the Consent Decree Regarding Remediation of the New Jersey City University Redevelopment Area ("the Consent Decree") entered by the

United States District Court for the District of New Jersey on January 21, 2010 in *Riverkeeper v. Honeywell International Inc.*, D.N.J., Civ. No. 06-22 (Consolidated with Civ. No. 05-5955). The Consent Decree includes requirements regarding the transfer and use and of the NJCU Commercial AOC. To the extent that there is any conflict or inconsistency between the terms of this Deed Notice and the terms of the Consent Decree; the Consent Decree shall govern. To the extent that any action to be taken pursuant to this Deed Notice is in conflict with or inconsistent with the Consent Decree, the Consent Decree shall govern.

- 2. DEPARTMENT'S ASSIGNED BUREAU. The Bureau of Northern Case Management (BNCM) was the New Jersey Department of Environmental Protection program that was responsible for the oversight of the remediation of the Property. The matter was Case No Hudson County Chromate Site No 090 PI#031779 and Hudson County Chromate Site No. 184 PI#000015.
- SOIL AND GROUNDWATER CONTAMINATION. Honeywell International Inc. (Honeywell), a corporation in the State of New Jersey whose post office address is 101 Columbia Road, Morristown, New Jersey 07962, has remediated the NJCU Commercial AOC to address chromium-related soil and shallow groundwater contamination. A Remedial Action Work Plan was approved by the New Jersey Department of Environmental Protection on July 26, 2007 for the NJCU Commercial AOC. Remedial actions were further provided under the Consent Decree. Under both the Remedial Action Work Plan and the Consent Decree, soil contamination remains in the NJCU Commercial AOC which contains contaminants in concentrations that do not allow for the unrestricted use of the NJCU Commercial AOC. This soil and groundwater contamination is described, including the type, concentration and specific location of such contaminants, in Exhibit B, which is attached hereto and made a part hereof. As a result, there is a statutory requirement for this Deed Notice and engineering controls in accordance with N.J.S.A. 58:10B-13. Under the terms of the Consent Decree and this Deed Notice, Honeywell is responsible for monitoring and maintaining the soil and shallow groundwater remediation for the NJCU Commercial AOC in perpetuity or until such time as the NJCU Commercial AOC is further remediated to the level that would permit unrestricted use of the NJCU Commercial AOC.
- 4. CONSIDERATION. In accordance with the New Jersey Department of Environmental Protection's approval of the remedial action work plan for the remediation of the site which included the NJCU Commercial AOC, and in consideration of the terms and conditions of that approval, and other good and valuable considerations, Owner has agreed to subject the NJCU Commercial AOC to certain statutory and regulatory requirements which impose restrictions upon the use of the NJCU Commercial AOC, to restrict certain uses of the NJCU Commercial AOC, and to provide notice to subsequent owners, lessees and operators of the restrictions and the monitoring, maintenance, and biennial certification requirements outlined in this Deed Notice and required by law, as set forth herein.

- 5A. RESTRICTED AREAS. Due to the presence of these contaminants, the Owner has agreed, as part of the remedial action for the site, to restrict the use of the NJCU Commercial AOC (also known as the "Restricted Area"); a narrative description of these restrictions, along with the associated monitoring and maintenance activities and the biennial certification requirements are provided in Exhibit C, which is attached hereto and made a part hereof. The Owner has also agreed to maintain a list of these restrictions on site for inspection by governmental enforcement officials.
- 5B, ENGINEERING CONTROLS. Due to the presence and concentration of these contaminants, the Owner has also agreed, as part of the remedial action for the Property, to the placement of certain engineering controls on the NJCU Commercial AOC. A narrative description of these engineering controls, along with the associated monitoring and maintenance activities and the biennial certification requirements are provided in Exhibit C. Honeywell shall be responsible for monitoring and maintenance of engineering controls and biennial certification requirements specified in Paragraphs 7A&B.

# 6A. ALTERATIONS, IMPROVEMENTS, AND DISTURBANCES.

i. Except as provided in the Consent Decree and in Paragraph 6B, below, no person shall make, or allow to be made, any alteration, improvement, or disturbance in, to, or about the NJCU Commercial AOC which disturbs any engineering control at the NJCU Commercial AOC without first obtaining the express written consent of the Department of Environmental Protection. Nothing herein shall constitute a waiver of the obligation of any person to comply with all applicable laws and regulations including, without limitation, the applicable rules of the Occupational Safety and Health Administration. To request the consent of the Department of Environmental Protection, contact:

Department of Environmental Protection
Division of Remediation Management and Response
Bureau of Operation, Maintenance and Monitoring
Deed Notice Inspection Program
P.O. Box 413
401 E. State Street
Trenton, NJ 08625-0413

- ii. Notwithstanding subparagraph 6A.i., above, the Department of Environmental Protection's express written consent is not required for any alteration, improvement, or disturbance provided that the owner, lessee or operator:
  - (A) Takes such action in conformance with the Consent Decree;
  - (B) Notifies the Department of Environmental Protection of the activity by calling the DEP Hotline, at 1-877-WARN-DEP or 1-877-927-6337, within

twenty-four (24) hours after the beginning of each alteration, improvement, or disturbance;

- (C) Notifies Honeywell of the activity by calling 855-727-2658;
- (D)Restores any disturbance of an engineering control to pre-disturbance conditions within sixty (60) calendar days after the initiation of the alteration, improvement or disturbance;
- (E) Ensures that all applicable worker health and safety laws and regulations are followed during the alteration, improvement, or disturbance, and during the restoration;
- (F) Ensures that exposure to contamination in excess of the applicable remediation standards does not occur; and
- (G) Submits a written report, describing the alteration, improvement, or disturbance, to the Department of Environmental Protection within sixty (60) calendar days after the end of each alteration, improvement, or disturbance. The owner, lessee or operator shall include in the report the nature of the alteration, improvement, or disturbance, the dates and duration of the alteration, improvement, or disturbance, the name of key individuals and their affiliations conducting the alteration, improvement, or disturbance, a description of the notice the Owner gave to those persons prior to the disturbance, the amounts of soil generated for disposal, if any, the final disposition and any precautions taken to prevent exposure. The owner, lessee or operator shall submit the report to:

Department of Environmental Protection
Division of Remediation Management and Response
Bureau of Operation, Maintenance and Monitoring
Deed Notice Inspection Program
P.O. Box 413
401 E. State Street
Trenton, NJ 08625-0413

- 6B. EMERGENCIES. In the event of an emergency which presents, or may present, an unacceptable risk to the public health and safety, or to the environment, any person may temporarily breach any engineering control provided that that person complies with each of the following:
  - i. Immediately notifies the Department of Environmental Protection of the emergency, by calling the DEP Hotline at 1-877-WARNDEP or 1-877-927-6337;
    - ii. Immediately notifies Honeywell of the emergency by calling 855-727-2658;

- iii. Limits both the actual disturbance and the time needed for the disturbance to the minimum reasonably necessary to adequately respond to the emergency;
- iv. Implements all measures necessary to limit actual or potential, present or future risk of exposure to humans or the environment to the contamination;
- v. Notifies the Department of Environmental Protection when the emergency has ended by calling the DEP Hotline at I -877-WARNDEP or 1-877-927-6337;
- vi. Notifies Honeywell when the emergency has ended by calling 855-727-2658; and
- vii. Restores the engineering control to the pre-emergency conditions as soon as possible, and provides a written report to the Department of Environmental Protection of such emergency and restoration efforts within sixty (60) calendar days after completion of the restoration of the engineering control. The report must include all information pertinent to the emergency, potential discharges of contaminants, and restoration measures that were implemented, which, at a minimum, should specify: (a) the nature and likely cause of the emergency, (b) the potential discharges of or exposures to contaminants, if any, that may have occurred, (c) the measures that have been taken to mitigate the effects of the emergency on human health and the environment, (d) the measures completed or implemented to restore the engineering control, and (e) the changes to the engineering control or site operation and maintenance plan to prevent recurrence of such conditions in the future, The owner, lessee, or operator shall submit the report to:

Department of Environmental Protection
Division of Remediation Management and Response
Bureau of Operation, Maintenance and Monitoring
Deed Notice Inspection Program
P.O. Box 413
401 E. State Street
Trenton, NJ 08625-0413

7A. MONITORING AND MAINTENANCE OF DEED NOTICE, AND PROTECTIVENESS CERTIFICATION. The persons in any way responsible, pursuant to the Spill Compensation and Control Act, N.J.S.A. 58:10-23.11a et seq., for the hazardous substances that remain at the NJCU Commercial AOC, the persons responsible for conducting the remediation, the Owner, and the subsequent owners, lessees, and operators, shall monitor and maintain this Deed Notice, and certify to the Department on a biennial basis that the remedial action that includes this Deed Notice remains protective of the public health and safety and of the environment. The subsequent owners, lessees and operators have this obligation only during their ownership, tenancy, or operation. The specific obligations to monitor and maintain the Deed Notice shall include all of the following:

- i. Monitoring and maintaining this Deed Notice according to the requirements in Exhibit C, to ensure that the remedial action that includes the Deed Notice continues to be protective of the public health and safety and of the environment;
- ii. Conducting any additional remedial investigations and implement any additional remedial actions, that are necessary to correct, mitigate, or abate each problem related to the protectiveness of the remedial action for the NJCU Commercial AOC prior to the date that the Certification is due to the Department pursuant to iii, below, in order to ensure that the remedial action that includes this Deed Notice remains protective of the public health and safety and of the environment;
- iii. Certify to the Department of Environmental Protection as to the continued protectiveness of the remedial action that includes this Deed Notice, on a form provided by the Department and consistent with N.J.A.C. 7:26C-1.5, every two years on the anniversary of the date stamped on the Deed Notice that indicates when the Deed Notice was recorded.

7B. MONITORING AND MAINTENANCE OF ENGINEERING CONTROLS, AND PROTECTIVENESS CERTIFICATION. The persons in any way responsible, pursuant to the Spill Compensation and Control Act, N.J.S.A. 58:10-23.11a et seq., for the hazardous substances that remain at the NJCU Commercial AOC, the person responsible for conducting the remediation; and, the Owner, and the subsequent owners, lessees, and operators, shall maintain all engineering controls at the NJCU Commercial AOC and certify to the Department on a biennial basis that the remedial action of which each engineering control is a part remains protective of the public health and safety and of the environment. The subsequent owners, lessees and operators have this obligation only during their ownership, tenancy, or operation. The specific obligations to monitor and maintain the engineering controls shall include the following:

- i. Monitoring and maintaining each engineering control according to the requirements in Exhibit C, to ensure that the remedial action that includes the engineering control continues to be protective of the public health and safety and of the environment;
- ii. Conducting any additional remedial investigations and implement any additional remedial actions, that are necessary to correct, mitigate, or abate each problem related to the protectiveness of the remedial action for the NJCU Commercial AOC prior to the date that the certification is due to the Department pursuant to iii, below, in order to ensure that the remedial action that includes the engineering control remains protective of the public health and safety and of the environment;
- iii. Certify to the Department of Environmental Protection as to the continued protectiveness of the remedial action that includes the engineering control, on a form provided by the Department and consistent with N.J.A.C. 7:26C-1.5, every

two years on the anniversary of the date stamped on the Deed Notice that indicates when the Deed Notice was recorded.

8. ACCESS. The Owner and the subsequent owners, lessees and operators agree to allow the Department, its agents and representatives access to the NJCU Commercial AOC to inspect and evaluate the continued protectiveness of the remedial action that includes this Deed Notice and to conduct additional remediation to ensure the protection of the public health and safety and of the environment if persons responsible for monitoring the protectiveness of the remedial action, as described in Paragraph 7, above, fail to conduct such remediation pursuant to this Deed Notice as required by law. The Owner, and the subsequent owners and lessees, shall also cause all leases, subleases, grants, and other written transfers of an interest in the NJCU Commercial AOC to contain a provision expressly requiring that all holders thereof provide such access to the Department.

#### 9. NOTICES.

i. The Owner and the subsequent owners and lessees, shall cause all leases, grants, and other written transfers of an interest in the NJCU Commercial AOC to contain a provision expressly requiring all holders thereof to take the NJCU Commercial AOC subject to the restrictions contained herein and to comply with all, and not to violate any of the conditions of this Deed Notice. Nothing contained in this Paragraph shall be construed as limiting any obligation of any person to provide any notice required by any law, regulation, or order of any governmental authority.

- ii. Owner and all subsequent owners and lessees shall notify any person intending to conduct invasive work or excavate within the NJCU Commercial AOC, including, without limitation, tenants, employees of tenants, and contractors of the nature and location of contamination in the NJCU Commercial AOC, and, of the precautions necessary to minimize potential human exposure to contaminants.
- iii. The Owner and the subsequent owners shall provide written notice to the Department of Environmental. Protection at least thirty (30) calendar days before the effective date of any conveyance, grant, gift, or other transfer, in whole or in part, of the owner's interest in the NJCU Commercial AOC. Any such transfer must also be consistent with the terms of the Consent Decree.
- iv. The Owner and the subsequent owners shall provide written notice to the Department within thirty (30) calendar days following the owner's petition for or filing of any document initiating a rezoning of the NJCU Commercial AOC. The Owner and the subsequent owners shall submit the written notice to:

Department of Environmental Protection Division of Remediation Management and Response Bureau of Operation, Maintenance and Monitoring Deed Notice Inspection, Program P.O. Box 413 401 E. State Street Trenton, NJ 08625-0413.

# 10. ENFORCEMENT OF VIOLATIONS.

i. This Deed Notice itself is not intended to create any interest in real estate in favor of the Department of Environmental Protection, nor to create a lien against the Property, but merely is intended to provide notice of certain conditions and restrictions on the NJCU Commercial AOC and to reflect the regulatory and statutory obligations imposed as a conditional remedial action for this NJCU Commercial AOC.

ii. The restrictions provided herein may be enforceable by the Department against any person who violates this Deed Notice. To enforce violations of this Deed Notice, the Department may initiate one or more enforcement actions pursuant to N.J.S.A. 58:10-23.11u and require additional remediation and assess damages pursuant to N.J.S.A. 58:10-23.11g.

- 11. SEVERABILITY. If any court of competent jurisdiction determines that any provision of this Deed Notice requires modification, such provision shall be deemed to have been modified automatically to conform to such requirements. If a court of competent jurisdiction determines that any provision of this Deed Notice is invalid or unenforceable and the provision is of such a nature that it cannot be modified, the provision shall be deemed deleted from this instrument as if the provision had never been included herein. In either case, the remaining provisions of this Deed Notice shall remain in full force and effect.
- 12. SUCCESSORS AND ASSIGNS. This Deed Notice shall be binding upon Owner and upon Owner's successors and assigns, and subsequent owners, lessees and operators while each is an owner, lessee, or operator of the NJCU Commercial AOC.

# 13. MODIFICATION AND TERMINATION.

i. Any person may request in writing, at any time, that the Department modify this Deed Notice where performance of subsequent remedial actions, a change of conditions at the NJCU Commercial AOC, or the adoption of revised remediation standards suggest that modification of the Deed Notice would be appropriate.

ii. Any person may request in writing, at any time, that the Department terminate this Deed Notice because the conditions which triggered the need for this Deed Notice are no longer applicable.

iii. Any person seeking a modification or termination of this Deed Notice must also have such modification or termination approved by the United States District Court for the District of New Jersey pursuant to the Consent Decree until such time as the Consent Decree terminates with regard to the NJCU Commercial AOC pursuant to paragraph 147 of the Consent Decree.

- iv. This Deed Notice may be revised or terminated only upon filing of an instrument, executed by the Department, in the office of the Hudson County Clerk, New Jersey, expressly modifying or terminating this Deed Notice.
- 14A. EXHIBIT A. Exhibit A includes the following maps of the Property and the vicinity:
  - i. Exhibit A-1: Vicinity Map A map that identifies by name the roads, and other important geographical features in the vicinity of the NJCU Commercial AOC;
  - ii. Exhibit A-2: Metes and Bounds Description of NJCU Commercial AOC A metes and bounds description of the NJCU Commercial AOC, including reference to tax lot and block numbers for the NJCU Commercial AOC and a Tax Map;
  - iii. Exhibit A-3: NJCU Commercial AOC Map A scaled map of the NJCU Commercial AOC, scaled at one inch to 200 feet or less, which includes diagrams of major surface topographical features such as buildings, roads, and parking lots.
- 14B. EXHIBIT B. Exhibit B includes the following descriptions of the Restricted Areas:
  - i. Exhibit B-1: Restricted Area Map A map for the NJCU Commercial AOC that includes, as applicable:
    - (A) As-built diagrams of each engineering control, including caps, fences, slurry walls, ground water monitoring wells, and ground water pumping system;
    - (B) As-built diagrams of any buildings, roads, parking lots and other structures that function as engineering controls; and
    - (C) Designation of all soil and/or sediment sample locations within the restricted areas that exceed any soil or sediment standard that are keyed into one of the tables described in the following paragraph.
  - ii. Exhibit B-2: Restricted Area Data Table A table for NJCU Commercial AOC that includes:
    - (A) Sample location designation from Restricted Area map (Exhibit B-1);
    - (B) Sample elevation based upon mean sea level;
    - (C) Name and chemical abstract service registry number of each contaminant with a concentration that exceeds the unrestricted use standard;

- (D) The restricted and unrestricted use standards for each contaminant in the table; and
- (E) The remaining concentration of each contaminant at each sample location at each elevation (or if historic fill, include data from the Department's default concentrations at N.J.A.C. 7:26E-4.6, Table 4-2).
- 14C. EXHIBIT C. Exhibit C includes narrative descriptions of the institutional controls and engineering controls as follows:
  - i. Exhibit C-1: Deed Notice as Institutional Controls: Exhibit C-1 includes a narrative description of the restriction and obligations of this Deed Notice that are in addition to those described above, as follows:
    - (A) General Description of the Deed Notice:
    - (1) Description and estimated size of the NJCU Commercial AOC as described above;
    - (2) Description of the restrictions on the NJCU Commercial AOC by operation of this Deed Notice; and
      - (3) The objective of the restrictions.
    - (B) Description of the monitoring necessary to determine whether:
    - (1) Any disturbances of the soil in the Restricted Areas did not result in the unacceptable exposure to the soil contamination;
    - (2) There have been any land use changes subsequent to the filing of this Deed Notice or the most recent biennial certification, whichever is more recent;
    - (3) The current land use on the NJCU Commercial AOC is consistent with the restrictions in this Deed Notice;
    - (4) Any newly promulgated or modified requirements of applicable regulations or laws apply to the NJCU Commercial AOC; and
    - (5) Any new standards, regulations, or laws apply to the NJCU Commercial AOC that might necessitate additional sampling in order to evaluate the protectiveness of the remedial action which includes this Deed Notice, and conduct the necessary sampling.
    - (C) Description of the following items that will be included in the biennial certification:

- (1) A monitoring report that describes the specific activities, pursuant to (A) and (B), above, conducted in support of the biennial certification of the protectiveness of the remedial action that includes this Deed Notice;
- (2) Land use at the NJCU Commercial AOC is consistent with the restrictions in this Deed Notice; and
- (3) The remedial action that includes this Deed Notice and the Consent Decree continues to be protective of the public health and safety and of the environment.
- ii. Exhibit C-2 A through C. Exhibit C-2-A: Engineering Controls: Clean Fill and Soil Capping System: Exhibit C-2-B: Engineering Controls: Underground Containment Walls; Exhibit C-2-C: Engineering Controls: Shallow Groundwater Collection and Treatment System.

Exhibit C-2 (series A-C) includes a narrative description of the engineering controls as follows:

- (A) General Description of the engineering controls:
  - (1) Description of the engineering controls;
  - (2) The objective of the engineering controls; and
  - (3) How the engineering controls are intended to function.
- (B) Description of the operation and maintenance necessary to ensure that:
- (1) Periodic inspections of each engineering control are performed in order to determine its integrity, operability, and effectiveness;
- (2) Each engineering control continues as designed and intended to protect the public health and safety and the environment;
- (3) Each alteration, excavation or disturbance of any engineering control is timely and appropriately addressed to maintain the integrity of the engineering control;
- (4) The engineering controls are being inspected and maintained and its integrity remains so that the remedial action continues to be protective of the public health and safety and of the environment;
- (5) A record of the self-inspection dates, name of the inspector, results of the inspection and condition(s) of the engineering controls. Sampling, for example, may be necessary if it is not possible to visually evaluate the integrity/performance of the engineering controls; and

- (6) Any new standards, regulations, or laws apply to the NJCU Commercial AOC that might necessitate additional sampling in order to evaluate the protectiveness of the remedial action which includes this Deed Notice, and conduct the necessary sampling; and
- (C) Description of the following items that will be included in the biennial certification:
  - (1) A monitoring report that describes the specific activities, pursuant to (A) and (B), above, conducted in support of the biennial certification of the protectiveness of the remedial action that includes this Deed Node& and the Consent Decree;
    - (2) The engineering control continues to operate as designed; and
  - (3) The remedial action that includes the engineering control continues to be protective of the public health and safety and of the environment.

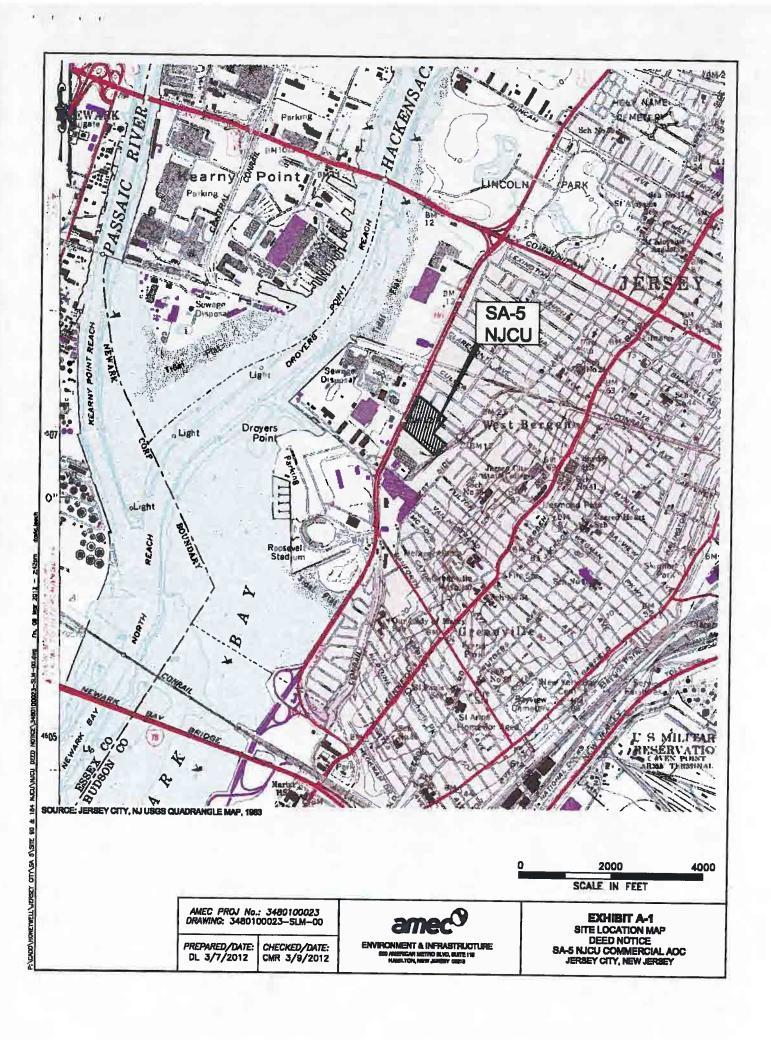
# **EXHIBIT A**

# A-1 Vicinity Map A-2 Metes and Bounds Description of NJCU Commercial AOC A-3 NJCU Commercial AOC Map

Block 21902, Lots 14, 13 and 2 (formerly Block 1286, Lots 5 and 6D; Block 1286.5, Lot 1) City of Jersey City, New Jersey

Exhibit Figure A-1 Vicinity Map consists of a road map for the vicinity of the NJCU Commercial AOC. Exhibit Figure A-2 consists of a tax map for the Property. Exhibit Figure A-3 NJCU Commercial AOC Map consists of a figure indicating major surface features and engineering controls for the NJCU Commercial AOC.

Exhibit Figure A-1 Site Vicinity Map



# A-2 Metes and Bounds Description of NJCU Commercial AOC Block 21902, Lots 14, 13 and 2 (formerly Block 1286, Lots 5 and 6D; Block 1286.5, Lot 1) City of Jersey City, New Jersey

The NJCU Commercial AOC is identified as a portion of Block 21902, Lots 2, 13 and 14, the property being presently owned by New Jersey City University. A copy of the current tax map showing the Property is included as Exhibit Figure A-2.

# Metes and Bounds Description of NJCU Commercial AOC:

All that certain lot, tract or parcel of land situate, lying and being in the City of Jersey City, in the County of Hudson and the State of New Jersey, and being a portion of Lots 2 and 5 in Block 1286, and a portion of Lot 1 in Block 1286.5, as shown on a map entitled "New Jersey City University, West Campus City of Jersey City, Hudson County, NJ" Boundary and Topographic Survey of Block 1286.5 Lots 1, 2 & 4A, Block 1286 Lots 5, 5B, 5C, 6D, Block 1287B Lot 7, Block 1287-2 Lot 5E, Block Unknown Lot 8 and Unknown Block and Lot", prepared by Langan Engineering & Environmental Services, Inc., dated February 21, 2007, and being more particularly bounded and described as follows, to wit:

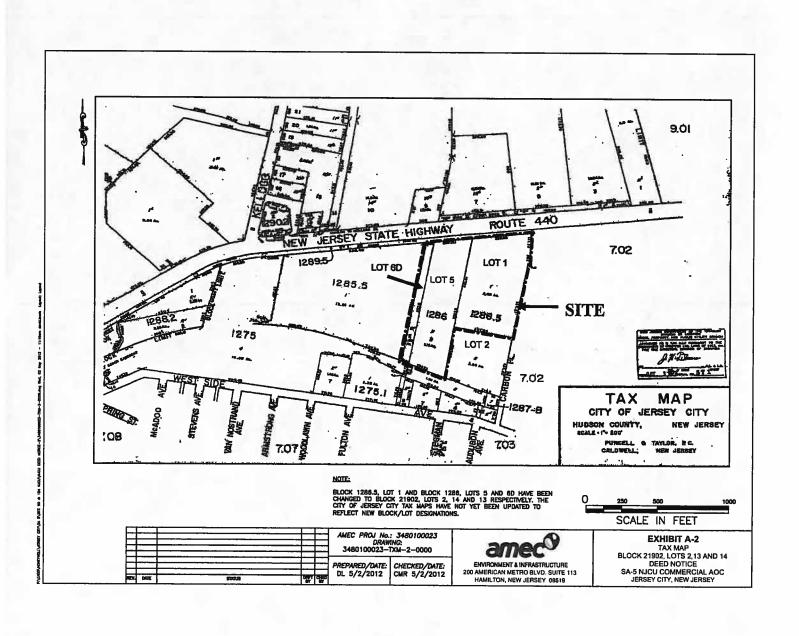
BEGINNING at the intersection of the Easterly line of Block 21902 Lot 1, (formerly Block 1289.5 Lot E), with the division line between Block 26101 Lot 1 (formerly Block 1285.05 Lot 1), and Block 21902 Lot 13 (formerly Block 1286 Lot 2) and running; thence –

Along the easterly line of Block 21902 Lot 1, the following three (3) courses:

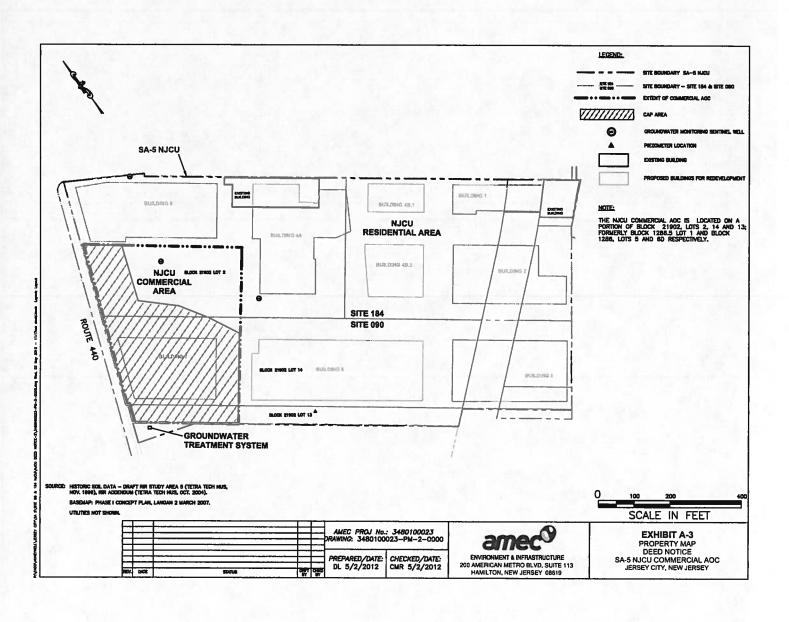
- 1. N 24° 45' 41" E, 52.05 feet, thence -
- 2. N 49° 07' 19" W, 5.39 feet, thence -
- 3. N 24° 48' 01" E, 466.43 feet, to the intersection of the same with the outside northerly edge of a sheet piling wall, as shown on a map entitled "As-Built Survey "Sub-Grade" Block 1286.5, Lot 1 & Block 1286, Lot 5, Jersey City, New Jersey, Honeywell Site ID 37288, 37811 & 37460", prepared by KSS Kennon Surveying Services Inc., dated January 13, 2012, thence —
- 4. S 49° 17' 03" E, 442.68 feet, running through the aforementioned Block 21902 Lot 2, along the said outside northerly edge and beyond, to the projected intersection of same with the northward projection of the easterly outside edge of another sheet pile wall as shown on the aforesaid As-Built Survey, thence –
- 5. S 40° 45' 18" W, 499.44 feet, running through said Lots 2, 14 and 13 in Block 21902, along said projection of the easterly outside sheet pile wall edge and beyond, along the outside easterly edge of said sheet pile wall, to the division line between Block 26101 Lot 1 (formerly Block 1285.05 Lot 1) and Block 21902 Lot 13 (formerly Block 1286 Lot 2), thence –
- 6. N 49° 07' 19" W, 294.74 feet along the aforesaid division line, to the Point and Place of BEGINNING.

CONTAINING: 185,047 square feet or 4.248 acres of land more or less.

### Exhibit Figure A-2 Tax Map



### Exhibit Figure A-3 NJCU Commercial AOC Property Map



1 , ,

#### EXHIBIT B

B-1A&B Restricted Area Maps
B-2 Restricted Area Data Table
Block 21902, Lots 14, 13 and 2
(formerly Block 1286, Lots 5 and 6D; Block 1286.5, Lot1)
City of Jersey City, New Jersey

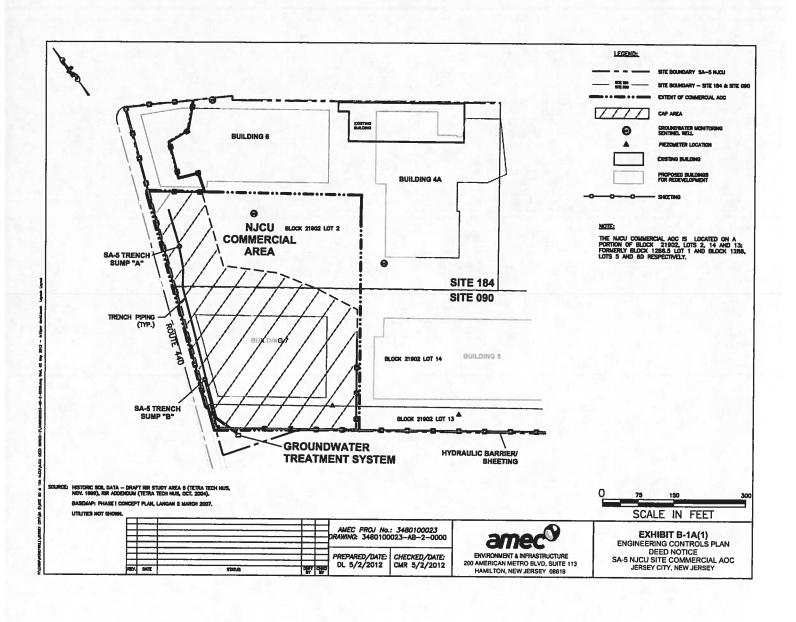
Exhibit B-1 Restricted Area Maps includes Exhibit Figure B-1A (Engineering Controls) and Exhibit Figure B-1B (Soil Sample Locations), Exhibit B-2 Restricted Area Data Table indicates soil samples locations with concentrations remaining above the NJDEP Soil Cleanup Criteria.

#### Restricted Area Map Notes:

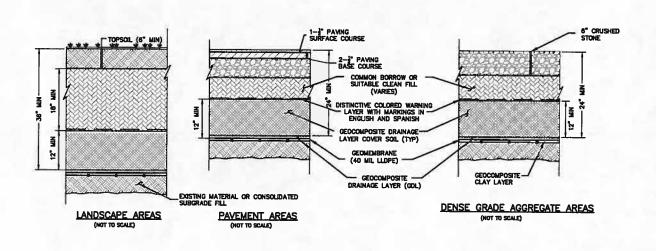
Figure B-1A indicates the engineering controls (cap). For soils with hexavalent chromium concentrations above 20 mg/kg, the engineering controls include a capping system consisting of impervious geo-membrane liner; geo-composite drainage layer; and clean soil cover with minimum 12 inches thickness in areas where buildings or pavement are proposed; and 36-inches thickness in areas where the planting of trees and bushes is proposed and a minimum 24-inches thickness in areas where other vegetation is proposed. Engineering controls also include clean fill placed in excavated areas. Figure B-1A also indicates engineering controls for shallow groundwater. The engineering controls include underground barrier walls and a system of wells, pumps and piping for the collection and treatment of shallow groundwater, if necessary, from the NJCU Commercial AOC. Shallow groundwater monitoring requirements are set forth in the Long Term Monitoring Plan.

Figure B-1B indicates soil sample locations with concentrations above the NJDEP Soil Cleanup Criteria. This soil contaminant of concern is hexavalent chromium above the NJDEP soil cleanup criteria of 20 mg/kg. Figure B-1B also indicates shallow groundwater sampling locations with concentrations above the NJDEP groundwater quality standard. The groundwater contaminant of concern is total chromium above the NJDEP criteria of 70µg/l.

# Exhibit Figure B-1A Exhibit B-1A(1): Engineering Controls Plan Exhibit B-1A(2): Engineering Controls Cap Cross Sections



4 . . .



SOURCE

HISTORIC SOIL DATA — DRAFT RIR STUDY AREA S (TETRA TECH MUS, NOV. 1995), RIR ADDENDUM (TETRA TECH MUS, OCT. 2004). BASEMAP DETAILS: PHASE I CONCEPT PLAN, LANGAN 2 MARCH 2007.


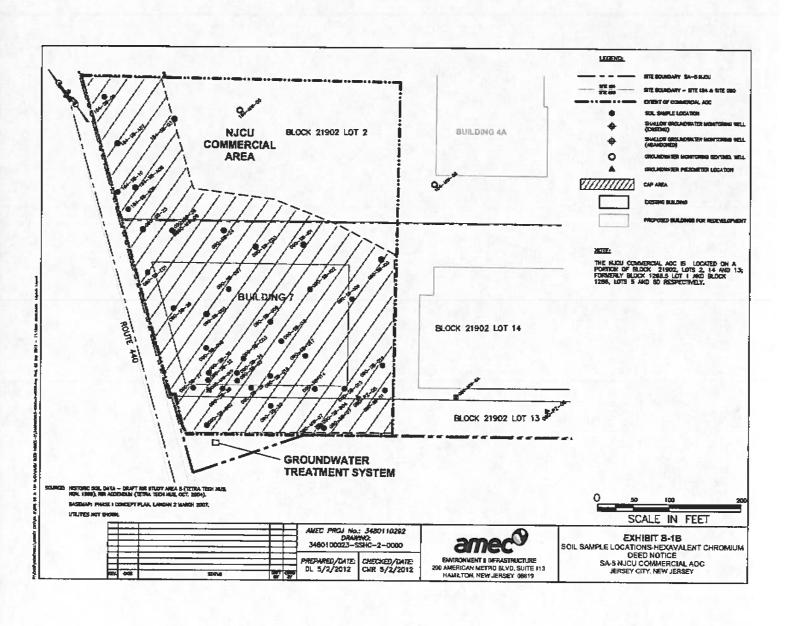




EXHIBIT B-1A(2)
ENGINEERING CONTROLS
CAP CROSS SECTIONS
DEED NOTICE
SA-5 NJCU SITE COMMERCIAL AOC
JERSEY CITY, NEW JERSEY

### Exhibit Figure B-1B Soil Sample Results - Hexavalent Chromium



### Exhibit B-2: Table B-2

## EXHIBIT B-2 RESTRICTED AREA DATA TABLE STUDY AREA 5 - NJCU PROPERTY COMMERCIAL ACC JERSEY CITY, NEW JERSEY

l accion ID	Field Sounds 10 <sup>(1)</sup>	Sample Elevation (feet above mean		Date	Chemical Abstract Service Registry	Concentration	NJDEP Unrestricted Use Standard
Location ID 090-SB-07	Field Sample ID <sup>(1)</sup> 090-SB-07-0507	sea level) 8.7	Parameter Name	Sampled	Number	(mg/kg)	(mg/kg) (2)
090-SB-07	090-SB-07-0709	6.7	HEXAVALENT CHROMIUM	03/10/03	18540-29-9	83.7	20
090-SB-07	090-SB-07-0911	4.7	HEXAVALENT CHROMIUM	03/10/03	18540-29-9	117	20
090-SB-07	090-SB-07-1113	2.7	HEXAVALENT CHROMIUM	03/10/03	18540-29-9	130	20
090-SB-07	090-SB-07-1315	0.7	HEXAVALENT CHROMIUM HEXAVALENT CHROMIUM	03/10/03	18540-29-9	198	20
090-SB-07	090-SB-07-1517	-1.3	HEXAVALENT CHROMIUM	03/10/03	18540-29-9 18540-29-9	249 159	20
090-SB-07	090-SB-07-1719	-3.3	HEXAVALENT CHROMIUM	03/10/03	18540-29-9	37.7	20
090-SB-07	090-SB-07-1921	-5.3	HEXAVALENT CHROMIUM	03/10/03	18540-29-9	29.4	20
090-SB-07	090-SB-07-2123	-7.3	HEXAVALENT CHROMIUM	03/10/03	18540-29-9	110	20
090-SB-07	090-SB-07-2325	-9.3	HEXAVALENT CHROMIUM	03/10/03	18540-29-9	37.7	20
090-SB-07	090-SB-07-2527	-11.3	HEXAVALENT CHROMIUM	03/10/03	18540-29-9	40	20
090-SB-07	090-SB-07-2729	-13.3	HEXAVALENT CHROMIUM	03/17/03	18540-29-9	64.8	20
090-SB-07	090-SB-07-3133	-17.3	HEXAVALENT CHROMIUM	03/17/03	18540-29-9	37.8	20
090-SB-07	090-SB-07-3537	-21.3	HEXAVALENT CHROMIUM	03/17/03	18540-29-9	35.4	20
090-SB-07	090-SB-07-3941	-25.3	HEXAVALENT CHROMIUM	03/17/03	18540-29-9	98.9	20
090-SB-07	090-SB-07-4749	-33.3	HEXAVALENT CHROMIUM	03/17/03	18540-29-9	1030	20
090-SB-07	090-SB-07-5557	-41.3	HEXAVALENT CHROMIUM	03/18/03	18540-29-9	1640	20
090-SB-07	090-SB-07-5557-D	-41.3	HEXAVALENT CHROMIUM	03/18/03	18540-29-9	1770	20
090-SB-07	090-SB-07-6163	-47.3	HEXAVALENT CHROMIUM	03/18/03	18540-29-9	288	20
090-SB-20	090-SB-20-0406	7.9	HEXAVALENT CHROMIUM	07/29/03	18540-29-9	87.4	20
090-SB-20	090-SB-20-0608	5.9	HEXAVALENT CHROMIUM	07/29/03	18540-29-9	6190	20
090-SB-20	090-SB-20-0810	3.9	HEXAVALENT CHROMIUM	07/29/03	18540-29-9	6140	20
090-SB-20	090-SB-20-1012	1.9	HEXAVALENT CHROMIUM	07/29/03	18540-29-9	869	20
090-SB-20	090-SB-20-1214	-0.1	HEXAVALENT CHROMIUM	07/29/03	18540-29-9	138	20
090-SB-20	090-SB-20-1416	-2.1	HEXAVALENT CHROMIUM	07/29/03	18540-29-9	123	20
090-SB-24	090-SB-24-0002	14.1	HEXAVALENT CHROMIUM	07/28/03	18540-29-9	73.8	20
090-SB-24	090-SB-24-0204	12.1	HEXAVALENT CHROMIUM	07/28/03	18540-29-9	27.9	20
090-SB-24	090-SB-24-1416	0.1	HEXAVALENT CHROMIUM	07/28/03	18540-29-9	21.4	20
090-SB-25	090-SB-25-0204	10.9	HEXAVALENT CHROMIUM	10/09/03	18540-29-9	29.1	20
090-SB-25	090-SB-25-0608	6.9	HEXAVALENT CHROMIUM	10/09/03	18540-29-9	6020	20
090-SB-25	090-SB-25-0608-D	6.9	HEXAVALENT CHROMIUM	10/09/03	18540-29-9	3180	20
090-SB-25	090-SB-25-0810	4.9	HEXAVALENT CHROMIUM	10/09/03	18540-29-9	8900	20
090-SB-25	090-SB-25-1012	2.9	HEXAVALENT CHROMIUM	10/09/03	18540-29-9	1850	20
090-SB-26	090-SB-26-0810	3.8	HEXAVALENT CHROMIUM	10/08/03	18540-29-9	41.9	20
090-SB-26	090-SB-26-1012	1.8	HEXAVALENT CHROMIUM	10/08/03	18540-29-9	2000	20
090-SB-26	090-SB-26-1416	-2.2	HEXAVALENT CHROMIUM	10/08/03	18540-29-9	24.6	20
090-SB-27	090-SB-27-0204	11.5	HEXAVALENT CHROMIUM	10/08/03	18540-29-9	291	20
090-SB-27	090-SB-27-0406	9.5	HEXAVALENT CHROMIUM	10/08/03	18540-29-9	204	20
090-SB-27	090-SB-27-0608	7.5	HEXAVALENT CHROMIUM	10/08/03	18540-29-9	7480	20
090-SB-27	090-SB-27-0810	5.5	HEXAVALENT CHROMIUM	10/08/03	18540-29-9	7890	20
090-SB-27	090-SB-27-1012	3.5	HEXAVALENT CHROMIUM	10/08/03	18540-29-9	4970	20
090-SB-27	090-SB-27-1214	1.5	HEXAVALENT CHROMIUM	10/08/03	18540-29-9	3550	20
090-SB-27	090-SB-27-1214-D	1.5	HEXAVALENT CHROMIUM	10/08/03	18540-29-9	4120	20
090-SB-27	090-SB-27-1618	-2.5	HEXAVALENT CHROMIUM	10/08/03	18540-29-9	220	20
090-SB-27	090-SB-27-1820	-4.5	HEXAVALENT CHROMIUM	10/08/03	18540-29-9	80.8	20
090-SB-28	090-SB-28-0002	14	HEXAVALENT CHROMIUM	10/08/03	18540-29-9	151	20
090-SB-28	090-SB-28-0406	10	HEXAVALENT CHROMIUM	10/08/03	18540-29-9	40.6	20
090-SB-28	090-SB-28-0608	8	HEXAVALENT CHROMIUM	10/08/03	18540-29-9	28.8	20
090-SB-28	090-SB-28-0810	6	HEXAVALENT CHROMIUM	10/08/03	18540-29-9	1340	20
090-SB-28	090-SB-28-1012	4	HEXAVALENT CHROMIUM	10/08/03	18540-29-9	6060	20
090-SB-28	090-SB-28-1416	0	HEXAVALENT CHROMIUM	10/08/03	18540-29-9	212	20
090-SB-28	090-SB-28-1618	-2	HEXAVALENT CHROMIUM	10/08/03	18540-29-9	36.7	20
090-SB-28	090-SB-28-1820	-4	HEXAVALENT CHROMIUM	10/08/03	18540-29-9	61	20
090-SB-28	090-SB-28-1820-D	-4	HEXAVALENT CHROMIUM	10/08/03	18540-29-9	63.7	20
090-SB-29	090-SB-29-0002	13.8	HEXAVALENT CHROMIUM	10/08/03	18540-29-9	265	20

# EXHIBIT B-2 RESTRICTED AREA DATA TABLE STUDY AREA 5 - NJCU PROPERTY COMMERCIAL AOC JERSEY CITY, NEW JERSEY

Location ID	Field Sample ID <sup>(1)</sup>	Sample Elevation (feet above mean		Date	Chemical Abstract Service Registry	Concentration	NJDEP Unrestricted Use Standard
090-SB-29	090-SB-29-0204	sea level) 11.8	Parameter Name HEXAVALENT CHROMIUM	10/08/03	Number 18540-29-9	(mg/kg)	(mg/kg) (2)
090-SB-29	090-SB-29-0406	9.8	HEXAVALENT CHROMIUM	10/08/03		24.5	20
090-SB-29	090-SB-29-0810	5.8	HEXAVALENT CHROMIUM	10/08/03	18540-29-9 18540-29-9	30.6 873	20
090-SB-29	090-SB-29-1012	3.8	HEXAVALENT CHROMIUM	10/08/03	18540-29-9	435	20
090-SB-29	090-SB-29-1214	1.8	HEXAVALENT CHROMIUM	10/08/03	18540-29-9	22.2	20
090-SB-29	090-SB-29-1416	-0.2	HEXAVALENT CHROMIUM	10/08/03	18540-29-9	44.1	20
090-SB-29	090-SB-29-1820	-4.2	HEXAVALENT CHROMIUM	10/08/03	18540-29-9	35	20
090-SB-32	090-SB-32-0002	13.9	HEXAVALENT CHROMIUM	10/13/03	18540-29-9	115	20
090-SB-32	090-SB-32-0204	11.9	HEXAVALENT CHROMIUM	10/13/03	18540-29-9	159	20
090-SB-32	090-SB-32-0406	9.9	HEXAVALENT CHROMIUM	10/13/03	18540-29-9	162	20
090-SB-32	090-SB-32-0608	7.9	HEXAVALENT CHROMIUM	10/13/03	18540-29-9	88.7	20
090-SB-32	090-SB-32-0810	5.9	HEXAVALENT CHROMIUM	10/13/03	18540-29-9	68.2	20
090-SB-32	090-SB-32-1012	3.9	HEXAVALENT CHROMIUM	10/13/03	18540-29-9	2370	20
090-SB-32	090-SB-32-1214	1.9	HEXAVALENT CHROMIUM	10/13/03	18540-29-9	560	20
090-SB-32	090-SB-32-1618	-2.1	HEXAVALENT CHROMIUM	10/13/03	18540-29-9	34.9	20
090-SB-32	090-SB-32-1820	-4.1	HEXAVALENT CHROMIUM	10/13/03	18540-29-9	79.9	20
090-SB-33	090-SB-33-0002	13.8	HEXAVALENT CHROMIUM	10/13/03	18540-29-9	115	20
090-SB-33	090-SB-33-0204	11.8	HEXAVALENT CHROMIUM	10/13/03	18540-29-9	20.3	20
090-SB-33	090-SB-33-0204-D	11.8	HEXAVALENT CHROMIUM	10/13/03	18540-29-9	20.2	20
090-SB-33	090-SB-33-0608	7.8	HEXAVALENT CHROMIUM	10/13/03	18540-29-9	24.6	20
090-SB-33	090-SB-33-1012	3.8	HEXAVALENT CHROMIUM	10/13/03	18540-29-9	4190	20
090-SB-33	090-SB-33-1214	1.8	HEXAVALENT CHROMIUM	10/13/03	18540-29-9	1220	20
090-SB-33	090-SB-33-1820	-4.2	HEXAVALENT CHROMIUM	10/13/03	18540-29-9	40.7	20
090-SB-34	090-SB-34-0002	13.6	HEXAVALENT CHROMIUM	10/13/03	18540-29-9	131	20
090-SB-34	090-SB-34-0608	7.6	HEXAVALENT CHROMIUM	10/13/03	18540-29-9	23.1	20
090-SB-34	090-SB-34-0810	5.6	HEXAVALENT CHROMIUM	10/13/03	18540-29-9	1490	20
090-SB-34	090-SB-34-1012	3.6	HEXAVALENT CHROMIUM	10/13/03	18540-29-9	26.5	20
090-SB-34	090-SB-34-1214	1.6	HEXAVALENT CHROMIUM	10/13/03	18540-29-9	326	20
090-SB-34	090-SB-34-1416	-0.4	HEXAVALENT CHROMIUM	10/13/03	18540-29-9	123	20
090-SB-34	090-SB-34-1618	-2.4	HEXAVALENT CHROMIUM	10/13/03	18540-29-9	93.9	20
090-SB-35 090-SB-35	090-SB-35-0002 090-SB-35-0204	13.8	HEXAVALENT CHROMIUM	10/13/03	18540-29-9	379	20
090-SB-35	090-SB-35-0608	11.8	HEXAVALENT CHROMIUM	10/13/03	18540-29-9	71.9	20
090-SB-35	090-SB-35-0810	7.8 5.8	HEXAVALENT CHROMIUM	10/13/03	18540-29-9	36.1	20
090-SB-35	090-SB-35-1012	3.8	HEXAVALENT CHROMIUM HEXAVALENT CHROMIUM	10/13/03	18540-29-9	34.1	20
090-SB-35	090-SB-35-1416	-0.2	HEXAVALENT CHROMIUM	10/13/03	18540-29-9	1590	20
090-SB-35	090-SB-35-1618	-0.2	HEXAVALENT CHROMIUM	10/13/03	18540-29-9	34.1	20
090-SB-35	090-SB-35-1820	-4.2	HEXAVALENT CHROMIUM	10/13/03	18540-29-9 18540-29-9	75.8 70.9	20
090-SB-36	090-SB-36-0204	11.6	HEXAVALENT CHROMIUM	10/21/03	18540-29-9	88.2	
090-SB-36	090-SB-36-0810	5.6	HEXAVALENT CHROMIUM	10/21/03	18540-29-9	777	20
090-SB-36	090-SB-36-1012	3.6	HEXAVALENT CHROMIUM	10/21/03	18540-29-9	1490	20
090-SB-B02	090-SB-B02-0002	15.4	HEXAVALENT CHROMIUM	05/13/97	18540-29-9	644	20
090-SB-B02	090-SB-B02-0204	13.4	HEXAVALENT CHROMIUM	05/13/97	18540-29-9	834	20
090-SB-B02	090-SB-B02-0406	11.4	HEXAVALENT CHROMIUM	05/13/97	18540-29-9	6300	20
090-SB-B02	090-SB-B02-0406-D	11.4	HEXAVALENT CHROMIUM	05/13/97	18540-29-9	6360	20
090-SB-B02	090-SB-B02-0810	7.4	HEXAVALENT CHROMIUM	05/13/97	18540-29-9	146	20
090-SB-B02	090-SB-B02-1012	5.4	HEXAVALENT CHROMIUM	05/13/97	18540-29-9	1050	20
090-SB-B02	090-SB-B02-1416	1.4	HEXAVALENT CHROMIUM	05/13/97	18540-29-9	195	20
090-SB-B02	090-SB-B02-1618	-0.6	HEXAVALENT CHROMIUM	05/13/97	18540-29-9	159	20
090-SB-B02	090-SB-B02-1820	-2.6	HEXAVALENT CHROMIUM	05/13/97	18540-29-9	53.1	20
090-SB-B04	090-SB-B04-0002	15.2	HEXAVALENT CHROMIUM	05/13/97	18540-29-9	429	20
090-SB-B04	090-SB-B04-0204	13.2	HEXAVALENT CHROMIUM	05/13/97	18540-29-9	7390	20
090-SB-B04	090-SB-B04-0406	11.2	HEXAVALENT CHROMIUM	05/13/97	18540-29-9	298	20
090-SB-B04	090-SB-B04-0608	9.2	HEXAVALENT CHROMIUM	05/13/97	18540-29-9	68.1	20
090-SB-B04	090-SB-B04-0810	7.2	HEXAVALENT CHROMIUM	05/13/97	18540-29-9	119	20

# EXHIBIT B-2 RESTRICTED AREA DATA TABLE STUDY AREA 5 - NJCU PROPERTY COMMERCIAL AOC JERSEY CITY, NEW JERSEY

Location ID	Field Sample ID <sup>(1)</sup>	Sample Elevation (feet above mean		Date	Chemical Abstract Service Registry	Concentration	NJDEP Unrestricted Use Standard
090-SB-B04	090-SB-B04-1012	sea level)	Parameter Name HEXAVALENT CHROMIUM	<b>Sampled</b> 05/13/97	Number	(mg/kg)	(mg/kg) (2)
090-SB-C03	090-SB-C03-0002	13.6			18540-29-9	150	20
090-SB-C03			HEXAVALENT CHROMIUM	05/12/97	18540-29-9	34.7	20
090-SB-C03	090-SB-C03-0810 090-SB-C03-1012	5.6	HEXAVALENT CHROMIUM	05/12/97	18540-29-9	50.3	20
090-SB-C03	090-SB-C03-1416	3.6 -0.4	HEXAVALENT CHROMIUM	05/12/97	18540-29-9	3870	20
090-SB-D02	090-SB-D02-0002	13.8	HEXAVALENT CHROMIUM	05/12/97	18540-29-9	71.4	20
090-SB-D02	090-SB-D02-1214	1.8	HEXAVALENT CHROMIUM	05/12/97	18540-29-9	43.1	20
090-SB-E01	090-SB-E01-0002		HEXAVALENT CHROMIUM	05/12/97	18540-29-9	83.1	20
090-SB-E01	090-SB-E01-0002	11.8 7.8	HEXAVALENT CHROMIUM	05/12/97	18540-29-9	226	20
090-SB-E01	090-SB-E01-0810	3.8	HEXAVALENT CHROMIUM	05/12/97	18540-29-9	6250	20
090-SB-E01	090-SB-E01-1012	1.8	HEXAVALENT CHROMIUM	05/12/97	18540-29-9	8210	20
090-SB-E01	090-SB-E01-1012	-0.2	HEXAVALENT CHROMIUM	05/12/97	18540-29-9	5020	20
			HEXAVALENT CHROMIUM	05/12/97	18540-29-9	694	20
090-SB-E03	090-SB-E03-0002 090-SB-E03-0204	7.4	HEXAVALENT CHROMIUM	05/12/97	18540-29-9	108	20
090-SB-E03	090-SB-E03-0810	5.4	HEXAVALENT CHROMIUM	05/12/97	18540-29-9	27	20
090-SB-E03	090-SB-E03-0810	-0.6 -0.4	HEXAVALENT CHROMIUM	05/12/97	18540-29-9	116	20
090-SB-I01	090-SB-I1-1618	-0.4	HEXAVALENT CHROMIUM	01/31/03	18540-29-9	25.1	20
			HEXAVALENT CHROMIUM	02/25/03	18540-29-9	50.3	20
090-SB-I02 090-SB-I02	090-SB-I02-0002 090-SB-I02-0406	14	HEXAVALENT CHROMIUM	10/07/03	18540-29-9	51.5	20
090-SB-I02		10	HEXAVALENT CHROMIUM	10/07/03	18540-29-9	21.4	20
090-SB-102	090-SB-I02-0810	6	HEXAVALENT CHROMIUM	10/07/03	18540-29-9	11500	20
090-SB-102	090-SB-102-1012	4	HEXAVALENT CHROMIUM	10/07/03	18540-29-9	9780	20
090-SB-I02	090-SB-I02-1214 090-SB-I02-1416	2	HEXAVALENT CHROMIUM	10/07/03	18540-29-9	35.9	20
090-SB-102	090-SB-I02-1416	0 -4	HEXAVALENT CHROMIUM	10/07/03	18540-29-9	113	20
090-SB-I02	090-SB-I3-0204		HEXAVALENT CHROMIUM	10/07/03	18540-29-9	111	20
		11.8	HEXAVALENT CHROMIUM	02/27/03	18540-29-9	27.4	20
090-SB-I11 090-SB-I11	090-SB-I11-0204	12.2	HEXAVALENT CHROMIUM	10/07/03	18540-29-9	20.3	20
090-SB-I11	090-SB-I11-1416	0.2	HEXAVALENT CHROMIUM	10/07/03	18540-29-9	152	20
090-SB-I11	090-SB-I11-1618 090-SB-I11-1820	-1.8 -3.8	HEXAVALENT CHROMIUM	10/07/03	18540-29-9	99.3	20
			HEXAVALENT CHROMIUM	10/07/03	18540-29-9	108	20
090-SB-I14 090-SB-I14	090-SB-114-0002	14.2	HEXAVALENT CHROMIUM	10/20/03	18540-29-9	43.5	20
090-SB-I14	090-SB-I14-0204	12.2	HEXAVALENT CHROMIUM	10/20/03	18540-29-9	57.4	20
090-SB-114	090-SB-I14-0406 090-SB-I14-0608	10.2 8.2	HEXAVALENT CHROMIUM	10/20/03	18540-29-9	105	20
090-SB-I14	090-SB-I14-0810	6.2	HEXAVALENT CHROMIUM	10/20/03	18540-29-9	28400	20
090-SB-I14	090-SB-I14-1012	4.2	HEXAVALENT CHROMIUM HEXAVALENT CHROMIUM	10/20/03	18540-29-9	20100	20
090-SB-I14	090-SB-I14-1214	2.2		10/20/03	18540-29-9	201	20
090-SB-I14	090-SB-I14-1416	0.2	HEXAVALENT CHROMIUM HEXAVALENT CHROMIUM	10/20/03 10/20/03	18540-29-9	127	20
090-SB-I14	090-SB-I14-1618	-1.8	HEXAVALENT CHROMIUM	10/20/03	18540-29-9 18540-29-9	64.7 206	20
090-SB-I14	090-SB-I14-1820	-3.8	HEXAVALENT CHROMIUM	10/20/03			20
090-SB-I15	090-SB-I15-0002	13.8	HEXAVALENT CHROMIUM	10/20/03	18540-29-9	214	20
090-SB-I15	090-SB-I15-0608	7.8	HEXAVALENT CHROMIUM	10/20/03	18540-29-9	48.3	20
090-SB-I15	090-SB-I15-0810	5.8	HEXAVALENT CHROMIUM	10/20/03	18540-29-9 18540-29-9	20.3 9710	20
090-SB-I15	090-SB-115-1012	3.8	HEXAVALENT CHROMIUM	10/20/03	18540-29-9	1370	20
090-SB-007	090-SB-007-1012	1.8	HEXAVALENT CHROMIUM	06/12/98	18540-29-9	4300	
090-SB-007	090-SB-007-1012-D	1.8	HEXAVALENT CHROMIUM	06/12/98	18540-29-9	4300	20
090-SB-008	090-SB-008-0810	6	HEXAVALENT CHROMIUM	06/12/98	18540-29-9	7450	20
090-SB-008	090-SB-008-0810-D	6	HEXAVALENT CHROMIUM	06/12/98	18540-29-9	6990	20
090-SB-009	090-SB-009-0810	6	HEXAVALENT CHROMIUM	06/12/98	18540-29-9	37.9	20
090-SB-015	090-SB-015-0002	11.9	HEXAVALENT CHROMIUM	06/12/98			
090-SB-015	090-SB-015-0608	5.9	HEXAVALENT CHROMIUM	06/12/98	18540-29-9 18540-29-9	82.1	20
090-SB-015	090-SB-015-0810	3.9	HEXAVALENT CHROMIUM	06/12/98	18540-29-9	3630 1870	20
090-SB-016	090-SB-016-0002	11.9	HEXAVALENT CHROMIUM	06/12/98	18540-29-9		20
090-SB-016	090-SB-016-0608	5.9	HEXAVALENT CHROMIUM	06/12/98		27.9	20
090-SB-016	090-SB-016-0810	3.9	HEXAVALENT CHROMIUM	06/12/98	18540-29-9 18540-29-9	85.8 16600	20
090-SB-016	090-SB-016-1012	1.9	HEXAVALENT CHROMIUM	06/12/98	18540-29-9	29900	20

# EXHIBIT B-2 RESTRICTED AREA DATA TABLE STUDY AREA 5 - NJCU PROPERTY COMMERCIAL AOC JERSEY CITY, NEW JERSEY

Location ID	Field Sample ID <sup>(1)</sup>	Sample Elevation (feet above mean sea level)	Parameter Name	Date Sampled	Chemical Abstract Service Registry Number	Concentration (mg/kg)	NJDEP Unrestricted Use Standard (mg/kg) <sup>(2)</sup>
090-SB-017	090-SB-017-0204	12.2	HEXAVALENT CHROMIUM	06/12/98	18540-29-9	28.1	20
090-SB-017	090-SB-017-0608	8.2	HEXAVALENT CHROMIUM	06/12/98	18540-29-9	6040	20
090-SB-017	090-SB-017-0810	6.2	HEXAVALENT CHROMIUM	06/12/98	18540-29-9	11800	20
090-SB-017	090-SB-017-1012	4.2	HEXAVALENT CHROMIUM	06/12/98	18540-29-9	13000	20
090-SB-018	090-SB-018-0810	3.8	HEXAVALENT CHROMIUM	06/12/98	18540-29-9	27.9	20
090-SB-018	090-SB-018-1012	1.8	HEXAVALENT CHROMIUM	06/12/98	18540-29-9	1270	20
090-SB-018	090-SB-018-1214	-0.2	HEXAVALENT CHROMIUM	06/12/98	18540-29-9	6540	20
090-SB-019	090-SB-019-1618	-2.2	HEXAVALENT CHROMIUM	06/12/98	18540-29-9	1550	20
184-SB-03	184-SB-03-0608	1.4	HEXAVALENT CHROMIUM	07/29/03	18540-29-9	36.1	20
184-SB-03	184-SB-03-0810	-0.6	HEXAVALENT CHROMIUM	07/29/03	18540-29-9	23.2	20
184-SB-03	184-SB-03-1214	-4.6	HEXAVALENT CHROMIUM	07/29/03	18540-29-9	59.8	20
184-SB-03	184-SB-03-1416	-6.6	HEXAVALENT CHROMIUM	07/29/03	18540-29-9	30.2	20
184-SB-09	184-SB-09-0204	4.8	HEXAVALENT CHROMIUM	10/06/03	18540-29-9	142	20
184-SB-09	184-SB-09-0406	2.8	HEXAVALENT CHROMIUM	10/06/03	18540-29-9	159	20
184-SB-10	184-SB-10-0204	5.6	HEXAVALENT CHROMIUM	10/06/03	18540-29-9	2100	20
184-SB-10	184-SB-10-0406	3.6	HEXAVALENT CHROMIUM	10/06/03	18540-29-9	740	20
184-SB-10	184-SB-10-0608	1.6	HEXAVALENT CHROMIUM	10/06/03	18540-29-9	22	20
184-SB-10	184-SB-10-1012	-2.4	HEXAVALENT CHROMIUM	10/06/03	18540-29-9	35.9	20
184-SB-A07	184-SB-A07-0002	6.8	HEXAVALENT CHROMIUM	06/10/98	18540-29-9	44.2	20
184-SB-A08	184-SB-A08-0002	6.8	HEXAVALENT CHROMIUM	06/10/98	18540-29-9	71.8	20
184-SB-A08	184-SB-A08-0204	4.8	HEXAVALENT CHROMIUM	06/10/98	18540-29-9	47.5	20
184-SB-A09	184-SB-A09-0002	6	HEXAVALENT CHROMIUM	06/12/98	18540-29-9	368	20
184-SB-A09	184-SB-A09-0204	4	HEXAVALENT CHROMIUM	06/12/98	18540-29-9	455	20
184-SB-A09	184-SB-A09-0406	2	HEXAVALENT CHROMIUM	06/12/98	18540-29-9	482	20

#### Notes:

- (1) The last four digits of each Field Sample ID represent the sample depth in feet below ground surface. For example, 0002 indicates a sample collected between 0 and 2 feet below ground surface
- (2) The Unrestricted Use Standard refers to the current NJDEP Soil Cleanup Criteria for hexavalent chromium of 20 mg/kg mg/kg milligrams per Kilogram
- D Duplicate Sample

#### **EXHIBIT C**

C-1 Deed Notice as Institutional Controls
C-2 Engineering Controls
Block 21902, Lots 14, 13 and 2
(formerly Block 1286, Lots 5 and 6D; Block 1286.5, Lot 1)
City of Jersey City, New Jersey

# C-1 Deed Notice as Institutional Controls Block 21902, Lots 14, 13 and 2 (formerly Block 1286, Lots 5 and 6D; Block 1286.5, Lot 1) City of Jersey City, New Jersey

i. Exhibit C-1: Deed Notice as Institutional Controls: Exhibit C-1 includes a narrative description of the restriction and obligations of this Deed Notice that are in addition to those described above, as follows:

- (A) General Description of this Deed Notice:
  - (1) Description and estimated size of the Restricted Areas as described above;

The NJCU Commercial AOC constitutes a portion of the Property known as Block 21902, Lots 2, 13 and 14, and constitutes the Restricted Area. The overall size of the Property is 17.3 acres. The NJCU Commercial AOC or Restricted Area is identified as the cap area on Exhibit Figure B-1; estimated at approximately 4.2 acres.

(2) Description of the restrictions on the NJCU Commercial AOC by operation of this Deed Notice; and

By operation of this Deed Notice, the NJCU Commercial AOC shall not be used for residential, day care, or educational uses, except administrative educational uses. Intrusive activities (i.e., excavation or digging) that breach the engineering controls (as described in Exhibit C-2) will only occur on the NJCU Commercial AOC with the appropriate measures. See Deed Notice for additional information; subsections 6A Alterations, Improvements, Disturbances, and 6B, Emergencies.

(3) The objective of the restrictions;

The restrictions will prohibit contact with soils above the NJDEP Soil Cleanup Criteria and with shallow groundwater above the NJDEP groundwater quality standard for total chromium.

- (B) Description of the monitoring necessary to determine whether:
  - (1) Any disturbances of the soil in the NJCU Commercial AOC did not result in the unacceptable exposure to the soil or groundwater contamination;

Quarterly visual inspections of the NJCU Commercial AOC. Inspections and other monitoring of the NJCU Commercial AOC as set forth in the Long-Term Monitoring Plan developed pursuant to the Consent Decree.

(2) There have been any land use changes subsequent to the filing of this Deed Notice or the most recent biennial certification, whichever is more recent;

#### Same as (B)(1).

(3) The current land use on the NJCU Commercial AOC is consistent with the restrictions in this Deed Notice;

#### Same as (B)(1).

(4) Any newly promulgated or modified requirements of applicable regulations or laws apply to the NJCU Commercial AOC; and

### Review of newly promulgated or modified requirements of applicable regulations or laws that potentially may apply to the NJCU Commercial AOC

(5) Any new standards, regulations, or laws apply to the NJCU Commercial AOC that might necessitate additional sampling in order to evaluate the protectiveness of the remedial action which includes this Deed Notice, and conduct the necessary sampling.

#### Same as (E)(4).

- (C) Description of the following items that will be included in the biennial certification:
  - (1) A monitoring report that describes the specific activities, pursuant to (A) and (B), above, conducted in support of the biennial certification of the protectiveness of the remedial action that includes this Deed Notice;
  - (2) Land use at the NJCU Commercial AOC is consistent with the restrictions in this Deed Notice; and
  - (3) The remedial action that includes this Deed Notice continues to be protective of the public health and safety and of the environment.

The monitoring report will be included in the biennial certification. Components of the monitoring report will include the following:

 A report of all conditions set forth in sections (A) and (B) above to assure that they have been adhered to, including evaluation of any available documents as a result of changes in land use or incidents.

- A report that determines whether or not the land use at the NJCU
   Commercial AOC has remained consistent with the restrictions in the Deed Notice.
- A report that determines whether or not the Deed Notice continues to be protective of the public health and safety and the environment.

# C-2 Engineering Controls Block 21902, Lots 14, 13 and 2 (formerly Block 1286, Lots 5 and 6D; Block 1286.5, Lot 1) City of Jersey City, New Jersey

- ii. Exhibit C-2: Narrative description of the Engineering Controls including Existing Building Structures with concrete foundations and surrounding paved areas; and Proposed New Capping System, as follows:
  - (A) General Description of the engineering controls:
    - (1) Description of the engineering controls;

The Engineering Controls consist of the following:

For soils with hexavalent chromium concentrations above 20 mg/kg, the engineering controls include a capping system consisting of: impervious geomembrane liner; geo-composite drainage layer; and clean soil cover with minimum 12 inches thickness in areas where buildings or pavement are proposed; and 36-inches thickness in areas where the planting of trees and bushes is proposed and a minimum 24-inches thickness in areas where other vegetation is proposed. Engineering controls will also include clean fill to be placed in excavated areas. The engineering controls also include underground barrier walls and a system of wells, pumps and piping for the collection and treatment of shallow groundwater, if necessary, from the NJCU Commercial AOC.

(2) The objective of the engineering controls; and

The objective of the controls is to prevent direct contact with soils that exceed the NJDEP Soil Cleanup Criteria and shallow groundwater above the NJDEP groundwater quality standard for total chromium.

(3) How the engineering controls are intended to function.

The soil engineering controls are intended to function as a barrier to underlying and adjacent soils that exceed the NJDEP Soil Cleanup Criteria. The groundwater engineering controls are intended to restrict the flow of shallow groundwater, and to collect and treat contaminated groundwater, if necessary, from the NJCU Commercial AOC. Shallow groundwater monitoring requirements are set forth in the Long Term Monitoring Plan.

- (B) Description of the operation and maintenance necessary to ensure that:
- (1) Periodic inspections of each engineering control are performed in order to determine its integrity, operability, and effectiveness;

Performed quarterly by visual inspection of the NJCU Commercial AOC. Honeywell will perform quarterly monitoring by visual inspection of the NJCU Commercial AOC pursuant to the Consent Decree. Other monitoring activities shall be performed as set forth in the Long-Term Monitoring Plan developed pursuant to the Consent Decree.

(2) Each engineering control continues as designed and intended to protect the public health and safety and the environment;

#### Same as (B)(1) above.

(3) Each alteration, excavation or disturbance of any engineering control is timely and appropriately addressed to maintain the integrity of the engineering controls;

Same as (B)(1) above. Also, see Deed Notice and Consent Decree for additional information: subsections 6A Alterations, Improvements, Disturbances, and 6B Emergencies.

(4) The engineering controls are being inspected and maintained and their integrity remains so that the remedial action continues to be protective of the public health and safety and of the environment;

#### Same as (B)(1) above.

(5) A record of the self-inspection dates, name of the inspector, results of the inspection and condition(s) of the engineering controls. Sampling, for example, may be necessary if it is not possible to visually evaluate the integrity/performance of the engineering controls; and

Records of the inspections are to be maintained as listed in (5). Should the visual inspection or activities carried out in conformance with the Long-Term Monitoring Plan developed pursuant to the Consent Decree indicate that other activities are necessary, those activities will be listed and executed.

(6) Any new standards, regulations, or laws apply to the NJCU Commercial AOC that might necessitate additional sampling in order to evaluate the protectiveness of the remedial action which includes this Deed Notice, and conduct the necessary sampling; and

A review of any new standards, regulations, or laws will be conducted. Should the review indicate that other activities are necessary, those activities will be listed and executed.

- (C) Description of the following items that will be included in the biennial certification:
  - (1) A monitoring report that describes the specific activities, pursuant to (A) and (B), above, conducted in support of the biennial certification of the protectiveness of the remedial action that includes this Deed Notice;
    - (2) The engineering controls continues to operate as designed; and
  - (3) The remedial action that includes the engineering control continues to be protective of the public health and safety and of the environment.

The monitoring report will be included in the biennial certification. Components of the monitoring report will include the following:

- A report of all conditions set forth in sections (A) and (B) above to assure that they have been adhered to, including an evaluation to determine whether or not the engineering controls are continuing to meet the original objective and intended function.
- A report to determine whether or not the engineering controls continue to operate as designed.
- A report to determine whether or not the engineering controls continue to be protective of the public health and safety and of the environment

15. SIGNATURES. IN WITNESS WHEREOF, Owner has executed this Deed Notice as of the date first written above.

[If Owner is an individual]	
WITNESS:	
[Signature]	[Print name below signature]
[If Owner is a corporation] Owner is a State Of A	vew Jersey entity
ATTEST:	Name of corporation] New Jersey Gity University an institution of public higher education of the State of New Jersey
e	education of the State of Man Jersey
Agnow Aska	adon
[Print name and title]  Huron Aska	[Signature]
Vice Presidentof A and Finance, N	dainistation SCU
[If Owner is a general or limit	ed partnership]
WITNESS:	[Name of partnership]
<u> </u>	By, General
[Signature]	[Print name]

[If Owner is a corporation]

Institution of public higher columnation of the State of New Jersey

STATE OF [State where document is executed]

SS.:

COUNTY OF [County where document is executed]

I certify that on Aska, 2012, [Name of person executing document on behalf of Owner] personally came before me, and this person acknowledged under oath, to my satisfaction, that:

- isfaction, that:

  Vice President of Administration Finance

  (a) this person is the [secretary/assistant secretary] of [Owner], the eorporationUniversity named in this document;
- (b) this person is the attesting witness to the signing of this document by the proper corporate officer who is the \*{president/vice president} of the \*corporation\*; University
- (c) this document was signed and delivered by the corporation as its voluntary act and was duly authorized;
- (d) this person knows the proper seal of the corporation which was affixed to this document; and
  - (e) this person signed this proof to attest to the truth of these facts.

[Signature]
Xeleva Reyes [Print name and title of attesting witness]
Signed and sworn before me on $5/3$ , $20/2$
NOTARY PUBLIC OF NEW JERSEY My Commission Expires 4/16/2013
[Print name and title]
If Owner is a partnership]  STATE OF [State where document is executed] SS.: COUNTY OF [County where document is executed]  I certify that on, 2012, [Name of person executing document on behalf of Owner] personally came before me, and this person acknowledged under oath, to my satisfaction, that this person:  (a) is a general partner of [Owner], the partnership named in this document;
(b) signed, sealed and delivered this document as his or her act and deed in his capacity as a general partner of [owner]; and
(c) this document was signed and delivered by such partnership as its voluntary act, duly authorized.
[Signature]
, General Partner
[Print Name]
, Notary Public
[Print name and title]

#### APPENDIX D

DEED NOTICE SITE 153 FORMER MORRIS CANAL

Record and Return to:
Annette Wall, Senior Paralegal
Gibbons P.C.
One Gateway Center
Newark, NJ 07102

#### **DEED NOTICE**

IN ACCORDANCE WITH N.J.S.A. 58:10B-13, THIS DOCUMENT IS TO BE RECORDED IN THE SAME MANNER AS ARE DEEDS AND OTHER INTERESTS IN REAL PROPERTY.

July 27 2
Prepared by: // / / Waw
[Signature]
JOHN J. Morris
[425/445 Route 440 Property LLC]
[Print name below signature]
Recorded by:
[Signature, Officer of County Recording Office]

[Print name below signature]



Receipt No. 474756

DEED NOTICE CONCERNING CONTROLS
INSTALLED TO CONTAIN CHROMIUM
CONTAMINATION UNDERLYING
PROPERTY AND RESTRICTIONS
CONCERNING THE USE OF PROPERTY

This Deed Notice is made as of the 11th day of November 2010, by Honeywell International Inc. ("Honeywell") and its subsidiary 425/445 Route 440 Property LLC, whose post office address is 101 Columbia Road, Morristown, New Jersey 07962. Owner shall mean 425/445 Route 440 Property LLC, together with its successors and assigns, including all successors in interest in the Property which is the subject of this Deed Notice as described fully below.

1. THE PROPERTY. 425/445 Route 440 Property LLC is the current owner in fee simple of certain real property designated as that portion of Block1289.5, Lot E on the tax map of the City of Jersey City, Hudson County, New Jersey (Property); the New Jersey Department of Environmental Protection (NJDEP) Program Interest Number for the contaminated site which includes this Property is Hudson County Chromate Site No. 153 Program Interest (PI) #G000008767. The Property is known in parts as Site 153 South and Site 153 North pursuant to the Consent Decree Regarding Site 79 and 153 South and the Consent Decree Regarding Remediation of the New Jersey City University Redevelopment Area ("Consent Decrees"), which are attached hereto and entered as

orders of the Court in the following consolidated actions *JCMUA v. Honeywell International Inc.*, D.N.J., Civ. No. 05-05955; *JCIA v. Honeywell International Inc.*, D.N.J., Civ. No. 05-5993; and *Hackensack Riverkeeper, Inc. v. Honeywell International Inc.*, D.N.J., Civ. No. 06-22. The portion of the Property subject to this Deed Notice is described by metes and bounds in Exhibit A-1 and further defined as Site 153 South and Site 153 North in the Consent Decrees. The Consent Decrees restrict transfer, use and development of the Site 153 South and North portions of the Property without further remediation, pursuant to the terms of the Consent Decrees. To the extent that there is any conflict or inconsistency between the terms of this Deed Notice and the terms of the Consent Decrees, the Consent Decrees shall govern. To the extent that any action to be taken pursuant to this Deed Notice is in conflict with or inconsistent with the Consent Decrees, the Consent Decrees shall govern.

- 2. DEPARTMENT'S ASSIGNED BUREAU. The Bureau of State Case Management (BCM) was the New Jersey Department of Environmental Protection program that was responsible for the oversight of the remediation of the Property. The matter was Case No. Hudson County Chromate Site No. 153 Program Interest (PI) # G000008767.
- 3. SOIL CONTAMINATION. Honeywell, a corporation in the State of New Jersey whose post office address is 101 Columbia Road, Morristown, New Jersey 07962, is remediating the Property to address chromium-related soil contamination. The Remedial Action Work Plan for the NJCU Remediation Area, including that portion of the Property designated as Site 153 North abutting NJCU property was approved by NJDEP on July 26, 2007. Interim Remedial Action Work Plans for Site 153 South Lower and Upper Segments have been submitted to NJDEP on October 15, 2009 and May 21, 2010, respectively. Remedial actions were further approved pursuant to the Consent Decrees. Under the Consent Decrees and the Remedial Action Work Plan, soil contamination remains in the Property which contains contaminants in concentrations that do not allow for the unrestricted use of the Property. The soil contamination is described, including the type, concentration and specific location of such contaminants, in Exhibit B, which is attached hereto and made a part hereof. As a result of the contamination, there is a statutory requirement for this Deed Notice and engineering controls in accordance with N.J.S.A. 58:10B-13. The remedial actions and engineering controls are further described in Exhibit C. Under the terms of the Consent Decrees and this Deed Notice, Honeywell is responsible for monitoring and maintaining the soil remediation for the Site 153 North and South portions of the Property until such time as the Property is remediated to the level that would permit the removal of this Deed Notice pursuant to the Consent Decrees.
- 4. CONSIDERATION. In accordance with the NJDEP's approval of the Remedial Action Work Plan for the remediation of Hudson County Chromate Site No. 153 and in consideration of the terms and conditions of that approval, and in accordance with the Consent Decrees, and other good and valuable considerations, Owner has agreed to subject the Property to certain statutory and regulatory requirements which impose restrictions upon the use of the Property, to restrict certain uses of the Property, and to provide notice to easement holders, lessees and operators of the restrictions until the

Property is further remediated and no longer must be encumbered by this Deed Notice pursuant to the terms of the Consent Decree.

5A. RESTRICTED AREAS. Due to the presence of these contaminants throughout the Property, Owner has agreed, as part of the remedial action for the Property, to restrict the use of the Property (also referred to as the "Restricted Areas"); a narrative description of these restrictions, along with the associated monitoring and maintenance activities and the biennial certification requirements are provided in Exhibit C, which is attached hereto and made a part hereof. Owner has also agreed to maintain a list of these restrictions on site for inspection by governmental enforcement officials.

5B. ENGINEERING CONTROLS. Due to the presence and concentration of these contaminants, Owner has also agreed, as part of the remedial action for the Property, to the placement of certain engineering controls on the Property. A narrative description of these engineering controls, along with the associated monitoring and maintenance activities and the biennial certification requirements are provided in Exhibit C. Honeywell shall be responsible for monitoring and maintenance of engineering controls and biennial certification requirements as specified in Paragraphs 7A&B.

5C. ADDITIONAL PROVISIONS PURSUANT TO CONSENT DECREE. The clean fill, caps and asphalt cover (also referred to as the Restricted Area) constitute engineering controls that must be maintained in accordance with the New Jersey Technical Requirements for Site Remediation, N.J.A.C. § 7:26E. Future uses of the Property are limited to open space, utility corridor, transportation, roadway, crossing, or access to adjacent properties.

#### 6A. ALTERATIONS, IMPROVEMENTS, AND DISTURBANCES.

i. Except as provided in the Consent Decrees and Paragraph 6B, below, no person shall make, or allow to be made, any alteration, improvement, or disturbance in, to, or about the Property which disturbs any engineering control at the Property except as (a) permitted in the Consent Decrees and (b) without first obtaining the express written consent of NJDEP. Nothing herein shall constitute a waiver of the obligation of any person to comply with all applicable laws and regulations including, without limitation, the applicable rules of the Occupational Safety and Health Administration. To request the consent of the NJDEP, contact:

Department of Environmental Protection
Division of Remediation Management and Response
Bureau of Operation, Maintenance and Monitoring
Deed Notice Inspection Program
P.O. Box 413
401 E. State Street
Trenton, NJ 08625-0413

- ii. Notwithstanding subparagraph 6A.i., above, NJDEP's express written consent is not required for any alteration, improvement, or disturbance provided that the owner, lessee or operator:
  - (A) Takes such action in conformance with the Consent Decrees; and
  - (B) Notifies NJDEP of the activity by calling the NJDEP Hotline, at 1-877-WARN-DEP or 1-877-927-6337, within twenty-four (24) hours after the beginning of each alteration, improvement, or disturbance;
  - (C) Notifies Honeywell of the activity by calling 973-455-3302;
  - (D) Restores or causes Honeywell to restore any disturbance of an engineering control to pre-disturbance conditions within sixty (60) calendar days after the initiation of the alteration, improvement or disturbance;
  - (E) Ensures that all applicable worker health and safety laws and regulations are followed during the alteration, improvement, or disturbance, and during the restoration;
  - (F) Ensures that exposure to contamination in excess of the applicable remediation standards does not occur;
  - (G) Submits, or causes Honeywell to submit a written report, describing the alteration, improvement, or disturbance, to NJDEP within sixty (60) calendar days after the end of each alteration, improvement, or disturbance. The report shall include in the report the nature of the alteration, improvement, or disturbance, the dates and duration of the alteration, improvement, or disturbance, the name of key individuals and their affiliations conducting the alteration, improvement, or disturbance, a description of the notice the Owner gave to those persons prior to the disturbance, the amounts of soil generated for disposal, if any, the final disposition and any precautions taken to prevent exposure. Such a report shall be submitted to:

New Jersey Department of Environmental Protection Division of Remediation Management and Response Bureau of Operation, Maintenance and Monitoring Deed Notice Inspection Program P.O. Box 413 401 E. State Street Trenton, NJ 08625-0413

6B. EMERGENCIES. In the event of an emergency which presents, or may present, an unacceptable risk to the public health and safety, or to the environment, any person may temporarily breach any engineering control provided that that person complies with each of the following:

- i. Immediately notifies NJDEP of the emergency, by calling the NJDEP Hotline at 1-877-WARNDEP or 1-877-927-6337;
- ii. Immediately notifies Honeywell of the emergency by calling 973-455-3302;
- iii. Limits both the actual disturbance and the time needed for the disturbance to the minimum reasonably necessary to adequately respond to the emergency;
- iv. Implements all measures necessary to limit actual or potential, present or future risk of exposure to humans or the environment to the contamination;
- v. Notifies NJDEP when the emergency has ended by calling the NJDEP Hotline at 1-877-WARNDEP or 1-877-927-6337;
- vi. Notifies Honeywell when the emergency has ended by calling 973-455-3302; and

vii. Restores or causes Honeywell to restore the engineering control to the preemergency conditions as soon as possible, and provides a written report to NJDEP of such emergency and restoration efforts within sixty (60) calendar days after completion of the restoration of the engineering control. The report must include all information pertinent to the emergency, potential discharges of contaminants, and restoration measures that were implemented, which, at a minimum, should specify: (a) the nature and likely cause of the emergency, (b) the potential discharges of or exposures to contaminants, if any, that may have occurred, (c) the measures that have been taken to mitigate the effects of the emergency on human health and the environment, (d) the measures completed or implemented to restore the engineering control, and (e) the changes to the engineering control or site operation and maintenance plan to prevent recurrence of such conditions in the future. The report shall be submitted to:

Department of Environmental Protection
Division of Remediation Management and Response
Bureau of Operation, Maintenance and Monitoring
Deed Notice Inspection Program
P.O. Box 413
401 E. State Street
Trenton, NJ 08625-0413

7A. MONITORING AND MAINTENANCE OF DEED NOTICE, AND PROTECTIVENESS CERTIFICATION. Honeywell and the Owner shall monitor and maintain this Deed Notice, and certify to NJDEP on a biennial basis that the remedial

action that includes this Deed Notice remains protective of the public health and safety and of the environment. The specific obligations to monitor and maintain the deed notice shall include all of the following:

- i. Monitoring and maintaining this Deed Notice according to the requirements in Exhibit C, to ensure that the remedial action that includes the Deed Notice continues to be protective of the public health and safety and of the environment;
- ii. Conducting any additional remedial investigations and implement any additional remedial actions, that are necessary to correct, mitigate, or abate each problem related to the protectiveness of the remedial action for the Property prior to the date that the certification is due to NJDEP pursuant to iii, below, in order to ensure that the remedial action that includes this Deed Notice remains protective of the public health and safety and of the environment.
- iii. Certify to NJDEP as to the continued protectiveness of the remedial action that includes this Deed Notice, on a form provided by NJDEP and consistent with N.J.A.C. 7:26C-7.4(b)1, every two years on the anniversary of the date stamped on the Deed Notice that indicates when the Deed Notice was recorded.
- 7B. MONITORING AND MAINTENANCE OF ENGINEERING CONTROLS, AND PROTECTIVENESS CERTIFICATION. Honeywell and the Owner shall maintain all engineering controls at the Property and certify to the Department on a biennial basis that the remedial action of which each engineering control is a part remains protective of the public health and safety and of the environment. The specific obligations to monitor and maintain the engineering controls shall include the following:
  - i. Monitoring and maintaining each engineering control according to the requirements in Exhibit C, to ensure that the remedial action that includes the engineering control continues to be protective of the public health and safety and of the environment;
  - ii. Conducting any additional remedial investigations and implement any additional remedial actions, that are necessary to correct, mitigate, or abate each problem related to the protectiveness of the remedial action for the Property prior to the date that the certification is due to the Department pursuant to iii, below, in order to ensure that the remedial action that includes the engineering control remains protective of the public health and safety and of the environment.
  - iii. Certify to NJDEP as to the continued protectiveness of the remedial action that includes the engineering control, on a form provided by NJDEP and consistent with N.J.A.C. § 7:26C-1.2 (a)1, every two years on the anniversary of the date stamped on the Deed Notice that indicates when the Deed Notice was recorded.
- 8. ACCESS. Owner agrees to allow NJDEP, its agents and representatives access to the Property to inspect and evaluate the continued protectiveness of the remedial action that

includes this Deed Notice and to conduct additional remediation to ensure the protection of the public health and safety and of the environment if persons responsible for monitoring the protectiveness of the remedial action, as described in Paragraph 7, above, fail to conduct such remediation pursuant to this Deed Notice as required by law. Owner shall also cause all leases, subleases, grants, and other written transfers of an interest in the Restricted Areas to contain a provision expressly requiring that all holders thereof provide such access to the Department.

#### 9. NOTICES.

- i. Owner shall cause all leases, grants, and easements for the Property to contain a provision expressly requiring all holders thereof to take the Property subject to the restrictions contained herein and to comply with all, and not to violate any of the conditions of this Deed Notice. Nothing contained in this Paragraph shall be construed as limiting any obligation of any person to provide any notice required by any law, regulation, or order of any governmental authority.
- ii. Owner shall notify any person intending to conduct invasive work or excavate within the Property on its behalf of the nature and location of contamination and, of the precautions necessary to minimize potential human exposure to contaminants.
- iii. Owner shall provide written notice to NJDEP at least thirty (30) calendar days before the effective date of any conveyance, grant, gift, or other transfer, in whole or in part, of the owner's interest in the Property. Any such conveyance, grant or gift must be consistent with the terms of the Consent Decrees.
- iv. Owner shall provide written notice to NJDEP within thirty (30) calendar days following the Owner's receiving notice of any petition for a rezoning of the Property. The Owner shall submit the written notice to:

Department of Environmental Protection Division of Remediation Management and Response Bureau of Operation, Maintenance and Monitoring Deed Notice Inspection Program P.O. Box 413 401 E. State Street Trenton, NJ 08625-0413.

#### 10. ENFORCEMENT OF VIOLATIONS.

- i. This Deed Notice itself is not intended to create any interest in real estate in favor of the NJDEP, nor to create a lien against the Property, but merely is intended to provide notice of certain conditions and restrictions on the Property and to reflect the regulatory and statutory obligations imposed as a conditional remedial action for the Property.
- ii. The restrictions provided herein may be enforceable by NJDEP against any person who violates this Deed Notice. To enforce violations of this Deed Notice, NJDEP may

initiate one or more enforcement actions pursuant to N.J.S.A. § 58:10-23.11u and require additional remediation and assess damages pursuant to N.J.S.A. § 58:10-23.11g.

- 11. SEVERABILITY. If any court of competent jurisdiction determines that any provision of this Deed Notice requires modification, such provision shall be deemed to have been modified automatically to conform to such requirements. If a court of competent jurisdiction determines that any provision of this Deed Notice is invalid or unenforceable and the provision is of such a nature that it cannot be modified, the provision shall be deemed deleted from this instrument as if the provision had never been included herein. In either case, the remaining provisions of this Deed Notice shall remain in full force and effect.
- 12. SUCCESSORS AND ASSIGNS. This Deed Notice shall be binding upon Honeywell. This Deed Notice shall also be binding upon Owner and upon Owner's successors and assigns, and subsequent easement holders, lessees and operators while each has an interest in the Property.

#### 13. MODIFICATION AND TERMINATION.

- i. Any person may request in writing, at any time, that NJDEP modify this Deed Notice where performance of subsequent remedial actions, a change of conditions at the Property, or the adoption of revised remediation standards suggest that modification of the Deed Notice would be appropriate.
- ii. Any person may request in writing, at any time, that NJDEP terminate this Deed Notice because the conditions which triggered the need for this Deed Notice are no longer applicable.
- iii. Any person seeking a modification of this Deed Notice must also have such modification approved by the United States District Court for the District of New Jersey pursuant to the Consent Decrees.
- iv. This Deed Notice may be revised or terminated only upon filing of an instrument, executed by NJDEP, in the office of the Hudson County Register, New Jersey, expressly modifying or terminating this Deed Notice.
- 14A. EXHIBIT A. Exhibit A includes the following maps of the Property and vicinity:
  - i. Exhibit A-1: Vicinity Map A map that identifies by name the roads, and other important geographical features in the vicinity of the Property;
  - ii. Exhibit A-2: Metes and Bounds Description A metes and bounds description of the Property, including reference to tax lot and block numbers for the Property and a Tax Map;

- iii. Exhibit A-3: Property Map A scaled map of the Property, scaled at one inch to 200 feet or less, and if more than one map is submitted, the maps shall be presented as overlays, keyed to a base map; the map(s) shall include diagrams of major surface topographical features such as buildings, roads, and parking lots.
- 14B. EXHIBIT B. Exhibit B includes the following descriptions of the Restricted Areas:
  - i. Exhibit B-1 (Figures B-1A through B-1D): Restricted Area Maps Maps for the Area that include, as applicable:
    - (A) As-built diagrams of each engineering control, including caps, fences, slurry walls, ground water monitoring wells, and ground water pumping system;
    - (B) As-built diagrams of any buildings, roads, parking lots and other structures that function as engineering controls; and
    - (C) Designation of all soil and/or sediment sample locations within the restricted areas that exceed any soil or sediment standard that are keyed into one of the tables described in the following paragraph.
  - ii. Exhibit B-2: Restricted Area Data Table Table for the Restricted Area that includes:
    - (A) Sample location designation from Restricted Area maps (Exhibit B-1);
    - (B) Sample elevation based upon mean sea level;
    - (C) Name and chemical abstract service registry number of each contaminant with a concentration that exceeds the unrestricted use standard;
    - (D) The restricted and unrestricted use standards for each contaminant in the table with instructions that direct the reader to the Consent Decree for further information; and
    - (E) The remaining concentration of each contaminant at each sample location at each elevation (or if historic fill, include data from the Department's default concentrations at N.J.A.C. § 7:26E-4.6, Table 4-2).
- 14C. EXHIBIT C. Exhibit C includes narrative descriptions of the institutional controls and engineering controls as follows:
  - i. Exhibit C-1: Deed Notice as Institutional Control; Exhibit C-1 includes a narrative description of the restrictions and obligations of this Deed Notice that

are in addition to those described above, as follows:

- (A) General Description of the Institutional Controls:
  - (1) Description and estimated size of the Restricted Areas as described above:
  - (2) Description of the restrictions on the Property by operation of this Deed Notice and the other Institutional Controls; and
  - (3) The objective of the restrictions;
- (B) Description of the monitoring necessary to determine whether:
  - (1) Any disturbances of the soil in the Restricted Areas did not result in the unacceptable exposure to the soil contamination;
  - (2) There have been any land use changes subsequent to the filing of this Deed Notice and the other Institutional Controls or the most recent biennial certification, whichever is more recent;
  - (3) The current land use on the Property is consistent with the restrictions in this Deed Notice and the other Institutional Controls;
  - (4) Any newly promulgated or modified requirements of applicable regulations or laws apply to the Property; and
  - (5) Any new standards, regulations, or laws apply to the Property that might necessitate additional sampling in order to evaluate the protectiveness of the remedial action which includes this Deed Notice and the other Institutional Controls, and conduct the necessary sampling; and
- (C) Description of the following items that will be included in the biennial certification:
  - (1) A monitoring report that describes the specific activities, pursuant to (A) and (B), above, conducted in support of the biennial certification of the protectiveness of the remedial action that includes this Deed Notice and the other Institutional Controls;
  - (2) Land use at the Property is consistent with the restrictions in this Deed Notice and the other Institutional Controls; and
  - (3) The remedial action that includes this Deed Notice and the other Institutional Controls continues to be protective of the public health and safety and of the environment.
- ii. Exhibit C-2: Engineering Controls: Clean Fill, Vegetative Cover, Pavement and Access Point Warnings:

Exhibit C-2 includes a narrative description of the engineering controls as follows:

- (A) General Description of the engineering control:
  - (1) Description of the engineering control;
  - (2) The objective of the engineering control; and

- (3) How the engineering control is intended to function.
- (B) Description of the operation and maintenance necessary to ensure that:
  - (1) Periodic inspections of each engineering control are performed in order to determine its integrity, operability, and effectiveness;
  - (2) Each engineering control continues as designed and intended to protect the public health and safety and the environment;
  - (3) Each alteration, excavation or disturbance of any engineering control is timely and appropriately addressed to maintain the integrity of the engineering control;
  - (4) The engineering control is being inspected and maintained and its integrity remains so that the remedial action continues to be protective of the public health and safety and of the environment;
  - (5) A record of the self-inspection dates, name of the inspector, results of the inspection and condition(s) of the engineering control. Sampling, for example, may be necessary if it is not possible to visually evaluate the integrity/performance of the engineering control; and
  - (6) Any new standards, regulations, or laws apply to the Property that might necessitate additional sampling in order to evaluate the protectiveness of the remedial action which includes this Deed Notice, and conduct the necessary sampling; and
- (C) Description of the following items that will be included in the biennial certification:
  - (1) A monitoring report that describes the specific activities, pursuant to (A) and (B), above, conducted in support of the biennial certification of the protectiveness of the remedial action that includes this Deed Notice;
  - (2) The engineering control continues to operate as designed; and
  - (3) The remedial action that includes the engineering control continues to be protective of the public health and safety and of the environment.

14D. EXHIBIT D. Consent Decrees as Institutional Controls: Exhibit D-1 includes a copy of the Consent Decree Regarding Sites 79 and 153 South. Exhibit D-2 includes a copy of the Consent Decree Regarding Remediation of the New Jersey City University Redevelopment Area.

## 15. SIGNATURES.

[Print name and title]

My Commission Expires: October 27, 2015

IN WITNESS WHEREOF, Owner has executed this Deed Notice as of the date first written above.

	•
ATTEST:  Natia Kanuris  [Print name and title] Remediation  Manager	425/445 Route 440 Property-LLC By morry  John Morris  [Signature] Remediation Director
STATE OF NEW JERSEY COUNTY OF [where document is executed]	SS.: MORRIS
I certify that on Joy. [], 2010, [Name of power] personally came before me, and this satisfaction, that:	person executing document on behalf of-
Remediation Mana (a) this person is the secretary/assistant- the corporation named in this document;	sceretary] of Route 425/445 Route 440 LLC,
(b) this person is the attesting witness to corporate officer who is the [president/violent]. Morris	the signing of this document by the proper ce president of the corporation; Remediation Director
<ul><li>(c) this document was signed and deliver was duly authorized;</li></ul>	red by the corporation as its voluntary act and
(d) this person knows the proper seal of document; and	the corporation which was affixed to this
(e) this person signed this proof to attest	to the truth of these facts.
Maid Kanus [Signature] Reini Maria Kanuris Reini	editation manager
[Print name and title of attesting with	PUBLIC OF

, Notary Public

#### **EXHIBIT A**

# A-1 Vicinity Map A-2 Metes and Bounds Description A-3 Property Map

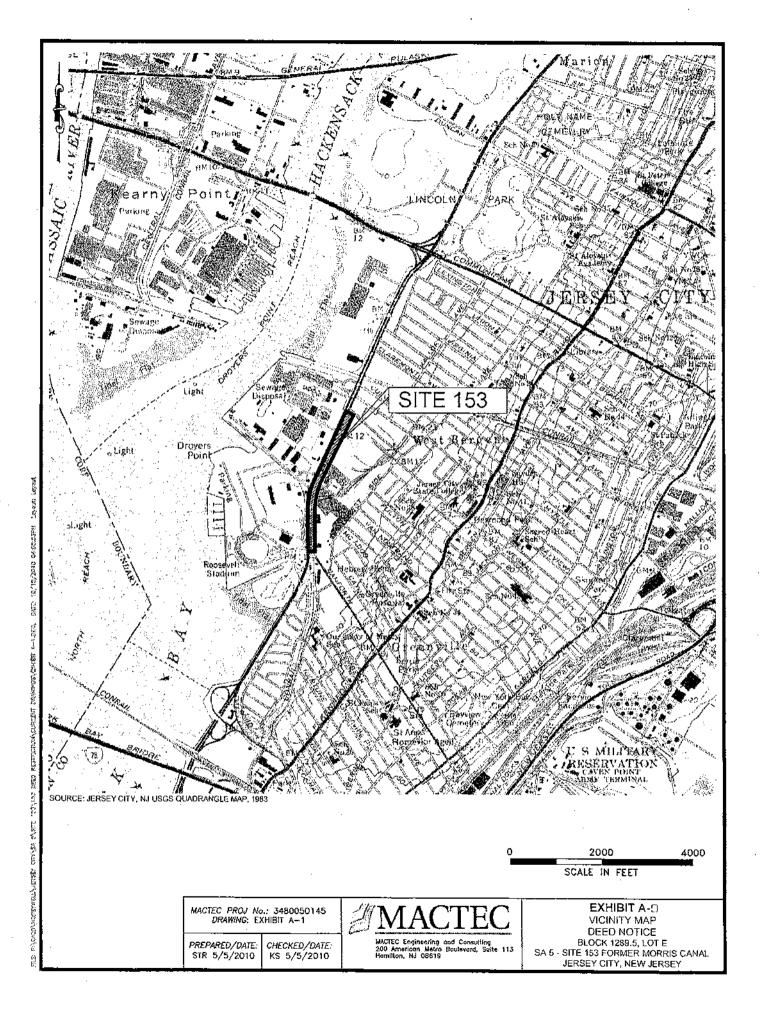
NJDEP Site No. 153 Former Morris Canal Block 1289.5, Lot E City of Jersey City, Hudson County, New Jersey

Exhibit A-1 consists of a road map for the vicinity of the Property.

Exhibit A-2 consists of a metes and bounds description for the Property

Exhibit A-3 (A-3A through A-3D) consists of a figures indicating major surface features and existing features for the Property.

Exhibit Figure A-1 Site Vicinity Map



# Exhibit A-2 Metes and Bounds Description of Property

Block 1289.5, Lot E City of Jersey City, New Jersey

### Metes and Bounds Description

Real property in the City of Jersey City, County of Hudson, State of New Jersey, described as follows: All that certain Lot, piece or parcel of land, with the buildings and improvements thereon erected, situate, lying and being in the City of Jersey City, County of Hudson, State of New Jersey:

All those two certain pieces or parcels of land, being a part or portion of Grantor's property known as Branch No.1 identified as Line Code 0597 in Grantor's corporate records, also known as Lot E, Block 1289.5 on City of Jersey City Tax maps, situate in the City of Jersey City, County of Hudson and State of New Jersey, separately bounded and described in accordance with a Plat of Survey prepared by Albert N. Faraldi, Professional Land Surveyor No. 29346, of Albert N. Faraldi Group, P.C., 854 Eight Street, Secaucus, New Jersey, dated August 10, 1988; as follows:

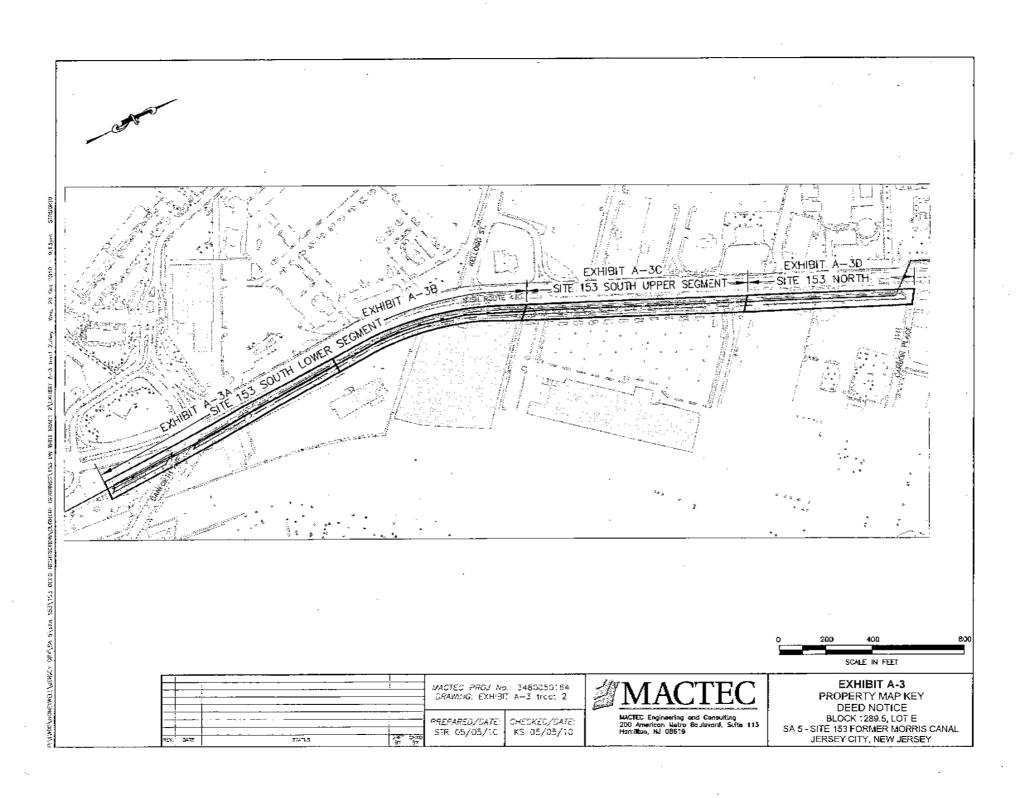
#### Tract I


Beginning at a point in the easterly line of New Jersey State Highway Route 440 distant 4.12 feet southerly from the State Highway Route 440 with the southerly line of Carbon Place (40 feet wide); and running thence (1) southerly along said New Jersey State Highway Route 440 on a curve to the left with a radius of 27.00 feet and an arc distant of 39.41 feet; thence (2) South 25°09' 35" West, 1,763.23 feet to a point of curvature; thence (3) still southerly and along said New Jersey State Highway Route 440 on a curve to the left with a radius of 1,237.57 feet and an arc distance of 580.19 feet to a point of tangency; thence (4) still southerly along said New Jersey State Highway Route 440 South 1° 42' 05" East, 816.38 feet to the northerly line of Danforth Avenue (70 feet wide); thence (5) South 32° 23' 37" East, 47.02 feet; thence (6) North I 42' 05" West, 855.39 feet to a point of curvature; thence (7) on a curve to the right with a radius of 1,213.57 feet and an arc distance of 568.94 feet to a point of tangency; thence (8) North 25° 09' 35" East, 1,790.06 feet, to the point of place of Beginning. Containing 78,016 square feet, or 1.791 acres, more or less.

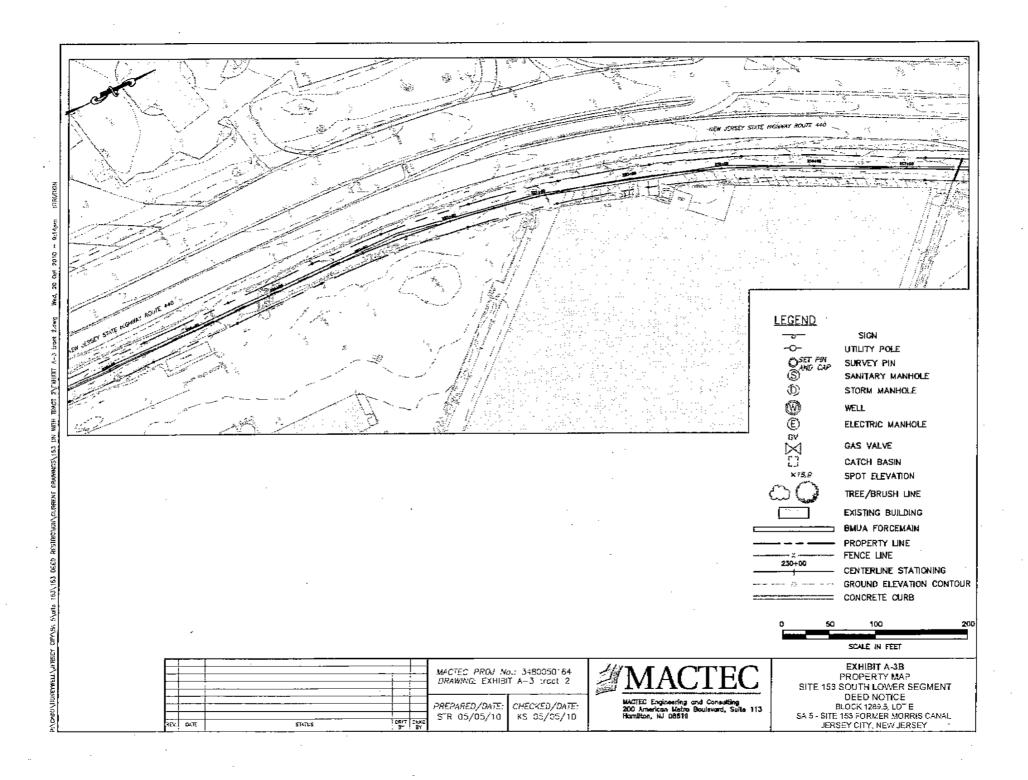
#### Tract II

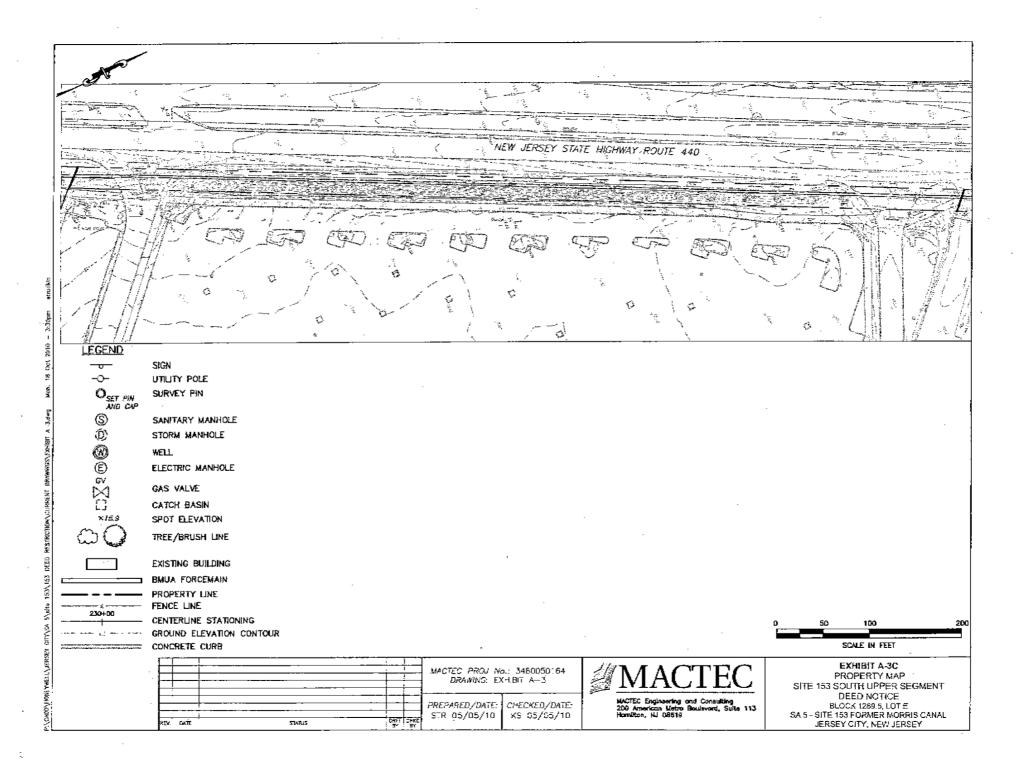
Beginning at a point formed by the easterly line of new Jersey State Highway Route 440 with the southerly line of Danforth Avenue (70 feet wide); and running thence (1) South 1° 42' 05" East, 290.86 feet; thence (2) South 80° 59' 02" East, 30.53; thence (3) North 1° 42' 05" West, 246.00 feet; thence (4) North 32° 23' 37" West, 58.77 feet to the point or place of Beginning. Containing 8,052.2 square feet, or 0.1848 of an acre, more or less.

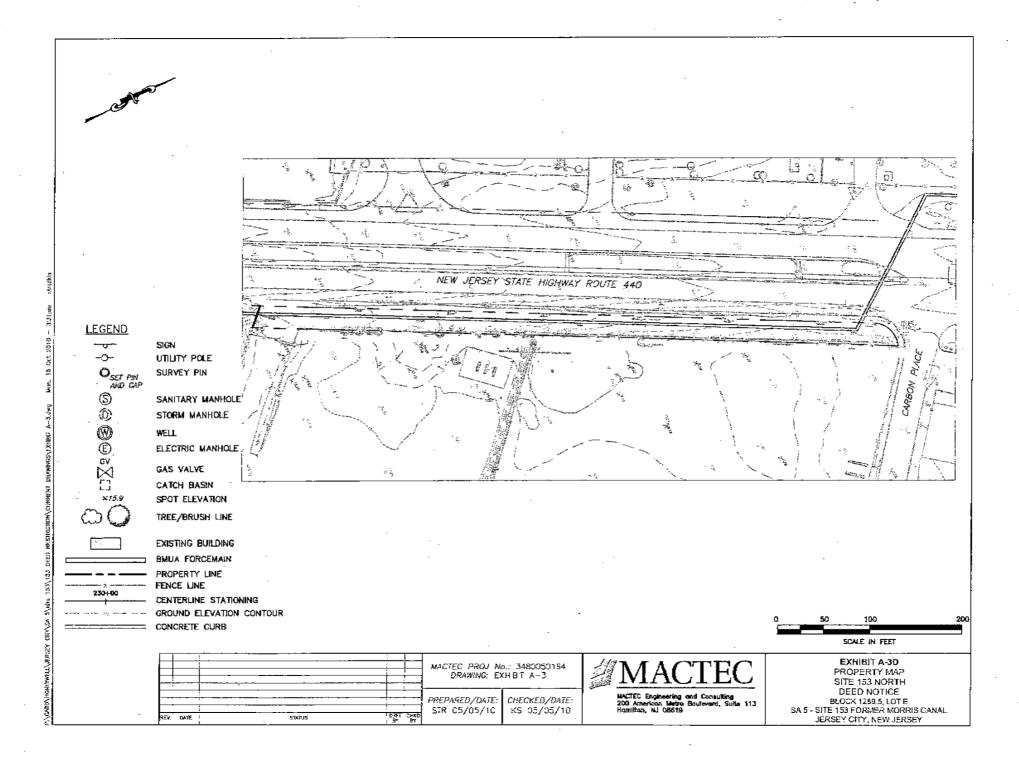
Exhibit Figure A-3 Property Map











#### **EXHIBIT B**

# B-1: Restricted Area Map and Engineering Controls B-2: Restricted Area Data Table

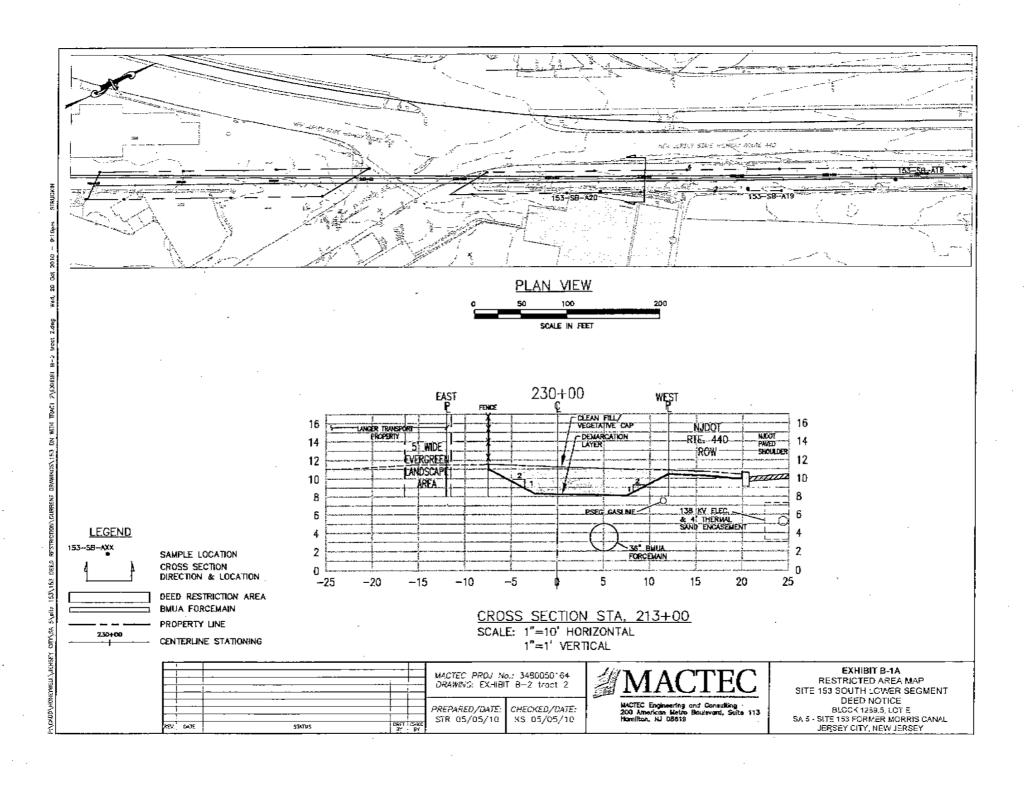
NJDEP Site No. 153 Former Morris Canal Block 1289.5, Lot E City of Jersey City, Hudson County, New Jersey

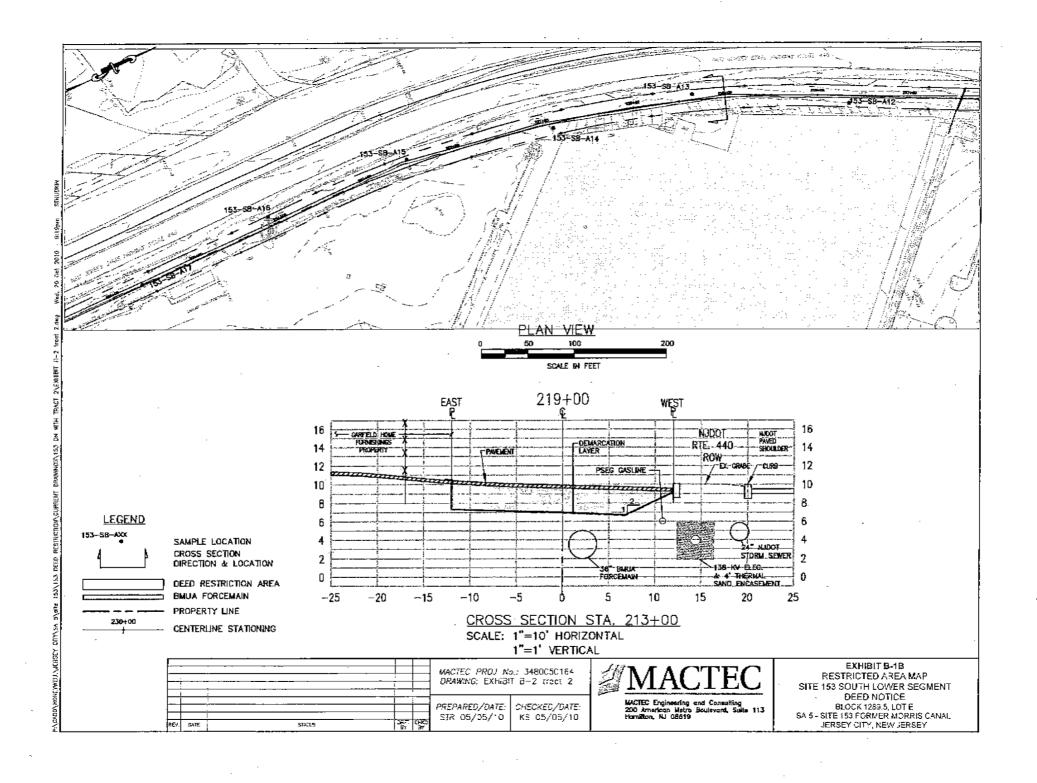
Exhibit B-1A through B-1D includes maps that illustrate the Restricted Area and engineering/institutional controls.

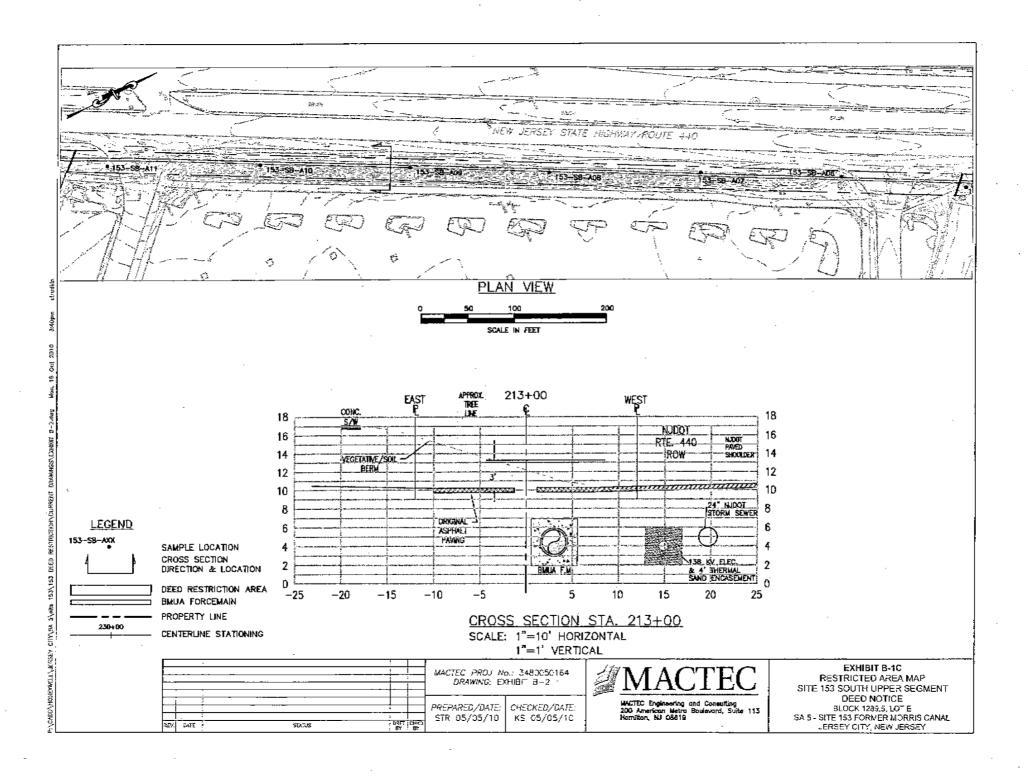
Exhibit B-2 includes data table which identify the Restricted Area containing soils that are in excess of NJDEP unrestricted soil cleanup standards.

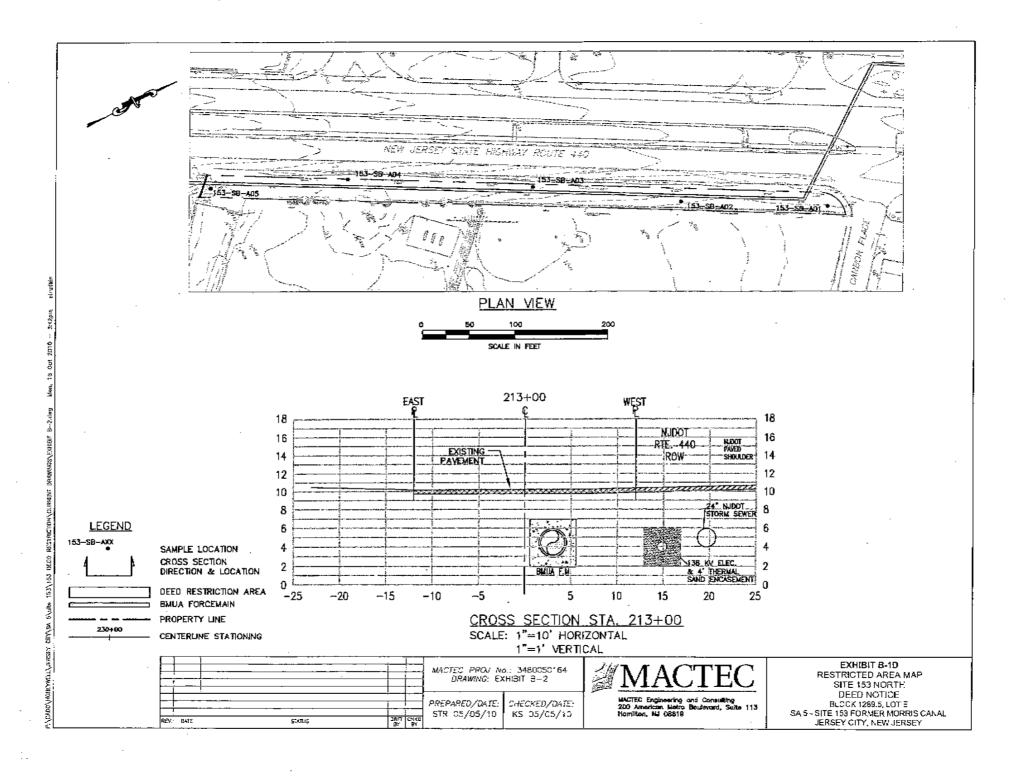
# Exhibit Figures B-1A through B-1D Restricted Area Maps and Engineering Controls

EXHIBIT A-3C SCALE IN FEET MACTEC PROJ No.: 3480050164 DRAWING: EXHIBIT B-2 troot 2 EXHIBIT B-1 RESTRICTED AREA MAP KEY
DEED NOTICE
BLOCK 1289.5, LOT E
SA 5 - SITE 153 FORMER MORRIS CANAL
JERSEY CITY, NEW JERSEY MACFEC Engineering and Consulting 200 American Metro Boulevard, Suite 113 Hamilton, NJ 08619 PREPARED/DATE: STR 05/05/10 CHECKED/DATE: KS 05/05/10 STATUS









# Exhibit B-2 Restricted Area Data Table

#### Exhibit Table B-2

### Restricted Area Data

#### Site 153 Former Morris Canal

Block 1289.5, Lot E, Jersey City, New Jersey

	Sample	Sample Depth	Elevation (ft	•			NJDEP RDCSRS	NJDEP NRDSRS	Soil Concentration
Location	Date	(ft)	ms!)	Field Sample ID	Contaminant	CASR#	(mg/kg)	(mg/kg)	(mg/kg)
153-5B-A01	5/21/1997	04-06	2.89 to 4.89	153-SB-A01-0406	Hex Chromium	18540-29-9	20	NA NA	7490J
153-SB-A01	5/21/1997	06-08	0.89 to 2.89	153-SB-A01-0608	Hex Chromium	18540-29-9	20	NA NA	7690J
153-SB-A01	5/21/1997	12-14	-5.11 to -3.11	153-SB-A01-1214	Hex Chromium	18540-29-9	20	NA NA	60.7J
153-SB-A01	5/21/1997	- 14-16	-7,11 to -5.11	153-SB-A01-1416	Hex Chromium	18540-29-9	20	1	T .
153-5B-A01	5/21/1997	0-2	7.11 to 9.11	153-SB-A02-0002	Hex Chromium	18540-29-9		NA NA	20.8J
153-SB-A02	5/21/1997	02-04	5.11 to 7.11	153-SB-A02-0002 153-SB-A02-0204		1 1	20	NA NA	281
153-36-A02 153-SB-A02					Hex Chromium	18540-29-9	20	NA 	998J
153-SB-A02	5/21/1997	04-06	3.11 to 5.11	153-SB-A02-0406	Hex Chromium	18540-29-9	20	NA NA	361
	5/21/1997	0-2	8.54 to 10.54	153-5B-A03-0002	Hex Chromium	18540-29-9	20	NA	· 66.1J
153-SB-A03	5/21/1997	04-06	4.54 to 6.54	153-SB-A03-0406	Hex Chromium	18540-29-9	20	NA NA	1160J
153-SB-A03	5/21/1997	06-08	2.54 to 4.54	153-SB-A03-0608	Hex Chromium	18540-29-9	20	NA .	49.7J
153-SB-A03	5/21/1997	08-10	0.54 to 2.54	153-SB-A03-0810	Hex Chromium	18540-29-9	20	NA NA	2273
153-SB-A03	5/21/1997	08-10	0.54 to 2.54	153-SB-A03-0810	Mercury	7439-97-6	23	65	32.9
153-SB-A04	5/21/1997	04-06	5.11 to 7.11	153-SB-A04-0406	Hex Chromium	18540-29-9	20	NA NA	7680J
153-SB-A04	5/21/1997	06-08	3.11 to 5.11	153-SB-A04-0608	Hex Chromium	18540-29-9	20	NA NA	33.2J
153-SB-A04	5/21/1997	08-10	1.11 to 3.11	153-SB-A04-0810	Hex Chromium	18540-29-9	20	NA	931
153-SB-A04	5/21/1997	10-12	-0.89 to 1.11	153-SB-A04-1012	Hex Chromium	18540-29-9	20	NA	2221
153-SB-A04	5/21/1997	10-12	-0.89 to 1.11	153-SB-A04-1012-D	Hex Chromium	18540-29-9	20	NA NA	229J
153-SB-A05	5/21/1997	0-2	10.14.to 12.14	153-SB-A05-0002	Hex Chromium	18540-29-9	20	NA	624J
153-SB-A05	5/21/1997	02-04	8.14 to 10.14	153-SB-A05-0204	Hex Chromium	18540-29-9	20	NA NA	4520J
153-SB-A05	5/21/1997	04-06	6.14 to 8.14	153-SB-A05-0406	Hex Chromium	18540-29-9	20	NA	8250J
L53-SB-A05	11/18/1998	04-08	4.14 to 8.14	153-SB-A05-0408-GP1	Hex Chromium	18540-29-9	20	NA	5860J
L53-SB-A05	11/18/1998	04-08	4.14 to 8.14	153-SB-A05-0408-GP2	Hex Chromium	18540-29-9	20	NA NA	5690J
L53-SB-A05	11/18/1998	04-08	4.14 to 8.14	153-SB-A05-0408-GP3	Hex Chromium	18540-29-9	20	I .	l
L53-SB-A05	11/18/1998	04-08		· 1		1		NA NA	5670J
<del>,</del>	<del></del>		4.14.to 8.14	153-SB-A05-0408-GP4	Hex Chromium	18540-29-9	20	, NA	3960J
.53-SB-A05	5/21/1997	06-08	4.14 to 6.14	153-SB-A05-0608	Hex Chromium	18540-29-9	20	NA	9150J
.53-SB-A05	5/21/1997	08-10	2.14 to 4.14	153-SB-A05-0810	Hex Chromium	18540-29-9	20	NA	7020J
.53-SB-A05	5/21/1997	12-14	-1.86 to 0.14	153-SB-A05-1214	Hex Chromium	18540-29-9	20	NA	2570J
.53-5B-A05	5/21/1997	14-16	-3.86 to -1.86	153-SB-A05-1416	Hex Chromium	18540-29-9	20	NA	187J
53-SB <b>-</b> A06	5/22/1997	0-2	10.8 to 12.8	153-SB-A06-0002	Hex Chromium	18540-29-9	20	NA	194)
.53-5B-A06	5/22/1997	04-06	6.8 to 8.8	153-SB-A06-0406	Hex Chromium	18540-29-9	20	NA	159J
53-5B-A06	5/22/1997	06-08	4.8 to 6.8	153-SB-A06-0608	Hex Chromium	18540-29-9	20	. NA	4110J
53-5B-A06	5/22/1997	08-10	2.8'to 4.8	153-SB-A06-0810	Hex Chromium	18540-29-9	20	NA	3230J
.53-5B-A06	5/22/1997	08-10	2.8 to 4.8	153-SB-A06-0810-D	Hex Chromium	18540-29-9	20	NA	3600J
L53-5B-A06	5/22/1997	10-12	0.8 to 2.8	153-SB-A06-1012	Hex Chromium	18540-29-9	20	NA NA	1070J
L53-5B-A06	5/22/1997	12-14	-1.2 to 0.8	153-SB-A06-1214	Hex Chromium	18540-29-9	20	NA NA	1970
L53-5B-A06	5/22/1997	18-20	-7.2 to -5.2	153-SB-A06-1820	Hex Chromium	18540-29-9	20	i .	1
L53-5B-A06	5/22/1997	20-22	-9.2 to -7.2	153-SB-A06-2022		1 1		NA	96.3J
	1	22-24		1	Hex Chromium	18540-29-9	20	NA	70.4J
L53-5B-A06	5/22/1997		-11.2 to -9.2	153-5B-A06-2224	Hex Chromium	18540-29-9	20	NA	63.9J
L53-5B-A07	5/22/1997	0-2	10.29 to 12.29	153-SB-A07-0002	Hex Chromium	18540-29-9	20	NA	179,1
L53-5B-A07	5/22/1997	0-4	6.29 to 8.29	153-SB-A07-0406	Hex Chromium	18540-29-9	20	NA .	1520J
L53-5B-A07	5/22/1997	6-8	4.29 to 6.29	153-SB-A07-0608	Hex Chromium	18540-29-9	20	NA	7750J
.53-SB-A07	5/22/1997	6-8	4.29 to 6.29	153-SB-A07-0608	Vanadium	7440-62-2	78	1100	443
.53-SB-A07 ,	5/22/1997	8-10	2.29 to 4.29	153-SB-A07-0810	Hex Chromium	18540-29-9	20	NA	184
53-SB-A07	5/22/1997	16-18	-5.71 to -3.71	153-SB-A07-1618	Hex Chromium	18540-29-9	20	NA	30.4J
53-5B-A07	5/22/1997	18-20	-7.71 to -5.71	153-SB-A07-1820	Hex Chromium	18540-29-9	20	NA	34.1
53-5B-A08	5/22/1997	0-2	9.71 to 11.71	153-SB-A08-0002	Hex Chromium	18540-29-9	20	NA	13100
53-5B-A08	5/22/1997	2-4	7.71 to 9.71	153-5B-A08-0204	Hex Chromium	18540-29-9	20	. NA	4750
53-5B-A08	5/22/1997	04-06	5.71 to 7.71	153-SB-A08-0406	Hex Chromium	18540-29-9	20	NA	3110
53-5B-A08	5/22/1997	6-8	3.71 to 5.71	153-5B-A08-0608	Hex Chromium	18540-29-9	20	NA NA	9070
53-SB-A08	5/22/1997	6-8	3.71 to 5.71	153-SB-A08-0608-D	Hex Chromium	18540-29-9	20	NA NA	8970
53-SB-A08	5/22/1997	8-10	1.71 to 3.71	153-5B-A08-0810	Vanadium	7440-62-2	78	1100	1
53-SB-A08	5/22/1997	08-10	1.71 to 3.71	153-SB-A08-0810		1		I .	433
53-SB-A08	5/22/1997	0-2	9.09 to 11.09	153-SB-A09-0002	Hex Chromium	18540-29-9	20	NA	5380
	1	1			Hex Chromium	18540-29-9	20	NA	39.7
53-5B-A09	5/22/1997	4-6	5.09 to 7.09	153-SB-A09-0406	Hex Chromium	18540-29-9	20	NA	155
53-SB-A09	5/22/1997	06-08	3.09 to 5.09	153-SB-A09-0608	Hex Chromium	18540-29-9	20	NA	110
53-5B-A09	5/22/1997	8-10	1.09 to 3.09	153-SB-A09-0810	Arsenic	7440-38-2	19	19	250
53-SB-A09	5/22/1997	08-10	1.09 to 3.09	153-SB-A09-0810	Lead	7439-92-1	400	800	588J
53-SB <b>-</b> A09	5/22/1997	8-10	1.09 to 3.09	153-SB-A09-0810	Mercury	7439-97-6	23	65	299J
53-SB-A09	5/22/1997	08-10	1.09 to 3.09	153-SB-A09-0810	Benzo(A)anthracene	56-S5-3	0.6	2	2.3J
53-SB-A09	5/22/1997	8-10	1.09 to 3.09	153-SB-A09-0810	Benzo(A)pyrene	50-32-8	0.2	0.2	1.5J
53-5B-A09	5/22/1997	08-10	1.09 to 3.09	153-SB-A09-0810	Benzo(B)fluoranthene	205-99-2	0.5	2	2.5J
53-5B-A09	5/22/1997	08-10	1.09 to 3.09	153-SB-A09-0810	Indeno(1,2,3-CD)pyrene	193-39-5	0.5	2	0.84J
53-SB-A10	5/22/1997	0-2	8.84 to 10.84	153-SB-A10-0002	Hex Chromium				
.53-SB-A10			1			18540-29-9	20	NA	59.8J
	5/22/1997	02-04	6.84 to 8.84	153-SB-A10-0204	Hex Chromium	18540-29-9	20	NA	599J
53-SB-A10 53-SB-A10	5/22/1997	04-06	4.84 to 6.84	153-SB-A10-0406	Hex Chromium	18540-29-9	20	NA NA	2450J
	5/22/1997	08-10	0.84 to 2.84	153-SB-A10-0810	Hex Chromium	18540-29-9	20	NA	3680J

#### Exhibit Table B-2

#### Restricted Area Data Site 153 Former Morris Canal Block 1289.5, Lot E, Jersey City, New Jersey

					<del></del>	1	NJDEP	NJDEP	Γ
	Sample	Sample Depth	Elevation (ft				RDCSRS	NRDSRS	Soil Concentration
Location	Date	(ft)	msl)	Field Sample ID	Contaminant	CASR#	(mg/kg)	(mg/kg)	(mg/kg)
153-SB-A11	5/22/1997	0-2	8.76 to 10.76	153-SB-A11-0002	Hex Chromium	18540-29-9	20	NA	58.5J
153-SB-A11	5/22/1997	02-04	6.76 to 8.76	153-SB-A11-0204	Hex Chromium	18540-29-9	20	NA.	10900
153-SB-A11	5/22/1997	04-06	4.76 to 6.76	153-SB-A11-0406	Hex Chromium	18540-29-9	20	NA	67J
153-SB-A11	5/22/1997	06-08	2.76 to 4.76	153-SB-A11-0608	Hex Chromium	18540-29-9	20	NA	481J
153-SB-A11	5/22/1997	08-10	0.76 to 2.76	153-SB-A11-0810	Hex Chromium	18540-29-9	20	NA	675J
153-SB-A11	5/22/1997	08-10	0.76 to 2.76	153-SB-A11-0810-D	Hex Chromium	18540-29-9	20	NA	560
153-SB-A12	5/22/1997	04-06	4.05 to 6.05	153-5B-A12-0406	Hex Chromium	18540-29-9	20	NA	52,7J
153-SB-A12	5/22/1997	· 06-08	2.05 to 4.05	153-SB-A12-0608	Arsenic	7440-38-2	19	19	47.9
153-SB-A12	5/22/1997	06-08	2.05 to 4.05	153-SB-A12-0608	Hex Chromium	18540-29-9	20	NA	1470J
153-SB-A12	5/22/1997	06-08	2.05 to 4.05	153-SB-A12-0608	, Mercury	7439-97-6	<sup>'</sup> 23	65	201J
153-SB-A12	5/22/1997	06-08	2.05 to 4.05	153-SB-A12-0608	Vanadium	7440-62-2	78	1100	5 <b>9</b> 9
153-SB-A12	5/22/1997	06-08	2.05 to 4.05	153-SB-A12-0608	Benzo(A)anthracene	56-55-3	0.6	2	300
153-SB-A12	5/22/1997	06-08	2.05 to 4.05	153-SB-A12-0608	Benzo(A)pyrene	50-32-8	0.2	0.2	290
153-SB-A12	5/22/1997	06-08	2.05 to 4.05	153-SB-A12-0608	Benzo(B)fluoranthene	205-99-2	0.6	2	340
153-SB-A12	5/22/1997	06-08	2.05 to 4.05	153-SB-A12-0608	Benzo(K)fluoranthene	207-08-9	6	23	120J
153-SB-A12	5/22/1997	06-08	2.05 to 4.05	153-SB-A12-0608	Carbazole	86-74-8	. <b>2</b> 4	96	100J
153-SB-A12	5/22/1997	06-08	2.05 to 4.05	153-SB-A12-0608	Chrysene	218-01-9	62	230	300
153-SB-A12	5/22/1997	06-08	2.05 to 4.05	153-SB-A12-0608	Dibenzo(A,H)anthracene	53-70-3	0.2	0.2	39J
153-SB-A12	5/22/1997	06-08	2.05 to 4.05	153-SB-A12-0608	Fluorene	86-73-7	2300	24000	150
153-SB-A12	5/22/1997	06-08	2.05 to 4.05	153-5B-A12-0608	Indeno(1,2,3-CD)pyrene	193-39-5	0.6	2	180
153-SB-A12	5/22/1997	06-08	2.05 to 4.05	153-SB-A12-0608	Naphalene	91-20-3	. 6	17	170
153-SB-A13	5/22/1997	02-04	5.73 to 7.73	153-SB-A13-0204	Hex Chromium	18540-29-9	20	NA	54.5J
153-SB-A13	5/22/1997	04-06	3.73 to 5.73	153-SB-A13-0406	Hex Chromium	18540-29-9	. 20	NA	34.4J
153-SB-A13	5/22/1997	08-10	-0.27 to 1.73	153-SB-A13-0810	Hex Chromium	18540-29-9	20	NA	2321
153-SB-A14	5/22/1997	08-10	-0.07 to 1.93	153-SB-A14-0810	Hex Chromium	18540-29-9	20	NA	116J
153-SB-A15	5/22/1997	08-10	1.2 to 3.2	153-SB-A15-0810	Hex Chromium	18540-29-9	20	NA	315
153-SB-A16	5/22/1997	08-10	1.14 to 3.14	153-SB-A16-0810	Arsenic	7440-38-2	19	19	331
1S3-SB-A16	5/22/1997	. 08-10	1.14 to 3.14	153-SB-A16-0810	Lead	7439-92-1	400	800	710J
153-SB-A16	5/22/1997	08-10	1.14 to 3.14	153-SB-A16-0810	Mercury	7439-97-6	23	65	398J .
153-SB-A16	S/22/1997	08-10	1.14 to 3.14	153-SB-A16-0810	Benzo(A)anthracene	56-55-3	0.6	2	1.1J
153-SB-A16	5/22/1997	08-10	1.14 to 3.14	1S3-SB-A16-0810	Benzo(A)pyrene	50-32-8	0.2	0.2	0.95J
153-SB-A16	5/22/1997	08-10	1.14 to 3.14	153-SB-A16-0810	Benzo(B)fluoranthene	205-99-2	0.6	2 .	1.5J
153-SB-A17	5/27/1997	02-04	7.72 to 9.72	153-SB-A17-0204	Hex Chromium	18540-29-9	20	NA	44.1J
153-SB-A18	5/27/ <b>1</b> 997	. 04-06	5.67 to 7.67	153-SB-A18-0406	Hex Chromium	18540-29-9	20	NA	42.2J
153-SB-A18	5/27/1997	8-10	1.67 to 3.67	153-SB-A18-0810	Hex Chromium	18540-29-9	20	NA	77.2J
153-SB-A19	5/27/1997	2-4	7.2 to 9.2	153-SB-A19-0204	Hex Chromium .	18540-29-9	20	NA	21.6J
153-SB-A20	5/27/1997	12-14	-3.08 to -1.08	153-SB-A20-1214	Hex Chromium	18540-29-9	20	NA	92.7J

#### Notes:

NJDEP Residential Direct Contact Soil Remediation Standards (RDCSRS) N.J.A.C. 7:26D (last revised 11/4/09).

NJDEP Non-Residential Direct Contact Soil Remediation Standards (NRDCSRS) N.J.A.C. 7:26D (last revised 11/4/09).

CASR#: Chemical Abstract Service Registry Number

J: indicates estimated value based on data validation

Sample locations and data from the initial RI (TTNUS November 1999).

Samples from recent additional RI delineation sampling not included as work is still in progress as of May 2010.

#### **EXHIBIT C**

C-1: Institutional Controls C-2: Engineering Controls

NJDEP Site No. 153 Former Morris Canal Block 1289.5, Lot E City of Jersey City, Hudson County, New Jersey

Exhibit C-1 includes a description of the deed notice as institutional control including monitoring and reporting requirements.

Exhibit C-2 includes a description of engineering controls consisting of clean fill, vegetative cover and/or pavement; operations and maintenance, monitoring and reporting requirements.

#### C-1 Deed Notice as Institutional Control

NJDEP Site No. 153 Former Morris Canal Block 1289.5, Lot E City of Jersey City, Hudson County, New Jersey

### (A) General Description:

- (1) The Property shown on Exhibit B-1 known as Block 1289.5, Lot E is a Restricted Area. The estimated size of the Restricted Area is approximately 86,000 square feet or approximately 2 acres.
- (2) Proper precautions must be taken (i.e., excavation or digging) that may penetrate the bottom of the engineering controls on the Restricted Area. See subsections 6A and 6B of the Deed Notice for directions on Alterations, Improvements, Disturbances, and Emergencies.
- (3) The restrictions will prevent contact with soils above the NJDEP Soil Remediation Standards.

### (B) Description of monitoring:

- (1) Annual visual inspections of the Restricted Area will be conducted to ensure that the engineering controls are good condition and to determine whether any disturbances of the soil in the Restricted Area may have resulted in unacceptable exposure to the soil contamination;
- (2) Annual visual inspections of the Restricted Area will be conducted to determine whether there have been any land use changes subsequent to the filing of this Deed Notice or the most recent biennial certification, whichever is more recent;
- (3) Annual visual inspections of the Restricted Area will be conducted to determine whether the current land use on the property is consistent with the restrictions in this Deed Notice;
- (4) A review will be conducted to determine if any newly promulgated or modified requirements of applicable regulations or laws apply to the site; and
- (5) A review will be conducted to determine if any new standards, regulations, or laws apply to the site that might necessitate additional sampling in order to evaluate the protectiveness of the remedial action which includes this Deed Notice. If necessary, this additional sampling will be performed.

### (C) Biennial certification items:

A monitoring report will be included in the biennial certification. Components of the monitoring report will include the following:

- A report of all conditions set forth in Deed Notice subparagraph 14C.i.(C) to assure that they have been adhered to, including evaluation of any available documents created as a result of changes in land use or incidents.
- A report that determines whether or not the land use at the site has remained consistent with the restrictions in the Deed Notice.
- A report that determines whether or not the Deed Notice continues to be protective of the public health and safety and of the environment.

## C-2 Engineering Controls Clean Fill, Vegetative Cover, Pavement Cap and Access Point Warnings

NJDEP Site No. 153 Former Morris Canal Block 1289.5, Lot E City of Jersey City, Hudson County, New Jersey

### (A) General Description:

- (1) Site 153 North: Engineering controls for this portion of the Property consist of the existing pavement cap which is approximately six (6) inches thick.
- (2) Site 153 South Lower Segment: Engineering controls for this portion of the Property include a nominal 24 feet wide, 1,150 feet long vegetated area from Danforth Avenue to the northern property limit of the adjacent Regnal Realty property (Block 1288.2, Lot 1) and a nominal 24 feet wide 425 feet long asphalt area from the Regnal Realty northern property limit to the Eden Wood Realty (Block 1275, Lot 4; Garfield Home Furnishing)/Jersey City Fields, LLC (Block 1285.5, Lot 1; The Home Depot) property limit. The vegetated cap area consists of 3 feet of clean soil with warning layer at the base and asphalt cap area consists of 12" of pavement surface on the top of 24" of granular fill with warning layer at the base. These areas were remediated in accordance with Interim Remedial Action Work Plan for Site 153 South Lower Segment submitted to NJDEP on October 15, 2009.
- (3) Site 153 South Upper Segment: Engineering controls for this portion of the Property consist of existing landscaped vegetation areas and four-inch thick asphalt cap that extends under a sloped landscaped soil berm to the adjacent Jersey City Fields, LLC (Block 1285.5, Lot 1; The Home Depot) property line. The asphalt layer is used as a sidewalk along Route 440 and provides an acceptable engineering control where it is in good condition. Existing soil vegetation areas and asphalt areas in degraded condition will be remediated and restored in accordance with the Interim Remedial Action Plan for Site 153 South Upper Segment submitted to NJDEP on April 22, 2010.
- (4) Site 153 Tract 2: Engineering controls for this portion of the Property located south of Danforth Avenue consists of the existing pavement cap which consists of base gravel aggregate and asphalt pavement approximately six (6) inches average thickness.
- (5) Access Point Warnings: Access point warning signs will be installed within sewer manholes on the Property to communicate the presence of and prevent contact with contaminated soils.
- (6) The objective of the Engineering Controls is to prevent direct contact with soils that are above the applicable NJDEP Soil Remediation Standards.

- (7) The Engineering Controls is intended to function as a barrier to underlying soils, which may be above the applicable NJDEP Soil Remediation Standards.
- (B) Description of the operation and maintenance:

Visual inspections of the Property will be performed annually to ensure that:

- (1) Each engineering control is in good condition and to ensure the integrity, operability, and effectiveness of each engineering control;
- (2) Each engineering control continues as designed and intended to protect the public health and safety and the environment;
- (3) Each alteration, excavation or disturbance of any engineering control is timely and appropriately addressed to maintain the integrity of the engineering control (also, see subsections 6A and 6B of this Deed Notice for directions on Alterations, Improvements, Disturbances, and Emergencies.)
- (4) The integrity of each institutional control is maintained so that the remedial action continues to be protective of the public health and safety and of the environment; and,
- (5) Records of the inspections are to be maintained as listed in Deed Notice subparagraph 14C.ii.(B)(5). Should the visual inspection indicate that other activities are necessary, those activities will be listed and executed.
- (6) A review of any new standards, regulations, or laws will be conducted to evaluate the protectiveness of the remedial action, which includes this Deed Notice. Should the review indicate that other activities are necessary, those activities will be listed and executed.

#### (C) Biennial certification items:

The monitoring report will be included in the biennial certification. Components of the monitoring report will include the following:

- A report of all conditions set forth in Deed Notice subparagraph 14(C).ii.(C) to ensure that they have been adhered to, including an evaluation to determine whether the Engineering Controls are continuing to meet their original objectives and intended functions.
- A report to determine whether the Engineering Controls continue to operate as designed.
- A report to determine whether the Engineering Controls continue to be protective of the public health and safety and of the environment.

#### EXHIBIT D

## **Consent Decrees as Institutional Controls**

D-1: Consent Decree Regarding Sites 79 and 153 South
D-2: Consent Decree Regarding Remediation of the NJCU Redevelopment Area

NJDEP Site No. 153 Former Morris Canal Block 1289.5, Lot E City of Jersey City, Hudson County, New Jersey

The Property subject to this Deed Notice is defined as Site 153 North and Site 153 South in the Consent Decree Regarding Sites 79 and 153 South and the Consent Decree Regarding Remediation of the New Jersey City University (NJCU) Redevelopment Area, which are attached hereto and were entered as an order of the Court in the following consolidated actions JCMUA v. Honeywell International Inc., D.N.J., Civ. No. 05-05955; JCIA v. Honeywell International Inc., D.N.J., Civ. No. 05-5993; and Hackensack Riverkeeper, Inc. v. Honeywell International Inc., D.N.J., Civ. No. 06-22.

The Consent Decrees restrict the transfer, use and development of the Site 153 South and North portions of the Property without further remediation pursuant to the terms of the Consent Decrees. To the extent that there is any conflict or inconsistency between the terms of this Deed Notice and the terms of the Consent Decrees, the Consent Decrees shall govern. To the extent that any action to be taken pursuant to this Deed Notice is in conflict with or inconsistent with the Consent Decrees, the Consent Decrees shall govern.

# APPENDIX E

EXAMPLE ANNUAL/QUARTERLY INSPECTION FORM

I. Site Information								
Site Name:	SA5 NJCU- West Campus							
NJDEP Site Number:	90, 184							
Block/Lot Numbers:	Block 21902, Lots 14, 13, 2, and 3 (formerly Block 1286, Lots 5 and 6D; Block 1286.5, Lots 1 and 2)							
	Annual Inspection: Date:							
Date of Inspection:	Quarterly Inspection: Date:							
Inspected By:								
II. Gener	al Information							
Site Redevelopment Status:								
Number of Persons Working at Site:	3 (security guards)							
Building Owner and Address:	Comments/Status							
NJCU – Main Campus (property owner) 2039 Kennedy Blvd Jersey City, NJ 07305								
NJCU – West Campus a. Commercial AOC – Block 6	No buildings; current parking lot							
NJCU – West Campus b. Commercial AOC – Block 7	No buildings; current parking lot							
Tenants Name(s) and Address:	Comments/Status							
a. Block 6	No buildings; current parking lot							
b. Block 7	No buildings; current parking lot							

Current Site Use: (Plant, Warehouse, Vacan	t, etc.):	Parkin	Parking Lot			
Summary of Previous Insp	pections:					
III	I. On-Site Do	cuments 8	Records			
D	Readily	Up to	NT/A	D		
Description O M Description	available	date	N/A	Remarks		
O&M Documents:  LTMP	X			Revisions in process		
Worker Training Manual	X			Revisions in process		
As-built drawings	X			Revisions in process		
Maintenance logs	X					
OM Manual-Filter Station	X					
Site Health & Safety Plan:						
Contingency Plan/						
Emergency response plan	X					
O&M and OSHA Training	Records:					
O&M and OSHA Training Records	X					
Permits and Service Agre	ements:					
TWA Permit	X					
PVSC Discharge Permit	X					
NJDEP RA Permit – Soil	X					
	IV. Institu	ıtional Con	trols			
Status of Deed Notice						
Description	Yes	No	N/A	Remarks		
Site conditions imply	200					
Institutional Controls not						
properly implemented						
Site conditions imply						
Institutional Controls not						
being fully enforced						

	nnial Certification Reports to-date	X				
	lations have been reported					
	vious suggested correction					
Otl	ner problems or suggestio	ns:				
Nor	ne					
		٧.	Site C	onditio	ns	
		Iı	nspect	ted	Comment	s, Field Observations
						urements (Dimensions
	Dagawintian	Vas	NI.	NT/A	_	th of Disturbance of
	Description	Yes	No	N/A	Cap),	Reference Photo #
Pay	vement cap area					
a.	Chromium Remedy (Check for cracking, spalling, and potholes)					
b.	Differential Settlement (Check for settlement or subsidence)					
c.	Disturbance (Check for disturbance e.g. construction or utility repair, etc.)					
		I,	nspect	ted		s, Field Observations
			Ispee	icu -		urements (Dimensions th of Disturbance of
	Description	Yes	No	N/A	_	Reference Photo #
Veg	getative cap area				• • • • • • • • • • • • • • • • • • • •	
a.	Disturbance (Check for disturbance e.g. construction or utility repair, etc.)					
b.	Surface Grade (Check for sign of erosion, settlement or subsidence)					

c.	Vegetative Cover (Check for missing vegetative cover or soil erosion, size of trees/shrubs, tree roots impacting nearby pavement)			
d.	Burrowing (check for animal borrowing)			
Otl	ner			
a.	Utility line (Check for any disturbance due to development of area or utility repair)			
b.	Manholes/Signage (Check for any disturbance and/or damage)			
c.	Building Exterior (Once Building 7 Constructed in Commercial AOC)		X	

VI. Groundwater Monitoring Well Records									
Monitoring	Monitoring Wells								
			Prop	only	т	Routinely			
Descrip	tion	se	_	Locked		sampled	Conditio	on	Remarks
Monitoring v						<u>,</u>			
Groundwater Level Record									
Descri	ption			eadily ailable	lι	Up to date	N/A		Remarks
Groundwat						X			
measureme									
Groundwat	ter Leve	1 M	easure	ement:					
				Depth	fro	om TIC to			
									Remarks: Calibration data found on
Well ID				Water		Bottom	Measured		Instrument
Location	Date	+	Time	(feet)		(feet)	by:	+	Calibration Record
184-MW-04 184-MW-05		+						$\dashv$	
184-MW-06		$\top$						_	
Sump A									
Sump B									
PZ-05									
PZ-06									
VII. O	verall O	bse	rvatio	ns on Rer	ne	edy Implem	entation 8	k Si	ite Conditions

# Site 153 North Inspection Report

I. Site Information								
Site Name	SA-5 Site 153 North Segment							
NJDEP Site Number:	153							
Block/Lot Numbers:	Block 21902, Lot 1							
Block/Lot Numbers:	(formerly Block 1289.5, Lot E)							
	Annual Inspection: Date:							
Date of Inspection:	Quarterly Inspection: Date:							
Inspected By:								
II. Gener	ral Information							
Site Status:	Utility Easement							
Number of Persons Working at Site								
(if applicable):	None							
Building Owner and Address:	Comments/Status							
Honeywell (property owner) 101 Columbia Pike Morristown, NJ 07960	No buildings onsite							
Tenants Name(s) and Address (if applicable):	Not applicable							
Current Site Use:								
(Plant, Warehouse, Vacant, etc.):	Vacant							
Summary of Previous Inspections:								

# Site 153 North Inspection Report

III. On-Site Documents & Records								
Description	Readily available	Up to date	N/A	Remarks				
O&M Documents:			.n	•				
LTMP	X			Revisions in progress				
Worker Training Manual	X			Revisions in progress				
As-built drawings	X							
Maintenance logs	X							
Site Health & Safety Plan	n:							
Contingency Plan/ Emergency response plan	X							
O&M and OSHA Trainin	g Records:							
O&M and OSHA Training Records	X							
Permits and Service Agr	eements:							
None			X					
	IV. Institut	ional Cont	rols					
Status of Deed Notice:								
Description	Yes	No	N/A	Remarks				
Site conditions imply								
Institutional Controls not								
properly implemented								
Site conditions imply Institutional Controls not								
being fully enforced								
Biennial Certification Repo	rts							
up-to-date								
Violation have been reporte	ed							
Previous suggested correcti								
made								
Other problems or sugge	estions:							

## Site 153 North Inspection Report

	V. Site Conditions								
		Iı	nspect	ted	Comments, Field Observations and Measurements (Dimensions and Depth of Disturbance of				
	Description	Yes	No	N/A	Cap), Reference Photo#				
Par	vement cap area		T .						
a.	Chromium Remedy (Check for cracking, spalling, and potholes)								
b.	Differential Settlement (Check for settlement or subsidence)								
c.	Disturbance (Check for disturbance e.g. construction or utility repair, etc.)								
		Inspected			Comments, Field Observations and				
					Measurements (Dimensions and Depth of Disturbance of				
	Description	Yes	No	N/A	Cap), Reference Photo#				
Ve	getative cap area								
a.	Disturbance (Check for disturbance e.g. construction or utility repair, etc.)			X	N/A				
b.	Surface Grade (Check for sign of erosion, settlement or subsidence)			X	N/A				
c.	Vegetative Cover (Check for missing vegetative cover or soil erosion, size of trees/shrubs, tree roots impacting nearby pavement)			X	N/A				
d.	Burrowing (check for animal borrowing)			X	N/A				

### Site 153 North Inspection Report

Oth	nor									
a.	Utility l (Check t disturba	for any ance due t ment of a								
b.	(Check t	ance and/								
c.	Building	g Exterior	C			X	N/	A		
		V	I. Ground	dwater I	Mon		Vel	1 Recor	Чe	
									us	
Mo	nitoring	Wells n	o monitor	_				<u>h</u>		
	Descrip	tion	Prop secured.	-		Routinely sampled	7	Condi	tion	Remarks
	nitoring v		sccurcu	Locked	+ '	sampica		Conui	01011	N/A
Gro	oundwat	er Eleva	tion Rec	ord						
	Descri	ption		eadily ailable	τ	J <b>p to dat</b>	e	N/A		Remarks
	undwate asuremer	r Elevation t record	on							N/A
Gro	oundwat	er Eleva	tion Mea	sureme	nt:					
				Deptl	h fro	om TIC to	0			Remarks:
	ell ID cation	Water			Bottom (feet)	ı	Measure d by:		Calibration data found on Instrument Calibration Record	
	N/A	N/A	N/A	N/A		N/A		N/A	1	N/A
•	VII. Overall Observations on Remedy Implementation & Site Conditions									

### APPENDIX F

NJDEP REMEDIAL ACTION PROTECTIVENESS BIENNIAL CERTIFICATION FORM



## **New Jersey Department of Environmental Protection**Site Remediation Program

### **REMEDIAL ACTION PROTECTIVENESS / BIENNIAL CERTIFICATION FORM - SOIL**

☐ LSRP ☐ Subsurface Evaluator (UHOT)

**Date Stamp** (For Department use only)

		7
SECTION A. SITE NAME AND LOCATION		
Site Name:		
List all Al/As		
Street Address:		
Municipality:		
County:	Z	ip Code:
Program Interest (PI) Number(s):		
Municipal Block and Lot Numbers of the entire	e Site:	
SECTION B. FEES		
<ul><li>Soil Remedial Action Protectiveness/E</li><li>Soil Remedial Action Protectiveness/E</li></ul>		,
SECTION C. FEE BILLING CONTACT PER	SON	
☐ Changed Since Last Submission	Effective Date of Change:	
Business Name:		
		of Contact:
Title:		
Phone Number:	Ext.:	Fax:
Mailing Address:		
Municipality:	State:	Zip Code:
Email Address:		
SECTION D. CURRENT OWNER OF THE S		
☐ Changed Since Last Submission		
☐ If same as Person Responsible for Mo	onitoring the Protectiveness	
Full Legal Name of the Owner:		
		of Contact:
Title:		
Phone Number:		
Mailing Address:		
Municipality:		
Email Address:		

SE	CTION E. CURRENT OPERATOR OF TH							
	Changed Since Last Submission Effective Date of Change:							
	If same as Person Responsible for Monitoring the Protectiveness of the Remedial Action (Section K), check box and proceed to the next section.							
Ful	ll Legal Name of the Operator:							
Fire	st Name of Contact:	Last Name of	Contact:					
Titl	tle:							
Ph	one Number:	Ext.:	Fax:					
Ма	iling Address:							
Mu	nicipality:	State:	Zip Code:					
Em	nail Address:							
SE	CTION F. CURRENT LESSEE OF THE S	SITE						
	☐ Changed Since Last Submission							
	If same as Person Responsible for Mocheck box and proceed to the next se	onitoring the Protectiveness of						
Fu	II Legal Name of the Lessee:							
Fir	st Name of Contact:	Last Name of	Contact:					
Titl	e:							
Ph	one Number:	Ext.:	Fax:					
Ма	illing Address:							
	ınicipality:							
Em	nail Address:							
SF	CTION G. DEED NOTICE/DECLARATIO	N OF ENVRONMENTAL RES	STRICTION (DER) INFORMATION					
	Provide the filing date of each Deed Notice		• •					
2.	For each Deed Notice/DER provide the B was filed in the county recording office:							
	Book and Page Numbers:							
3.	Since the Deed Notice/DER was filed or t	the last submittal of the Soil Re	emedial Action					
0.	Protectiveness/Biennial Certification Forn Block and Lot number(s) of the Deed Not	n, whichever is most recent, di	d the Municipal	□No				
	If "Yes," attach a current Tax Map of the property and list the former and new Municipal Block and Lot numbers of the Deed Notice/DER below:							
	Former Municipal Block and Lot Numb	er(s):						
	New Municipal Block and Lot Number(	s):						
4.	Is this form being submitted pursuant to a If "No", submit a completed Soil Remedia			□No				
5.	Did you provide hard copies of this form t and county in which the site is located; th municipality and county in which the site operator of the site; the Pinelands Comm applicable?	e local, county and regional he is located; each current owner hission as applicable; and the F	ealth department for each of the site; each current Highlands Commission as	□No				
6.	Did you provide to NJDEP copies of this f			_ □ No				
7.	Is this Deed Notice/DER for Historic Fill m	naterial at the site?		☐ No				

8.	If Historic Fill material is impacting the ground water, has the CEA/WRA Fact Sheet Form been submitted to the NJDEP?								
9.	Have you evaluated all relevant Soil Remediation Standards and guidance related to soil that have been modified subsequent to the filing of the Deed Notice/DER or the last submittal of the Soil Remedial Action Protectiveness/Biennial Certification Form, whichever is more recent?								
10.	10. Has the Deed Notice/DER restricted area been accurately mapped on NJ-GeoWeb?								
SE	CTION H. LAND USE, C	CHANGES, AND DISTURBA	ANCES						
1	` '	e Deed Notice/DER was File							
Ļ	Industrial	Child Care Facility	Park or Recreational Use	Other:					
L	Residential Commercial	☐ Hospital ☐ Landfill							
Ė	School	Agricultural	☐ Road/Right of Way						
2.	Current Site Use(s) (ched	ck all that apply)	_ ,						
	] Industrial	☐ Child Care Facility	☐ Park or Recreational Use	Other:					
	Residential	Hospital	☐ Vacant						
Ļ	Commercial	Landfill	Government Facility						
L	School	Agricultural	Road/Right of Way						
3.		(s), If Known (check all that	· · · · · · · · · · · · · · · · · · ·	□ Future cite use unknown					
	☐ Industrial ☐ Residential	☐ Child Care Facility ☐ Hospital	☐ Park or Recreational Use☐ Vacant	☐ Future site use unknown ☐ Other:					
F	Commercial	Landfill	Government Facility	Other:					
Ē	School	Agricultural	☐ Road/Right of Way						
4.		operations and the status of ial, school, or licensed child	f any planned future land use(s) fo care facility:	or the site, particularly if the					
5.			nittal of the Soil Remedial Action r is most recent, has the site use o	changed					
	If "Yes," indicate the type	of remedy used:							
	<del>_</del> ·	y pursuant to the NJDEP's P on at Schools, Child Care Ce	Presumptive Remedies enters, and Residences. [N.J.A.C.	7:26E- 5.3]					
	Briefly describe the p	resumptive remedy:							
	<ul><li>☐ Alternate Remedy pre</li><li>☐ Unrestricted Use Rer</li></ul>		Attach a copy of the NJDEP's pre-	approval letter.					
6		•	ge pending?	Yes No					
٥.		the zoning change or the per							
	•								

	Have you conducted periodic inspections pursuant to N.J.A.C disturbances of the Remedial Action/engineering control(s) had Deed Notice/DER was filed or the last submittal of the Soil Residential Certification Form, whichever is more recent?	eve taken place since the emedial Action Protectiveness/	□No
	the Deed Notice/DER was filed or the last submittal of the So Protectiveness/Biennial Certification Form, whichever is more	il Remedial Action	□No
	If "Yes,":		
	a) Provide the following information:		
	Date of Disturbance: Duration of	of Disturbance: Months Days	
	Date NJDEP Hotline contacted:	Hotline Incident Number assigned:	
	Describe the disturbance:		
	b) Was the Remedial Action/engineering control(s) restored in the Deed Notice/DER?  If "No," briefly describe the reasons why:	I to the conditions stated	□No
9.	Check the appropriate box(es) to indicate if any of the follow control(s) <b>not</b> protective of public health, safety and of the end and a have been modified subsequent to the filing of the Deed of the Soil Remedial Action Protectiveness/Biennial Cerlin A change in property use since the Deed Notice/DER will A zoning change or the pending zoning change;  Land disturbance(s) of the engineering control(s).	nvironment (check all that apply):  nd guidance related to soil that  Notice/DER or the last submittal  tification Form, whichever is more recent;	g
	If any of the boxes above are checked the Person Responsil (the permittee/co-permittee) shall modify the Remedial Action Termination Document for the existing Deed Notice/DER and with supporting documentation (i.e., a Remedial Action Reported in the permit as necessary pursuant to N.J.A.C. 7:26C-7.8(d)2.	n, revise the Deed Notice (i.e., submit a Deed Noti d a new Deed Notice for the NJDEP's approval/sig	ce nature
SE	ECTION I. VAPOR INTRUSION		
1.	Are volatile organic compounds included in the Deed Notice/I ff "Yes," complete this section, otherwise proceed to the next		□No
2.	Were there any changes in property use that increased the ri	sk of vapor intrusion? Yes	☐ No
3.	Did you investigate the vapor intrusion pathway?	Yes	☐ No
	Attach a scaled site map indicating the location of all	structures investigated for vapor intrusion.	
	b) Did the investigation indicate that an Immediate Envir condition exists?	onmental Concern (IEC)	□No
	If "Yes," provide the date of IEC Contaminant Source	Control Report:	

	c)	Did the investigation indicate that a Vapor Concern (VC) condition exists?		☐ Yes	☐ No
		If "Yes," provide the date of VC Mitigation Response Action Report:	_		
	d)	Was public notification conducted to notify all applicable parties of the increased vapor intrusion risk?	.∐ Yes	□No	□ N/A
4.		a written explanation of either how the vapor intrusion pathway was investigated or the contract pathway.	the reasons	s for not	evaluating
	tne vap	or intrusion pathway.			
5.		ny vapor intrusion engineering controls/mitigation systems been installed as a result soil contamination?		☐ Yes	□No
	If "Yes,	indicate the type of engineering control that was implemented: (check all that apply)	1		
		Subsurface Depressurization System			
		Subsurface Ventilation System			
		Soil Vapor Extraction System  IVAC Positive Pressure			
		Other (specify):			
		the Operation, Maintenance, and Monitoring (OMM) Plan for the vapor intrusion engingles) both in paper and electronically (in "MS Word" file format). The OMM Plan should			nitigation
	building	g(s) and/or structure(s) and vapor intrusion engineering control(s)/mitigation system(s			e.g.,
	active	or passive), including the address and block and lot of each impacted property.			
		J. FINANCIAL ASSURANCE			
1.		he Remedial Action/ Deed Notice/DER include an engineering control?		Yes	☐ No
		" proceed to the next section.			
2.		oth the "Person Responsible for Conducting the Remediation" and the current propert exempt from establishing Financial Assurance pursuant to N.J.A.C. 7:26C-7.10(c)?.		Yes	□No
	If "Ye	s," check the exemptions that apply, and then proceed to the next section.			
		son Responsible Current Conducting the Owner of			
	Rei	mediation – the Site –			
	Co-	Permittee Co-Permittee			
		Government entity A person not liable pursuant to the Spill Act that			
		purchased contaminated property before May 7, 2009			
		☐ A person that conducted remediation at their primary or secondary residence			
		Owner or operator of a child care center			
		Public school or private school Owner or operator of a small business responsible for			
		conducting remediation at the location of the business			
	If "No	"- If either entity is not exempt, then establishment of the full amount of the Financia by the non-exempt permittee(s)- attach a completed Remediation Cost Review a			uired
3.		current owner of the site either a homeowner association or a condominium association to the New Jersey Common Interest Association Act, N.J.S.A. 46:8A-1 et seq.?		Yes	□No
	of the	," and the association is identified in Section D of this form, attach a copy association's annual budget that includes funds for the operation, maintenance, and bring of the engineering control(s) at the site.			

SECTION K. PERSON RESPONSIBLE FOR MONITOI INFORMATION AND CERTIFICATION	RING THE P	ROTECTIVENESS	OF THE REMEDIAL ACTION
Full Legal Name of the Person Responsible for monitoring the protectiveness of the Remedial Action:			
Representative First Name:	Re	presentative Last N	lame:
Title:			
Phone Number:			-ax:
Mailing Address:			
Municipality:	State:		Zip Code:
Email Address:			
Relationship to the Site (check all that apply)			
☐ I am the current Owner ☐ I am the current Operator ☐ I am the current Lessee ☐ I am the Person who conducted the remediation ☐ I am the Permittee ☐ I am the Co-Permittee  This certification shall be signed by the person responsible	ble for submi		
Certification Form in accordance with the Administrative N.J.A.C. 7:26C-1.5(a).	Requiremen	its for the Remedia	tion of Contaminated Sites rule at
I certify under penalty of law that I have personally examall attached documents, and that based on my inquiry of information, to the best of my knowledge, I believe that that there are significant civil penalties for knowingly subcommitting a crime of the fourth degree if I make a writte that if I knowingly direct or authorize the violation of any	f those individe the submitted omitting false on false state	duals immediately r I information is true , inaccurate or inco ment which I do no	responsible for obtaining the e, accurate and complete. I am aware implete information and that I am et believe to be true. I am also aware
I also understand that engineering and institutional contr protective of public health and safety and the environme		evaluated and maii	ntained to ensure they remain
Based upon the information provided herein, I hereby ce engineering and/or institutional controls remains protecti			
Signature:		Date	:
Name/Title:			

SECTION L. LICENSED SITE REMEDIATION PRO	OFESSI	ONAL INFORMATION AND STATEMENT
LSRP ID Number:		
		Last Name:
Phone Number:	Ext:	Fax:
Mailing Address:		
Municipality:	State:	Zip Code:
Email Address:		
This statement shall be signed by the LSRP who is Section 30 b.2.	submittii	ng this notification in accordance with SRRA Section 16 d. and
I certify that I am a Licensed Site Remediation Profe New Jersey. As the Licensed Site Remediation Prof		authorized pursuant to N.J.S.A. 58:10C to conduct business in I of record for this remediation, I:
[SELECT ONE OR BOTH OF THE FOLLOW	ING AS	APPLICABLE]:
directly oversaw and supervised all of the	referenc	ed remediation, and\or
personally reviewed and accepted all of th	e refere	nced remediation presented herein.
I believe that the information contained herein, and	including	g all attached documents, is true, accurate and complete.
		t the remediation conducted at this site, as reflected in this nt with, the remediation requirements in N.J.S.A. 58:10C-14.
knowledge and skill ordinarily exercised by licensed	site ren	e exercise of reasonable care and diligence, and by applying the nediation professionals practicing in good standing, in ersey at the time I performed these professional services.
representation or certification in any document or in	formatio s, includi	ely, knowingly or recklessly submitting false statement, in submitted to the board or Department, etc., that there are ing license revocation or suspension, fines and being punished e.
LSRP Signature:		Date:
LSRP Name/Title:		
Company Name:		
	No	Changes To Contact Information Since Last Submission

Completed forms should be sent to:

Bureau of Case Assignment & Initial Notice Site Remediation Program NJ Department of Environmental Protection 401-05H PO Box 420 Trenton, NJ 08625-0420

### I certify under penalty of law that the work was performed under my oversight and I have reviewed the report and all attached documents, and the submitted information is true, accurate and complete in accordance with the requirements of N.J.A.C. 7:14B and N.J.A.C. 7:26E. I am aware that there are significant civil and criminal penalties for submitting false, inaccurate or incomplete information including fines and/or imprisonment. UST Cert. No.: Name: Firm's UST Cert. Number: Firm: Firm Address: State: Zip Code: \_\_\_\_ Municipality: Ext: \_\_\_\_\_ Fax: \_\_\_\_ Phone Number: Email Address: Signature: Date: No Changes To Contact Information Since Last Submission $\square$

Completed forms should be sent to:

Bureau of Case Assignment & Initial Notice Site Remediation Program NJ Department of Environmental Protection 401-05H PO Box 420 Trenton, NJ 08625-0420

SECTION L. SUBSURFACE EVALUATOR INFORMATION AND STATEMENT

### APPENDIX G

SUBSURFACE WORK AUTHORIZATION FORM/DIGGING AND EXCAVATION PERMIT – NJCU WEST CAMPUS CHROMIUM REMEDY

NJCU West Campus - Chromium Remedy

Prior to Perform	ing Work	(Completed by	Completed by Contractor)			Permit ID #:			
Project Name:									
Request Date:	Est. Start Date: Est. Duration:								
General Work Description:				·					
Depth of Digging/Ex	cavation:				Developer:				
<b>Contractor Perform</b>	ing Work:								
Contractor Contact:					Phone No.:				
NJCU Project Conta	ict:				Phone No.:				
Location of Work:		☐ Commercial		idential A					
(WTM), have distribu	ited the WTM to		e work, and that perso	onnel either si	pervising or perfo	received a copy of the V rming the work in the Co			
Prior to Perform	ing Work	(Completed by	NJCU and Hor	neywell)					
Commercial Are	a Work <sup>1</sup>	Yes 🗌 No 🗌							
	Contact Ho	neywell to review p	roposed work act	ivity.					
	Provide dra	awings showing pro	posed subsurface	work or de	sign drawings	(if applicable).			
	•	roject meeting to re				-			
Yes 🗌 No 🗌				neering co	ntrols? If yes, re	eview deed notice re	equirements for		
Yes ☐ No ☐		es, restoration, notifice notified per Deed	• •	timated dat	e of notification	ı.			
Yes No		nd Owner/Tenants t							
		date of notification:		•					
Residential Area	Work <sup>2</sup>	Yes 🗌 No 🗌							
Does the proposed	work extend	d deeper than 4 ft l	below the site ele	evations or	n Figure 1 (Dig	Permit Guidance	Drawing, 3/7/2016)		
Yes □	Contact Ho	neywell to review p	roposed work act	ivity.					
	-	if proposed work wi				pervision, coordinato prevent commingli	ion with Honeywell. ng or will require		
No □	Proceed wi	th work with no furt	her input from Ho	neywell.					
Field Work Phas	e (Prior to	Digging) (Con	npleted by NJC	CU and H	oneywell)				
Honeywell field of	versight or c	contractor	Yes 🗌 - co	ordinate w	th Honeywell re	epresentative.			
coordination req			No ☐ - proceed with work/no further input from Hone				ell.		
Will the project in	nvolve excav	ation and offsite	Yes 🗌 - co	ordinate w	th Honeywell re	epresentative.			
disposal of chror		ation and onoito	<b>No</b>	oceed with	th work/no further input from Honeywell.				
	HONEYWE	LL AND OWNER (				EED WITH WORK.			
Comments (Com	Comments (Completed by Contractor, NJCU and Honeywell)								
Contractor Signatur	e:				Date:				
Owner (NJCU) Sign	ature:				Date:				
Honeywell Signatur	e:				Date:				

**COMPLETE PAGE 1 BEFORE FIELD WORK COMMENCES** 

Page 1 of 2 Rev. 10/20/2016

NJCU West Campus - Chromium Remedy

### COMPLETE THIS SECTION ONLY IF THERE ARE DESIGN OR FIELD CHANGES

Field Work Changes (Com	pleted by Contractor, NJCU	and Honeywell)					
IN THE EVENT OF ANY DESIGN OR FIELD CHANGES DURING WORK IMPLEMENTATION, PROVIDE A BRIEF DESCRIPTION OF DESIGN AND/OR FIELD CHANGE AND OBTAIN HONEYWELL AND OWNER (NJCU) APPROVAL TO PROCEED WITH WORK.							
Describe Changed Conditions (Completed by Contractor, NJCU and Honeywell)							
	1						
Contractor Signature:		Da					
Owner (NJCU) Signature:		Da					
Honeywell Signature:		Dar	ite:				
co	OMPLETE THE SECTION BEL	OW AFTER WORK	IS COMPI	LETE			
Post-Work Phase/Closeou (Completed by Contractor, N		cial Area					
Actual Start Date:		Actual Finish Date:					
Actual NJDEP Notification Date:		Actual Plaintiff Notificati	ion Date:				
1. Compile representative	e photographs showing work progr	ess, restoration of engi	ineering cor	ntrols.			
2. Prepare as-built figure	or other appropriate drawing(s) sh	nowing work area, relev	ant site fea	tures.			
3. Prepare and submit de	eed notice disturbance report.						
Post-Work Phase/Closeou (Completed by NJCU and H		tial Area					
☐ Prepare follow-up report ar	nd/or figure if needed to document	work activities.					
HONEYWE	LL AND OWNER (NJCU) SIGN-O	FF REQUIRED AT CO	MPLETION	N OF WORK.			
Comments (Completed by	Contractor, NJCU and Hone	ywell)					
Contractor Signature:		Da	ite:				
Owner (NJCU) Signature: Date:							

### Notes:

(1) Commercial Area Work:

Honeywell Signature:

• Field verification of the exact location of permanent remedy components including the warning layer and liner is required in all intrusive activities within the commercial area.

Date:

- Mechanical digging is restricted within the commercial area. Excavation greater than 12 inches below existing grade or within 12 inches of cap
  materials (i.e., at or below warning layer) must be performed using soft dig techniques or other method approved by Honeywell.
- Driving of fence posts or use of drilling/Geoprobe is also restricted within the commercial area and shall not be initiated unless the approach is approved by Honeywell.
- (2) Residential Area Work:

The attached Figure 1 (Dig Permit Guidance Drawing, dated 3/7/2016) is intended for guidance purposes only. Actual requirements for soil management will be determined prior to field work mobilization. Finished grade elevations shown on Figure 1 are based on drawing entitled "New Jersey City University – West Campus Redevelopment – Overall Grading Plan," Drawing Number 21.00, dated 16 September 2010, by Langan Engineering & Environmental Services, 619 River Drive, Elmwood Park, NJ 07407.

Page 2 of 2 Rev. 10/20/2016



### APPENDIX H

SUBSURFACE WORK AUTHORIZATION FORMS/DIGGING AND EXCAVATION PERMIT – SITE 153 FORMER MORRIS CANAL

### **APPENDIX H-1**

SITE 153 DIG PERMIT FOR WORK BY BMUA

Site 153 Morris Canal - Chromium Remedy - Work Performed by BMUA

<b>Prior to Perforr</b>	ming Wor	k (Comple	ted by BMUA or C	ontrac	tor)		
Project Name:							
Request Date:		Est. Start Date: Est. Duration:					
General Work Description:							
Depth of Digging/l	Excavation	:					
Contractor Perform	ming Work:	:					
Contractor Superv	visor:				Phone No.:		
BMUA Project Cor	ntact:				Phone No.:		
Location of Work:	•	☐ Site 15	3 North (next to NJC	U)	☐ Site 153 S	outh	
<b>Prior to Perforr</b>	ning Wor	k1 (Comple	eted by BMUA and	d Hone	ywell)		
	Contact Ho	oneywell to re	eview proposed work	activity.			
	Provide dra	awings show	ing proposed subsurf	ace work	k or design dra	awings (if applicat	ole).
	Schedule p	oroject meeti	ng to review proposed	d work a	nd coordinatio	n with Honeywell.	
Yes 🗌 No 🗌	Does prop	osed work in	volve disturbance to	engineer	ing controls? I	f yes, review dee	d notice
			pances, restoration, n Manual and Standar				orkers receive and
Yes ☐ No ☐		_	er Deed Notice. Esti	-	_		
Yes No	Plaintiffs to	be notified i	f applicable per Cons				
Field Work Pha		date of notifi	cation: g) (Completed by	DIMIIA	and Hanava	woll)	
	•					,	
Honeywell field coordination re-		r contractor	ntractor  Yes  - coordinate with Honeywell representative.  No  - proceed with work/no further input from Honeywell.				
	1		-			-	neyweii.
<ol><li>Will the project offsite disposal</li></ol>					•	Il representative.	
onsite disposal						her input from Ho	neywell.
			IUA APPROVAL RE			D WITH WORK.	
Comments (Co	mpleted b	y Contract	or, BMUA and Ho	neywel	l)		
0					Data		
Contractor Signat BMUA Signature:	ure:				Date:		
Honeywell Signature.	uro.				Date:		

**COMPLETE PAGE 1 BEFORE FIELD WORK COMMENCES** 

Page 1 of 2 Rev. 20151015

Site 153 Morris Canal - Chromium Remedy - Work Performed by BMUA

### COMPLETE THIS SECTION ONLY IF THERE ARE DESIGN OR FIELD CHANGES

Field Work Changes (Completed by Contractor, BMUA and Honeywell)

Comments (Completed by Contractor, BMUA and Honeywell)

	<u> </u>						
	N AND/OR FIELD CHANGE A	DURING WORK IMPLEMENTA IND OBTAIN HONEYWELL AN VITH WORK.					
<b>Describe Changed Cond</b>	litions (Completed by Cor	ntractor, BMUA and Honey	/well)				
Contractor Signature:		Date:					
BMUA Signature:		Date:					
Honeywell Signature:		Date:					
COMP	LETE THE SECTION BELO	W AFTER WORK IS COMP	LETE				
Post-Work Phase/Closed (Completed by Contractor							
Actual Start Date:		Actual Finish Date:					
Actual NJDEP Notification Date: Actual Plaintiff Notification Date:							
1. Compile representat	ive photographs showing work	progress, restoration of engine	ering controls.				
2. Prepare as-built figur	re or other appropriate drawing	(s) showing work area, relevant	t site features.				
3. Prepare and submit	deed notice disturbance report						

### Notes:

(1) Field Work Restrictions:

**Contractor Signature:** 

**Honeywell Signature:** 

**BMUA Signature:** 

• Field verification of the exact location of remedy components including the warning layer and liner (where present) is required in all intrusive activities.

Date:

Date:

Date:

 Mechanical digging is restricted. Excavation within 12 inches of the force main or warning layer (where present) must be performed using soft dig techniques or other method approved by the BMUA and Honeywell.

HONEYWELL AND BMUA SIGN-OFF REQUIRED AT COMPLETION OF WORK.

• Driving of fence posts or use of drilling/Geoprobe is also restricted and shall not be initiated unless the approach is approved by Honeywell.

Page 2 of 2 Rev. 20151015

### APPENDIX H-2

SITE 153 DIG PERMIT FOR WORK BY NON-BMUA ENTITIES

Site 153 Morris Canal – Chromium Remedy – Work Performed by Non-BMUA Entities

Prior to Perfor	rming \	ning Work (Completed by Honeywell)								
Project Name:										
Request Date:				Est. Start Date:				Est. Duration:		
General Work Description:										
Depth of Digging	/Excava	tion:								
Contractor Perfo	rming W	/ork:								
Contractor Supe	rvisor:		•			Phone N	o.:			
Utility Contact:						Phone N	0.:			
Location of World	<b>(</b> :		Site 153	3 North (next to NJC	U)	Site 15	3 Sc	outh		
Prior to Perfor	rming \	Nork <sup>1</sup>	(Comple	eted by Honeywel	l)					
	Honey	well ar	nd contract	tor to review propose	d work a	ctivity.				
	Contra	actor to	provide d	rawings showing prop	osed su	bsurface w	ork	or design drawin	gs (if applicable).	
	Sched	lule pro	ject meeti	ng to review propose	d work a	nd coordin	ation	requirements.		
Yes 🗌 No 🗌				volve disturbance to						
				pances, restoration, r Manual and Standar					orkers receive and	
Yes 🗌 No 🗌			ū	er Deed Notice. Est		•				
Yes 🗌 No 🗌				be notified if applicat	ole per Co	onsent Dec	ree	requirements.		
Field Work Ph			te of notific	cation: g) (Completed by	Honey	well and	Cor	ntractor)		
	•							representative.		
Honeywell fiel coordination r			oniracioi	<del></del>		•		ner input from Ho	nevwell	
0 \ \\ \\ \\ \\ \\ \\ \\ \\ \\ \\ \\ \\			- (	•				representative.		
<ol><li>Will the project offsite disposa</li></ol>						•		ner input from Ho	nevwell	
				<u></u>				·		
HONEYWELL AND CONTRACTOR APPROVAL REQUIRED TO PROCEED WITH WORK.  Comments (Completed by Contractor, BMUA and Honeywell)										
Comments (C	ompiet	ou by	Contract	or, bivion and ric	i i cy w ci	')				
Contractor Signa	iture:					Date	<b>)</b> :			
Honeywell Signa						Date	<b>2</b> :			

**COMPLETE PAGE 1 BEFORE FIELD WORK COMMENCES** 

Page 1 of 2 Rev. 20151015

Site 153 Morris Canal – Chromium Remedy – Work Performed by Non-BMUA Entities

### COMPLETE THIS SECTION ONLY IF THERE ARE DESIGN OR FIELD CHANGES

Fleid Work Changes (Col	mpieted by Honeywell and	d Contractor)	
		OBTAIN HONEYWELL	MENTATION, PROVIDE A BRIEF LAPPROVAL TO PROCEED WITH
<b>Describe Changed Cond</b>	itions (Completed by Hor	neywell and Contract	or)
Contractor Signature:		Date:	
Honeywell Signature:		Date:	
	LETE THE SECTION BELO	W AFTER WORK IS (	COMPLETE
Post-Work Phase/Closed (Completed by Honeywell			
Actual Start Date:		Actual Finish Date:	
Actual NJDEP Notification Date:		Actual Plaintiff Notification	Date:
1. Compile representati	ve photographs showing work	progress, restoration of	engineering controls.
2. Prepare as-built figur	e or other appropriate drawing	(s) showing work area, re	elevant site features.
3. Prepare and submit of	deed notice disturbance report		
HONEYWELL	AND CONTRACTOR SIGN-OF	FF REQUIRED AT COM	PLETION OF WORK.
Comments (Completed by	y Honeywell and Contract	or)	
Contractor Signature:		Date:	

### Notes:

(1) Field Work Restrictions:

**Honeywell Signature:** 

- Field verification of the exact location of remedy components including the warning layer (where present) is required in all intrusive activities.
  Mechanical digging is restricted. Excavation within 12 inches of the force main or warning layer (where present) must be performed using soft dig techniques or other method approved by the BMUA and Honeywell.

Date:

· Driving of fence posts or use of drilling/Geoprobe is also restricted and shall not be initiated unless the approach is approved by Honeywell.

Page 2 of 2 Rev. 20151015

### APPENDIX I

MAP SHOWING LOCATIONS OF WARNING SIGNS IN THE NJCU COMMERCIAL AOC AND EXAMPLE SIGNAGE

# NOTICE



## CALL BEFORE DIGGING

855-727-2658

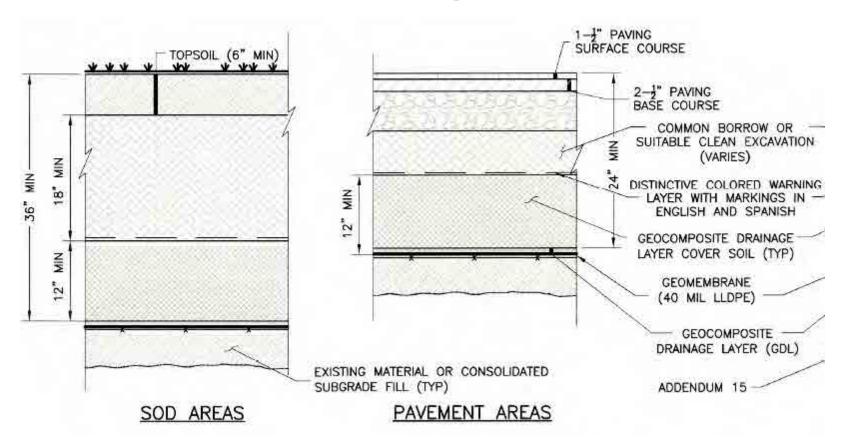
12"



### APPENDIX J

## REFERENCE CAP/LINER REPAIR INFORMATION FOR NJCU COMMERCIAL AREA

### SA-5 NJCU: Cap Details



<sup>\*</sup>Details are excerpted from Drawing C-303 – Cap Details, Addendum 15, dated April 11, 2011.



## SKAPS Industries

9b[]bYYfYX`Gnboh\Yh]V DfcXiVbogž≔bW

GYdhYa VYf`&- ž`&\$%\$ ⇒k h#7Uf[ c '; i UfX D''C'' 6cl '() ( K UfYhck bž'B> \$, +),

.....F YZ". GYj Ybgcb ! G5) ž'B>

.....7ighcaYfƊ'C''. .....HfUbgbYh'''\$!&!\*

K Y Wrfhjīzmh\Uh h\Y HfUbgbYh''\$!&!\* XfUjbU[Y Waa dcgjhYža YYhg h\Y dfc^YWnfYei]fYa Ybhg Ug ghUhYX ]b h\Y adYWīZWhilcba":H\Y'dfcdYfhiYa``lahYX`lb'h\la'aYWhlcb'UfY.

garvjejverjeby htt arcum			= 1, 1, 1, 1, 1, 1, 1, 1, 1, 1, 1, 1, 1,	
DfcdYflm	HYgh'A Yh\cX	l b]h	FYei ]fYX'JU'i Y	Ei U]Z]Yf
; YcbYh				
AUgg dYf Ib]h5fYU	5GHA '8') &*%	`Vg# <b>Z</b> r*	\$""	A ]b]a i a
H\]V <u>V</u> bYgg	5GHA '8') % -	a ĵ	' \$\$	A ]b]a i a
7UfVcb 6`UW	5GHA '8'(&%	I	<b>8</b> "\$	A ]b]a i a
HYbg]`Y`GhfYb[ h\	5GHA '8') \$')	`Vg#]b	+)	A ]b]a i a
A Y`h': `ck	5GHA '8' %&' , '	[#%\$ a ]b	%"\$	AUI]aia
8Ybg]lm	5GHA '8'%) \$)	[#Val	\$"-(	A ]b]a i a
7ca dcg]hY				
D`m'5X\Yg]cb	5GHA '8'+\$\$)	`V#]b	\$")	A 5FJ*
HfUbga ]gg]j ]lm*f	5GHA '8'(+%	a &#gYW	%'%'I `%\$ <sup>!</sup> '	A 5FJ
HfUloga ]gg]j ]lm³i	5GHA '8'(+%*	a <sup>&amp;</sup> #gYW	%'&) 'I '%\$ <sup>!'</sup>	A 5F J
; YchYl hj`Y <sup>(77)</sup>				
: UVf]WK Y][ \h	5GHA '8') &*%	cn#n <b>X</b> &	*"\$	A 5F J
; fUV GHYb[h)	5GHA '8'(*' &	`Vg	%)\$	A 5F J
; fUV 9 cb[ Uh]cb	5GHA '8'(*' &	I	)\$	A 5FJ
DibWnifY`FYg]ghUbW	5GHA '8'(,''	`Vg	-\$	A 5FJ
KUHYf:`ck``FUHY	5GHA '8'((-%	[ da # <b>Z</b> r*	<b>%</b> \$	A 5F J
DYfa ] <b>h</b> jj ]hm	5GHA '8'((-%	gY₩	%')	A 5F J
5CG	5GHA '8'(+)%	I G˙G]Yj Y	+\$	A 5F J
IJFYg]gHUbW	5GHA '8'('))	ı #∖fg	+\$#) \$\$	A 5F J

### BchYg.

- % HfUbga [gg]j ]lmia YUgi fYX'i g]b[ 'k UhYf'Uh'&% $\underline{Z}$ '& '^7'f\+\$  $\underline{Z}$ '( 'c: Ł'k ]h\ 'U'[ fUX]Ybh'cZ\$"' ' 'UbX'U'WtbZ]b]b[ dfYggi fY'cZ%\$\$\$'dgZVYłk YYb'gUbX'/ '`]bYf'UZhYf'%\$\$\ci fg'
- ' 7cbX]h]cb % \$#&"%\*
- (; YchYl h]Y'UbX'; YcbYhdfcdYfh]Yg'UfY'df]cf'hc'`Ua ]bUh]cb"
- ); YchYl h]`Y`XUhU`]g`dfcj ]XYX`Vmh\Y`gi dd`]Yf"
- \* A 5FJ `]gʻghUh]gh]Wi`mXYZ]bYXʻUgʻa YUbʻa ]bi gʻhk cʻghUbXUfX`XYj ]Uh]cbgʻUbX`]hʻ]gʻh\Yʻj Uʻi Yʻk \]Wi`]gʻYl WYXYX Vm- +") ı ˈcZU``h\Y'hYghXUhU"

G]bWfY`mž

Nilay Patel

B]`UmiDUhY`

E 5 'A UbU[ Yf

## SXAPS Industries

## **Engineered Synthetic Products, Inc.**

Product: TN330-2-6

Project: Sevenson - SA5, NJ

We, the Geocomposite Manufacturer, hereby certify the following for the material delivered to the above referenced project :

Roll	Geocomposite Roll Number	-		Geotextile Roll Number		hesion 'in)	Geocomposite Transmissivity (m²/sec)
			Side A	Side B	Minimum	<b>Average</b>	(III / Sec)
1	393610001	393610001 - N	3936.003	3936.005	1.25	2.33	
2	393610002	393610002 - N	3936.003	3936.005			
3	393610003	393610003 - N	3936.003	3936.005			
4	393610004	393610004 - N	3936.003	3936.005			
5	393610005	393610005 - N	3936.003	3936.005			
6	393610006	393610006 - N	3936.003	3936.005			
7	393610007	393610007 - N	3936.003	3936.005			
8	393610008	393610008 - N	3936.006	3936.001			
9	393610009	393610009 - N	3936.006	3936.001			
10	393610010	393610010 - N	3936.006	3936.001	1.51	2.72	
11	393610011	393610011 - N	3936.006	3936.001			
12	393610012	393610012 - N	3936.006	3936.001			
13	393610013	393610013 - N	3936.006	3936.001			
14	393610014	393610014 - N	3936.006	3936.001			
15	393610015	393610015 - N	3936.004	3936.007			
16	393610016	393610016 - N	3936.004	3936.007			
17	393610017	393610017 - N	3936.004	3936.007			
18	393610018	393610018 - N	3936.004	3936.007			
19	393610019	393610019 - N	3936.004	3936.007			
20	393610020	393610020 - N	3936.004	3936.007	1.36	2.45	
21	393610021	393610021 - N	3936.004	3936.007			
22	393610022	393610022 - N	3936.008	3936.002			
23	393610023	393610023 - N	3936.008	3936.002			
24	393610024	393610024 - N	3936.008	3936.002			
25	393610025	393610025 - N	3936.008	3936.002			
26	393610026	393610026 - N	3936.008	3936.002			
27	393610027	393610027 - N	3936.008	3936.002			



## SKAPS Industries

## Engineered Synthetic Products, Inc.

Product: TN330-2-6

Project: Sevenson - SA5, NJ

We, the Geonet Manufacturer, hereby certify the following for the material sent to the above referenced project :

Geonet Roll Number	Resin Lot Number	Geonet Density (gm/cc)	Mass Per Unit Area (lb/ft²)	Thickness (mils)	Carbon Black (%)	Tensile Strength (MD) (lb/in)	Transmissivity (m²/sec)
393610001 - N	27287-10	0.9547	0.360	313	2.42	112	
393610002 - N	27287-10	0.9547					
393610003 - N	27287-10	0.9547					
393610004 - N	27287-10	0.9547					
393610005 - N	27287-10	0.9547					
393610006 - N	27287-10	0.9547					
393610007 - N	27287-10	0.9547					
393610008 - N	27287-10	0.9547					
393610009 - N	27287-10	0.9547					
393610010 - N	27287-10	0.9547	0.367	318	2.71	115	
393610011 - N	27287-10	0.9547					
393610012 - N	27287-10	0.9547					
393610013 - N	27287-10	0.9547					
393610014 - N	27287-10	0.9547					
393610015 - N	27287-10	0.9547					
393610016 - N	27287-10	0.9547					
393610017 - N	27287-10	0.9547					
393610018 - N	27287-10	0.9547					
393610019 - N	27287-10	0.9547					
393610020 - N	27287-10	0.9547	0.358	310	2.34	110	
393610021 - N	27287-10	0.9547					
393610022 - N	27287-10	0.9547					
393610023 - N	27287-10	0.9547					
393610024 - N	27287-10	0.9547					
393610025 - N	27287-10	0.9547					
393610026 - N	27287-10	0.9547					
393610027 - N	27287-10	0.9547				_	_



## SXAPS Industries

## **ASTM D 4716**

3936

1000 psf

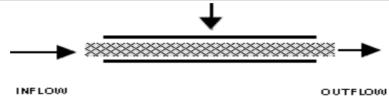
0.33 ft

Client: Iwt/Cargo Guard

**Project:** Sevenson - SA5, NJ

**Product:** TN330-2-6 **Roll #** 393610001

**Test Configuration:** 



12 X 12 Test Surface

**Test Information:** 

Sand Sand Gradient:

Geocomposite

Liner Seating Time: 100 hours Flow Direction: MD

Job #

Test Results:

Pressure (psf)	Gradient, ft	Transmissivity, m <sup>2</sup> /sec
Pressure (psi)	Gradient, it	100 hours
1000	0.33	1.32 x 10 <sup>-3</sup>

## SXAPS Industries

## **ASTM D 4716**

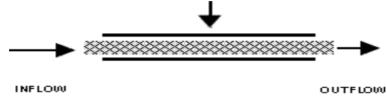
3936

Client: Iwt/Cargo Guard

**Project:** Sevenson - SA5, NJ

**Product:** TN330-2-6 **Roll #** 393610001

**Test Configuration:** 



12 X 12 Test Surface

**Test Information:** 

Sand Sand Geocomposite Sand Gradient: 0.2 ft

Liner Seating Time: 100 hours
Flow Direction: MD

Job #

Test Results:

Pressure (psf)	e (psf) Gradient, ft	Transmissivity, m <sup>2</sup> /sec
Piessule (psi)		100 hours
1000	0.2	1.51 x 10 <sup>-3</sup>

## SKAPS Industries

### POLYETHYLENE RESIN CERTIFICATION

Customer Name: Iwt/Cargo Guard
Project Name: Sevenson - SA5, NJ
Geocomposite Manufacturer: SKAPS Industries
Geocomposite Production Plant: Commerce, GA
Geocomposite Brand Name: TN330-2-6

We, the Geonet Manufacturer, hereby certify the following for the material delivered to the above referenced project:

Resin Supplier	Resin Production Plant	Resin Brand Name	Resin Lot Number	Property	Test Method	Units	Resin Supplier Value	Tested Value*
New South Polymers,	Chevron, TX	HDPE	27287-10	Density	ASTM D 1505	gm/cc	0.950	0.950
Inc	Chevion, 1X	ПОРЕ	2/20/-10	Melt Flow Index	ASTM D 1238 <sup>(a)</sup>	gm/10 min	0.30	0.31

(a) Condition 190/2.16
\* Data from SKAPS Quality Control



571 Industrial Parkway, Commerce, GA 30529

F

**Phone:** 706-336-7000

**Fax:** 706-336-7007

Email: skaps@skaps.com

## SVAPS Industries

## Engineered Synthetic Products, Inc.

Product: TN330-2-6

Project: Sevenson - SA5, NJ

We, the Geocomposite Manufacturer, hereby certify the following for the material delivered to the above referenced project:

GEOCOMP ROLL#	FABRIC ROLL#	WEIGHT oz/sq yd	MD TENSILE	MD ELONG	XMD TENSILE	XMD ELONG	PUNCTURE lbs.	us sieve	WATER- FLOW	ITY
	3936.003		<b>Ibs.</b> 165	<b>%</b> 69	lbs.	<b>%</b> 80	98	70	gpm/sq f	<b>sec</b> <sup>-1</sup>
393610001	3936.005	_	169	74	180	84	98	70	133	1.78

Phone: 706-336-7000

## **Skaps Industries**

571 Industrial Parkway Commerce GA 30529 Phone (770)564-1857 Fax (770) 564-1818

## DRAINAGE PRODUCT DESCRIPTION SHEET TRANSNET 330-2-6

Transnet 330-2-6 is a superior quality drainage media made by extruding two sets of HDPE strands together to form a diamond shaped net. The net is then heat laminated on two sides to a 6 ounce non-woven fabric. This three dimensional structure provides excellent planar liquid flow. The Transnet 330-2-6 conforms to the physical property values listed below:

NET PROPERTY	TEST METHOD	UNITS	MINIMUM AVERAGE ROLL VALUE
Mass Per Unit Area	ASTM D-5261	lbs/ft <sup>2</sup>	0.340
Thickness	ASTM D-5199	inches	0.330 +/- 0.03
Density of Polymer	ASTM D-1505	g/cm <sup>2</sup>	0.94
Carbon Black	ASTM D-4218	%	2-3
Tensile Strength	ASTM D-5035	lb/in	95
Transmissivity	ASTM D-4716	m <sup>2</sup> /sec	5 x 10 <sup>-3</sup> *
Transmissivity (geocomposite)	ASTM D-4716	m <sup>2</sup> /sec	1.25 x 10 <sup>-3</sup> and 1.1 x 10 <sup>-3</sup> *
Ply Adhesion	ASTM D-7005	lb/in	0.5

<sup>\*</sup>Transmissivity measured using water at 20 Degrees C with the gradient of 0.2 and 0.33 respectively, between soil and liner, after 100 hours under a confining pressure of 1,000 psf. Values may vary based on dimension of the transmissivity specimen and specific laboratory.

#### STYLE GE160

GE160 is a superior quality, nonwoven geotextile produced by needlepunching together 100% polypropylene staple fibers in a random network to form a high strength dimensionally stable fabric. The polypropylene fibers are specially formulated to resist ultraviolet light deterioration, and are inert to commonly encountered soil chemicals. The fabric will not mildew, is non-biodegradable, and is resistant to damage from insects and rodents. Polypropylene is stable within a ph range of 2 to 13. GE160 conforms to the physical property values below and meets strength class 2:

FABRIC PROPERTY	TEST METHOD	UNITS	MINIMUM AVERAGE ROLL VALUE
I I I I I I I I I I I I I I I I I I I	TEST METHOD	51,115	MINIMONIA, ERIOD ROLL VILLE
Weight	ASTM D-5261	oz/sy	6.0
Grab Tensile	ASTM D-4632	lbs	160
Grab Elongation	ASTM D-4632	%	50
Trap Tear	ASTM D-4533	Lbs	65
Puncture	ASTM D-4833	Lbs	95
Water Flow Rate*	ATMD D-4491	gpm/ft <sup>2</sup>	125
Permittivity*	ASTM D-4491	sec <sup>-1</sup>	1.63
Permeability*	ASTM D-4491	cm/sec	0.48
AOS	ASTM D-4751	US Sieve	70 max
UV Resistance	ASTM D-4355	% hrs	70 @ 500

<sup>\*</sup>At time of manufacturing. Handling may change these properties.

To the best of our knowledge the information contained herein is accurate. However, ESP, Inc. cannot anticipate all conditions under which ESP's product information and our products, or the products of other manufacturers in combination with our products, may be used. We accept no responsibility for results obtained by the application of this information or the safety or suitability of our products either alone or in combination with other products. Final determination of the suitability of any information or material for the use contemplated, of its manner of use, and whether the suggested use infringes any patents is the sole responsibility of the user.





# TECHNICAL DATA SHEET

# Geomembrane LLDPE Textured DS<sup>(3)</sup>

Solmax International Inc., 2801 Boul. Marie-Victorin, Varennes, Qc, Canada, J3X 1P7
Tel.: (450) 929-1234 Fax: (450) 929-2550 www.solmax.com

PROPERTY	TEST METHOD	FREQUENCY (1)	<b>UNIT</b> Imperial	Solmax 840T-1000
SPECIFICATIONS				
Thickness (min. avg.)	ASTM D-5994	Every roll	mils	38.0
Lowest individual for 8 out of 10	) values		mils	36.0
Lowest individual for 10 out of 1	10 values		mils	34.0
Asperity Height (min. avg.) (3)	ASTM D-7466	Every roll	mils	15
Resin Density	ASTM D-1505	1/Batch	g/cc	< 0.926
Melt Index - 190/2.16 (max.)	ASTM D-1238	1/Batch	g/10 min	1.0
Sheet Density	ASTM D-1505	Every 2 rolls	g/cc	< 0.939
Carbon Black Content	ASTM D-4218	Every 2 rolls	%	>2.0 / <3.0
Carbon Black Dispersion	ASTM D-5596	Every 6 rolls	Category	Cat. 1 & Cat. 2
Oxidative Induction Time (min. ave)	ASTM D-3895	1/Batch	min	100
Tensile Properties (min. avg) (2)	ASTM D-6693	Every 2 rolls		
Strength at Break			ppi	100
Elongation at Break			%	400
2% Modulus (max.)	ASTM D-5323	Per formulation	ppi	2,400
Tear Resistance (min. avg.)	ASTM D-1004	Every 6 rolls	lbf	26
Puncture Resistance (min. avg.)	ASTM D-4833	Every 6 rolls	lbf	56
Dimensional Stability	ASTM D-1204	Every 6 rolls	%	± 2
Multi-Axial Tensile (min.)	ASTM D-5617	Per formulation	%	30
Oven Aging - % retained after 90 days	ASTM D-5721	Per formulation		
STD OIT (min. avg.)	ASTM D-3895		%	35
HP OIT (min. avg.)	ASTM D-5885		%	60
UV Resistance - % retained after 1600 h	r GRI-GM-11	Per formulation		
HP-OIT (min. avg.)	ASTM D-5885		%	35
SUPPLY SPECIFICATIONS (	Roll dimensions may vary :	±1%)		
Roll Dimension - Width	-		ft	22.3
Roll Dimension - Length	-		ft	780
Area (Surface/Roll)	-		sf	17,394

# **NOTES**

- 1. Testing frequency based on standard roll dimensions and one batch is approximately 180,000 lbs (or one railcar).
- 3. Of 10 readings; 8 out of 10 must be >7 mils (0.18 mm), and lowest individual reading must be >5 mils (0.13 mm). ASTM D7466 is identical to GRI-GM12.
- 2. Machine Direction (MD) and Cross Machine Direction (XMD or TD) average values should be on the basis of 5 specimens each direction.

MF-CQ-34 (Rev. 02 / 10-04-07) Revision Date: 31-May-10

 $<sup>\</sup>ensuremath{^{*}}$  All values are nominal test results, except when specified as minimum or maximum.

<sup>\*</sup> The information contained herein is provided for reference purposes only and is not intended as a warranty of guarantee. Final determination of suitability for use contemplated is the sole responsability of the user. SOLMAX assumes no liability in connection with the use of this information.





Sales Office: Engineered Synthetic Products, Inc. Phone (770) 564-1857 Fax (770) 564-1818 www.espgeosynthetics.com

# **Geotextile Product Description Sheet**

# SKAPS GT-160 Orange 6 oz Nonwoven Geotextile

SKAPS GT-160 is a needle-punched nonwoven geotextile made of 100% polypropylene staple fibers, which are formed into a random network for dimensional stability. SKAPS GT-160 resists ultraviolet deterioration, rotting, biological degradation, naturally encountered basics and acids. Polypropylene is stable within a ph range of 2 to 13. SKAPS GT-160 conforms to the physical property values listed below:

PROPERTY	TEST METHOD	UNIT	M.A.R.V. (Minimum Average Roll Value)
Weight (Typical)	ASTM D 5261	oz/sy (g/sm)	6.0 (203)
Grab Tensile	ASTM D 4632	lbs (kN)	160 (.711)
Grab Elongation	ASTM D 4632	%	50
Trapezoid Tear Strength	ASTM D 4533	lbs (kN)	65 (.289)
Puncture Resistance	ASTM D 4833	lbs (kN)	90 (.40)
Permittivity*	ASTM D 4491	I/sec	1.6
Water Flow*	ASTM D 4491	gpm/sf (I/min/sm)	110 (4480)
AOS*	ASTM D 4751	US Sieve (mm)	70 (.212)
UV Resistance	ASTM D 4355	%/hrs	70/500

<sup>\*</sup> At the time of manufacturing. Handling, storage, and shipping may change these properties.

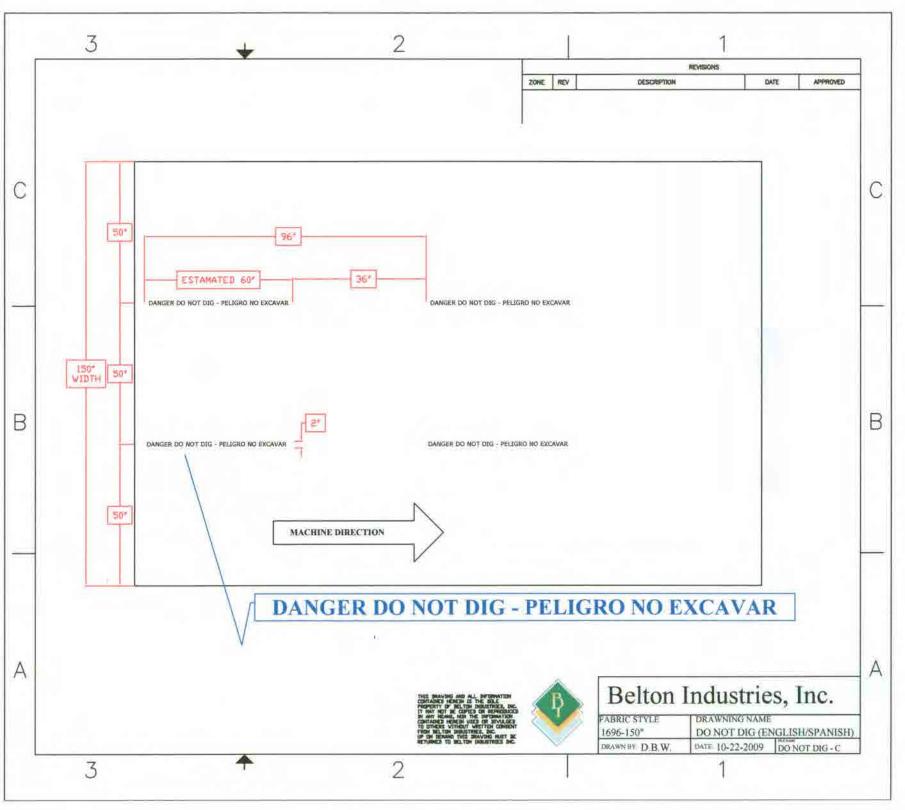
<sup>\*\*</sup> Factory Seams only.

PACKAGING		
Roll Dimensions (W x L) – Feet	15 x 300	
Square Yards Per Roll	500	
Estimated Roll Weight - Lbs	195	

This information is provided for reference purposes only and is not intended as a warranty or guarantee. SKAPS assumes no liability in connection with the use of this information.

SKAPS Industries, 316 S. Holland Dr., Pendergrass, GA 30567, Phone (706) 693-3440, Fax (706) 693-3450, Email: info@skaps.com

Made in U.S.A.





# **Geotextile Product Description Sheet**

# Skaps GT - 116 16 oz Nonwoven Geotextiles

**SKAPS GT-116** is a needle-punched nonwoven geotextile made of 100% polypropylene staple fibers, which are formed into a random network for dimensional stability. SKAPS GT-116 resists ultraviolet deterioration, rotting, biological degradation, naturally encountered basics and acids. Polypropylene is stable within a pH range of 2 to 13. SKAPS GT-116 conforms to the physical values listed below:

PROPERTY	TEST METHOD	UNIT	M.A.R.V. (Minimum Average Roll Value)
Weight (Typical)	ASTM D5261	oz/yd² (g/m²)	16.0 (542)
Grab Tensile	ASTM D4632	lbs (kN)	380 (1.69)
Grab Elongation	ASTM D4632	%	50
Trapezoid Tear Strength	ASTM D4533	lbs (kN)	145 (.644)
Puncture Resistance	ASTM D4833	lbs (kN)	240 (1.07)
Mullen Burst	ASTM D3786	psi (kPa)	800 (5512)
Permittivity*	ASTM D4491	sec <sup>-1</sup>	0.7
Water Flow*	ASTM D4491	gpm/ft² (I/min/m²)	50 (2035)
A.O.S.*	ASTM D4751	U.S. Sieve (mm)	100 (0.150)
U.V. Resistance	ASTM D4355	%/hrs	70/500

\* At the time of manufacturing. Handling, storage, and shipping may change these properties.

PACKAGING		
Roll Dimension (W x L) - Ft		
Square Yards per Roll	250	
Estimated Roll Weight - Ibs	250	

<sup>\*</sup> At the time of manufacturing. Handling may change these properties. This information is provided for reference purposes only and is not intended as a warranty or guarantee. SKAPS assumes no liability in connection with the use of this information.



# PRODUCT DATA SHEET

# WINFAB 800N

**WINFAB 800N** is manufactured using polypropylene fibers that are needled to form a dimensionally stable network, which allows the fibers to maintain their relative position. **WINFAB 800N** resists ultraviolet deterioration, rotting and biological degradation and is inert to commonly encountered soil chemicals.

PROPERTY	TEST	MARV	MARV
	METHOD	<b>ENGLISH</b>	METRIC
Weight (Typical)	<b>ASTM D-5261</b>	8.0 oz/yd <sup>2</sup>	271 g/m <sup>2</sup>
<b>Tensile Strength</b>	<b>ASTM D-4632</b>	205 lbs	910 N
(Grab)			
Elongation	<b>ASTM D-4632</b>	50%	50%
Puncture	<b>ASTM D-4833</b>	130 lbs	578 N
Mullen Burst	<b>ASTM D-3786</b>	400 psi	2756 kPa
Trapezoidal Tear	<b>ASTM D-4533</b>	85 lbs	378 N
UV Resistance	<b>ASTM D-4355</b>	70%	70%
(at 500 hrs)			
<b>Apparent Opening</b>	<b>ASTM D-4751</b>	80 US Std.	0.180 mm
Size (AOS)*		Sieve	
Permittivity	<b>ASTM D-4491</b>	1.40 sec <sup>-1</sup>	1.40 sec <sup>-1</sup>
<b>Water Flow Rate</b>	<b>ASTM D-4491</b>	90 gpm/ft <sup>2</sup>	3657 l/min/m <sup>2</sup>
Roll Sizes		12.5' x 360'	3.81 m x 109.8 m
Ruii Sizes		15.0' x 300'	4.57 m x 91.5 m

<sup>\*</sup>Maximum average roll value.

# Willacoochee Industrial Fabrics Quality at Competitive Prices.

769 West Main Street PH: 912-534-5757 PO Box 599 FAX: 912-534-5533 Willacoochee, GA 31650 www.winfabusa.com

Disclaimer: Willacoochee Industrial Fabrics assumes no liability for the completeness or accuracy of this information or the ultimate use of this information. This document should not be construed as engineering advice. Always consult the project engineer for project specific requirements. The end user assumes sole responsibility for the use of this information and product. The property values listed above are subject to change without notice.

#### SECTION 02315

#### EARTHWORK

#### PART 1 - GENERAL

#### 1.01 DESCRIPTION

- A. The Contractor shall furnish all labor, equipment, and materials necessary for excavation, filling/backfilling, compaction, testing, and grading. The Work shall be as shown on the Drawings and as specified herein. Work includes, but is not limited to, the following:
  - 1. Borrow source testing of imported fill materials;
  - 2. Installation of decontamination facilities;
  - Excavation of soils/materials;
  - 4. Placement and compaction of non-chromium impacted excavated soils/materials to remain on-site;
  - 5. Placement and compaction of chromium impacted excavated soils/materials to remain on-site;
  - Placement and compaction of imported fill materials;
  - 7. Field quality control testing of all fill materials;
  - 8. Restoration of all disturbed areas; and
  - Other miscellaneous earthwork activities, as necessary.
- B. Control of surface water run-on and run-off during construction shall be in accordance with Section 02370, "Erosion and Sedimentation Control".

# 1.02 RELATED WORK SPECIFIED ELSEWHERE

- A. Section 01010: Summary of Work (RFP Section III).
- B. Section 01100: Remediation Construction Requirements (RFP Section III).
- C. Section 01330: Submittal Procedures.
- D. Section 01560: Dust Control.
- E. Section 01600: Materials Handling and Management.
- F. Section 02230: Clearing and Grubbing.
- G. Section 02242: Deep Pump Wells.
- H. Section 02370: Erosion and Sedimentation Control.

# 1.03 REFERENCES

- A. The publications listed below form a part of this Specification to the extent referenced. The current version/edition of the publication is referenced, unless otherwise noted. The publications are referred to in the text by basic designation only.
- B. American Society for Testing and Materials (ASTM):
  - ASTM C 88 Standard Test for Soundness of Aggregates by Use of Sodium Sulfate or Magnesium Sulfate
  - ASTM C 136 Sieve Analysis of Fine and Coarse Aggregates;
  - 3. ASTM D 422 Standard Test Method for Particle-Size Analysis of Soils;
  - ASTM D 535 Test Method for Resistance to Degradation of Large-Size Coarse Aggregate by Abrasion and Impact in the Los Angeles Machine;

- 5. ASTM D 698 Standard Test Methods for Laboratory Compaction Characteristics of Soil Using Standard Effort (12,400 ft-lbf/ft<sup>3</sup>)
- 6. ASTM D 854 Test Method for Specific Gravity of Soils;
- 7. ASTM D 1140 Amount of Material in Soils Finer than the No. 200 (75-micrometer) Sieve;
- 8. ASTM D 1557 Standard Test Methods for Laboratory Compaction Characteristics of Soil Using Modified Effort (56,000 ft-lbf/ft<sup>3</sup>);
- 9. ASTM D 2216 Standard Test Method for Laboratory Determination of Water (Moisture) Content of Soils and Rock by Mass;
- 10. ASTM D 2487 Standard Classification of Soils for Engineering Purposes (Unified Soil Classification System);
- 11. ASTM D 2922 Standard Test Methods for Density of Soil and Soil-Aggregate In Place by Nuclear Methods (Shallow Depth);
- 12. ASTM D 3017 Standard Test Method for Water Content of Soil and Rock by Nuclear Methods (Shallow Depth);
- 13. ASTM D 3740 Standard Practice for Minimum Requirements for Agencies Engaged in the Testing and/or Inspection of Soil and Rock as Used in Engineering Design and Construction;
- 14. ASTM D 4318 Standard Test Method for Liquid Limit, Plastic Limit, and Plasticity Index of Soils; and
- 15. ASTM D 5519 Standard Test Method for Particle Size Analysis of Natural and Man-Made Riprap Materials.
- C. New Jersey Soil Erosion and Sediment Control Standards, July 1999.
- D. N.J.A.C. 7:26E Technical Requirements for Site Remediation ("Tech Rule")

#### 1.04 DEFINITIONS

# A. Satisfactory Soils:

- Satisfactory soils shall meet the requirements specified in Part 2 of this Section and shall be used in areas as shown on the Drawings and as approved by the Engineer. In addition, satisfactory soils shall satisfy the following conditions:
  - a. Satisfactory soils shall be free of material greater than 6 inches any direction, unless otherwise specified or approved by the Engineer. Furthermore, the maximum particle size shall not exceed ½ of the lift thickness, unless otherwise specified.
  - b. Satisfactory soils shall be certified clean from the borrow source of origin, based on analytical testing data, as approved by the Engineer.
  - c. Satisfactory soils shall be free of all unsatisfactory soils/materials listed below.
- B. Unsatisfactory Soils/Materials:
  - I. Unsatisfactory soils/materials include but are not limited to highly plastic/fat silt and clay, organic soils, and/or peat (classified as MH, CH, OL, OH, or PT via ASTM D 2487), stumps/brush, trash, refuse, debris, frozen soils, soils containing materials greater than the allowable size (see above), saturated soils, fine-grained soils above their liquid limit at the time of compaction, and soils that are either too wet or too dry to compact.

- 2. Unless otherwise indicated, soils/materials removed from on-site excavations identified as chromium impacted material or, as shown on the Drawings, shall be restricted from re-use on-site.
- C. Cohesionless and Cohesive Soils:
  - 1. Cohesionless soils include gravels, sand-gravel mixtures, sands, and gravelly-sands, classified as GW, GP, SW, or SP by the Unified Soil Classification System (ASTM D 2487).
  - Cohesive soils include clayey gravels, sand-clay mixtures, clayey sands, clays, and silts, classified as GC, SC, CL, CH, ML, or MH by the Unified Soil Classification System (ASTM D 2487).
  - 3. Soils classified as GM and SM will be identified as cohesionless only when the "fines" are determined to be non-plastic.
  - 4. Testing required for the classification of soil shall be in accordance with ASTM D 4318, ASTM C 136, ASTM D 422, and/or ASTM D 1140.
- D. Structural and Non-structural Fills
  - 1. Structural fills include soils be placed under or in the vicinity of proposed structures or under pavement.
  - 2. Non-structural fills include soils not placed under the vicinity of proposed structures or pavement.
- E. Percent Compaction:
  - 1. Degree of compaction (percent compaction) required is expressed as a percentage of the maximum dry density, at the optimum moisture content.
  - Maximum dry density and optimum moisture content for structural fills shall be obtained by the test procedures presented in ASTM D 1557, unless otherwise specified.
  - Maximum dry density and optimum moisture content for non-structural fills shall be obtained by the test procedures presented in ASTM D 698, unless otherwise specified.

# 1.05 QUALITY ASSURANCE

- A. Codes and Standards:
  - 1. Perform excavation work in compliance with applicable requirements of governing authorities having jurisdiction.

# 1.06 SUBMITTALS

- A. Submit to the Engineer for approval (unless otherwise specified) the following in accordance with Section 01330, "Submittal Procedures":
  - 1. Surveyor:
    - a. The name, qualifications, and proposed survey means/methods of an independent third-party Land Surveyor to complete site topographic surveys as required for measurement and payment shall be submitted within 7 days following notice to proceed.
    - b. The Land Surveyor shall be registered in the State of New Jersey.

- 2. Borrow Source(s):
  - a. The Contractor shall provide the proposed source(s) of borrow materials prior to initiation of work. Any available/previous geotechnical laboratory testing data shall be provided.
- 3. Contractor's Quality Control Testing Laboratory (QCTL):
  - a. The name and qualifications of an independent third-party geotechnical testing laboratory to be used for borrow source testing and field quality control testing shall be submitted within 7 days following notice to proceed.
  - b. The Contractor's QCTL shall meet the requirements of ASTM D 3740, at a.minimum.
- 4. Test Reports:
  - a. The Contractor's QCTL shall submit 2 copies of the following test reports directly to the Engineer, with at least 1 copy to the Contractor:
    - (1). All test reports for borrow source materials; and
    - (2). Field quality control test reports (for review).

# 1.07 SITE CONDITIONS

# A. Subsurface Information:

- 1. Any reuse of historic soil boring logs, well/piezometer data, or other subsurface information shall be at the Contractor's (and/or Subcontractor's) own risk and without legal liability on the Engineer, Honeywell, or the Owner. The Contractor (and/or Subcontractors) shall indemnify and hold the Engineer, Honeywell, and the Owner harmless from all claims, damages, expenses or costs resulting from the Contractor's (and/or Subcontractor's) interpretation of this information.
- 2. Site Subsurface soils identified within the limits of excavation contain hexavalent chromium in excess of NJDEP's most stringent Non-Residential Soil Cleanup Criteria of 20 mg/kg, based on available analytical testing data.
- B. Existing Utilities and Underground Structures:
  - 1. Known existing utilities and underground structures are shown on the Drawings. The location of existing utilities and underground structures should be considered approximate.
    - a. The approximate footprints of former/historic structures are shown on the Drawings. The presence and/or condition of below-grade foundations, slabs, walls, etc. is not known.
  - 2. Prior to the commencement of site activities, the Contractor shall locate and identify all existing utilities in the areas of Work. If utilities are to remain in place, provide adequate means of protection.
  - 3. Should uncharted, or incorrectly charted, piping or other utilities be encountered during excavation, consult the Utility Owner immediately for directions. Cooperate with the Owner and utility companies in keeping respective services and facilities in operation. The Contractor shall repair damaged utilities to satisfaction of the Utility Owner.
  - 4. Do not interrupt existing utilities serving facilities occupied and used by the Owner or others, except when permitted in writing by the Engineer and then only after acceptable temporary utility services have been provided.

- C. Use of Explosives:
  - 1. Use of explosives shall not be allowed.
- D. Protection of Persons and Property:
  - 1. Barricade and mark open excavations occurring as part of this Work in accordance with applicable standards.
  - Protect wooded areas, facilities, structures, utilities, pavements, sidewalks, fences, and other facilities designated to remain from damage caused by settlement, lateral movement, undermining, washout, and other hazards created by earthwork operations and heavy truck/equipment traffic.
    - Unless otherwise noted, existing monitoring wells are to remain.
       The Contractor shall take necessary precautions to protect existing wells during the work.
    - b. Unless otherwise noted, existing storm water inlets and sanitary sewer manholes are to remain. The Contractor shall take necessary precautions to protect existing storm water inlets sanitary sewer manholes during the work.
    - c. Any damage to facilities, structures, utilities, etc. designated to remain shall be repaired and/or replaced by the Contractor at no additional expense to Honeywell.

#### PART 2 - PRODUCTS

#### 2.01 NON-CHROMIUM IMPACTED SOILS/MATERIALS

#### A. Location/Use:

 Non-Chromium Impacted Soils/Materials removed and stockpiled to access the chromium impacted soils shall be used initially to achieve the subgrade elevations indicated on the Drawings.

### 2.02 CHROMIUM IMPACTED SOILS/MATERIALS

#### A. Location/Use:

 Chromium Impacted Soils/Materials removed as directed by the Engineer may be used to achieve the subgrade elevations necessary for capping within the Commercial Areas of Concern. Excess chromium impacted soils shall be stockpiled within the proposed Building 7 footprint and capped or transported off-site for disposal.

#### 2.03 COMMON BORROW

#### A. Location/Use:

- Common Borrow shall be used to supplement the non-chromium impacted soils in order to reinstate the subgrade in areas of excavation as indicated on the Drawings.
- B. Common Borrow shall consist of soil suitable for embankment construction. It shall be free from frozen materials, perishable rubbish, peat, and other unsatisfactory soils/materials. It shall be of such a nature and character that it can be compacted to the specified density (Sub-Part 3.12 of this Section).
  - 1. Common Borrow shall have a maximum nominal particle size of 6 inches or less when placed in lifts of 12 inches (prior to compaction) or less and

- compacted by heavy compaction equipment (i.e. vibratory roller), unless otherwise specified. The maximum nominal particle size shall be no more than ½ of the lift thickness when placed in lifts less than 12 inches thick (prior to compaction).
- 2. Common Borrow shall be certified clean from the borrow source or origin, based on analytical testing data, as approved by the Engineer.
  - a. Soils shall be tested and certified "clean" relative to the NJDEP Technical Requirements pursuant to 7:26E 6.4(b) 2.
- 3. Imported Common Borrow shall meet the following particle size gradation which shall be determined in accordance with ASTM D 422:

Allowable Gradation Envelope		
U.S. Standard Sieve Size Percent Finer by Weigh		
2"	100	
1"	80-100	
3/8"	70-100	
No. 10	50-100	
No. 30	30-85	
No. 60	15-65	
No. 200	5-15	

C. The moisture content shall be sufficient to provide the required compaction and a stable embankment and/or subgrade. In no case shall the moisture content exceed 3% above optimum, which shall be determined in accordance with ASTM D 1557 for structural fills; ASTM D 698 for non-structural fills, or approved equal testing method.

#### 2.04 PROTECTIVE COVER SOIL

A. Protective Cover Soil shall consist of a compacted 12-inch layer of soil material placed directly above the geocomposite drainage layer for the cap. The protective cover soil shall be free of trash, ice, snow, tree stumps, and other unsuitable and deleterious materials. The maximum particle size shall be 3/8" inch or less, with less then 5% passing the #200 sieve. It shall be of such a nature and character that it can be compacted to the specified dry density of 90% (measured as a percentage of the max. dry density as determined by ASTM D 698) with a reasonable compaction effort. The protective cover soil will have a compacted (90% of the maximum dry density as determined by ASTM D 698) in-place hydraulic conductivity not greater than 1x10<sup>-4</sup> cm/sec.

Protective cover soil will meet the following gradation, retention, and clogging requirements for contact with the drainage geocomposite:

<u>Gradation/Stability</u>: For soil to be classified as both well graded and stable, it must meet the following criteria:

Well Graded:  $D_{60}/D_{10} > 4$  and Stable:  $D_{30}^2 / (D_{10} \times D_{60}) < 3$ Where:

 $D_{10}$  = the diameter at which 10 percent of the soil is finer  $D_{30}$  = the diameter at which 30 percent of the soil is finer  $D_{60}$  = the diameter at which 60 percent of the soil is finer

<u>Retention</u>: The ability of the geocomposite drainage geotextile to retain the cover soil can be verified using the following criterion:

O95 / D85 < B

Where: B is a function of coefficient of uniformity (D<sub>60</sub>/D<sub>10</sub>)

 $B = 1 D_{60}/D_{10} < 2 \text{ or } > 8$   $B = 0.5 \times D_{60}/D_{10} 2 < D_{60}/D_{10} < 4$  $B = 8/ (D_{60}/D_{10}) 4 < D_{60}/D_{10} < 8$ 

B = 1.8 for silts and clays

O95 = the 95 % opening size of the geotextile (in mm)
D85 = the diameter at which 85 percent of the soil is finer

Clogging: To minimize particulate clogging:

 $O95 > 3D_{15}$ Where:

> O95 = the 95 % opening size of the geotextile (in mm)  $D_{15}$  = the diameter at which 15 percent of the soil is finer

In place of the requirement for clogging, the materials may be analyzed directly for hydraulic performance with the geosynthetic used in the drainage composite by the gradient ratio test (ASTM D 5101).

#### 2.05 CUSHION FILL

A. Cushion Fill material will be placed directly beneath the cover system geomembrane. The cushion fill shall be a material capable of being compacted to 90% of maximum dry density as determined by ASTM D 698 with a reasonable compactive effort. The material selected will be a clean fill with a maximum particle size of ½-inch meeting the requirements of a Unified Soil Classification System SP material.

#### 2.06 CRUSHED STONE

A. Crushed stone shall be used around drainage control structures, pipes, and other locations as shown on the Drawings. Crushed Stone shall consist of clean, inert, hard durable grains of rock free from vegetable matter, shale, and lumps or balls of clay, meet the requirements of NJDOT 901.01, 901.02, 901.03 and 901.04 and conform to the following gradation requirements provided below. No in-place compaction requirements will be required.

_	Grad	Gradation	
Sieve Size	(percent passing, by dry weight)		
	1-1/2 – inch stone	3/8 —inch stone	
	(NJDOT No. 4 size)	(NJDOT No. 8 size)	
1 ¾ - inch	100		
1 - ½ inch	90-100		
1 – inch	20-55		
¾ - inch	0-15		
½ - inch		100	
3/8 – inch	0-5	85-100	
No. 4 sieve		10-30	
No. 8 sieve		0-10	
No. 16 sieve		0-5	
No. 200 sieve	0-2	0-2	

# 2.07 DENSE GRADED AGGREGATE

# A. Location/Use:

- 1. Dense Graded Aggregate shall be used as indicated in the Construction Documents.
- Dense Graded Aggregate shall conform to Section 901 of the NJDOT Standard Specifications.

# 2.08 TOPSOIL

- A. Topsoil shall be in accordance with Section 02900, "Topsoil and Seeding".
  - Topsoil shall be certified clean from the borrow source or origin, based on analytical testing data, as approved by the Engineer.

# 2.09 BORROW SOURCE TESTING

- A. Borrow source testing, including geotechnical characterization requirements, shall conducted on all soil materials proposed for construction. Minimum third-party geotechnical laboratory testing requirements and frequency for materials are listed follows:
  - Common Borrow, Protective Cover Soil, Cushion Fill, Dense Graded Aggregate:

Test	Methodology <sup>1</sup>	Frequency <sup>2</sup>
Particle-Size Analysis	<b>ASTM D 422</b>	1
test/source/material		
(to #200 Sieve)		
Standard Proctor	ASTM D 698	1
test/source/material		
Modified Proctor	ASTM D 1557	1
test/source/material		

- 2. Topsoil:
  - a. Refer to Section 02900, "Topsoil and Seeding".

3. Crushed Stone:

> Test Particle-Size Analysis test/source/material

(to #200 Sieve)

Borrow Source Testing Notes:

- Other testing methods may be considered acceptable, based on prior approval of the Engineer.
- 2. Testing frequency shall be as listed, at any change in borrow source, or at any discernable change in material delivered to the site (as determined by the Engineer).

Methodology<sup>1</sup>

ASTM D 422

#### PART 3 - EXECUTION

#### 3.01 NOTIFICATION

A. The Contractor shall also comply with the New Jersey's Underground Facility Protection Act and notify the New Jersey's One Call System before performing Work on the Project. The One Call System can be reached by calling 1-800-272-1000.

#### 3.02 INSPECTION

A. Examine the areas and conditions under which excavating, filling, and grading are to be performed and notify the Engineer, in writing of conditions detrimental to the proper and timely completion of the Work. Do not proceed with the Work until unsatisfactory conditions have been corrected in an acceptable manner.

#### TOPOGRAPHIC SURVEYS 3.03

#### A. General:

- Pre-Construction, Post-Excavation, and Final/Post-Construction Topographic Surveys, at a minimum, shall be completed for the purposes of quantifying excavation volumes, backfill (i.e., Non-Chromium Impacted Fill and Common Borrow) volumes, restored surface areas (i.e. Topsoil and Seed).
- 2. Topographic surveys completed for the purposes of quantifying work completed shall be performed by an independent/third-party surveyor licensed in the State of New Jersey.
- Topographic surveys shall correspond to the state plane coordinate 3. system.
- 4. Topographic surveys for the purposes of measurement and payment shall be surveyed on a grid with points spaced no greater than 25 feet by 25 feet with suitable detail to provide one-foot elevation contours, unless otherwise approved by the Engineer.
- Topographic surveys shall be submitted to the Engineer in both printed 5. and electronic form (AutoCAD 2008 format/compatible).

02315-9

Frequency<sup>2</sup>

# B. Pre-Construction Survey:

- 1. The pre-construction topographic survey shall be completed within the Limits of Disturbance, as shown on the drawings, plus 50 feet beyond the perimeter.
- 2. Survey data shall provide the basis for measurements of excavation volume.

#### C. Post-Excavation Survey:

- 1. Upon completion of excavation, the Contractor shall provide for a topographic survey of the limits and subgrade elevations of the final excavation footprint(s), as approved by Honeywell and the Engineer.
- 2. The post-excavation survey shall be completed within the limits of excavation, plus 25 feet.
- 3. Survey data shall provide the basis for measurements of excavation volume.

#### D. Final/Post-Construction Survey:

- 1. The Contractor shall provide for a topographic survey of the final restored surface to provide final grades.
- 2. The final/post-construction survey shall be completed for the final disturbed (and restored) footprint, plus 25 feet.
- 3. Survey data shall provide the basis for measurements of the volume of Non-Chromium Impacted Fill and Common Borrow.

#### 3.04 EXCAVATION DEWATERING AND DISCHARGE

#### A. General:

- 1. Perform dewatering as necessary for the control, collection and discharge of groundwater and surface water entering excavations in accordance with Section 02242 "Deep Pump Wells".
- 2. Perform dewatering as necessary for provide a safe working environment.

# 3.05 STABILITY OF EXCAVATIONS

#### A. General:

- 1. Slope sides of excavations to comply with applicable codes and ordinances.
  - a. Shore and brace excavations where sloping is not possible because of space restrictions or stability of material excavated.
- 2. Maintain excavations in a safe condition until completion of backfilling, or longer, if specified or directed by the Engineer.
- B. Shoring, Sheeting, and Bracing:
  - 1. Utilize where necessary to meet safety requirements and/or as shown on the Drawings.
    - a. Establish requirements for trench shoring, sheeting, and bracing to comply with codes and ordinances of authorities having jurisdiction.
  - 2. Provide materials for shoring, sheeting, and bracing, such as sheet piling, uprights, stringers and cross-braces, in good serviceable condition.

#### 3.06 COLD WEATHER PROTECTION

- A. Protect exposed subgrade surfaces against freezing when atmospheric temperature is less than 35°F.
  - 1. Fill materials shall not be placed atop frozen subgrade surfaces.

#### 3.07 EXCAVATION

#### A. General:

- 1. Excavation consists of removal of material encountered when establishing required subgrade elevations/depths as shown on the Drawings.
- 2. During construction, excavation and fill shall be performed in a manner and sequence that will provide proper drainage at all times.
- 3. Excavated materials shall be segregated as shown on the Drawings.
  - a. Refer to Section 01600, "Material Handling and Management", for additional information.

# B. General Site Excavation/Grading:

- 1. Before removal of bitummous materials, a neat saw cut shall be performed to provide for the complete removal of the asphalt material without damage to the remaining adjacent material.
- 2. The work includes a total excavation depth of approximately 20 feet bgs of soils/materials which shall be completed as shown on the Contract Drawings. Phasing of the work will allow for excavation and staging of both chromium impacted and non-chromium impacted soils/materials for future reuse on-site as backfill or for disposal.
- Excavated material containing excess water shall be mixed with dryer soils and or absorbents prior to loading. Prior to off-site transportation and disposal, the Contractor shall inspect the truck to ensure that soil shipped off-site for disposal does not contain standing water.

#### 3.08 POST-EXCAVATION VERIFICATION/CONFIRMATION SAMPLING

A. Post-excavation verification/confirmation sampling will not be conducted following completion of specified excavation activities; however, the Contractor shall not begin backfilling excavations prior to review and acceptance by the Engineer.

### 3.09 TRANSPORTATION AND DISPOSAL OF EXCAVATED MATERIALS

- A. Honeywell shall arrange for the off-site transportation and disposal of chromium impacted solid waste materials (exclusive of cleared materials, asphalt and concrete debris, and general rubbish/trash), under separate contract.
- B. The Contractor shall be responsible for coordination and day to day scheduling of Honeywell's designated transporters for chromium impacted solid waste materials.
- C. The Contractor shall provide all equipment, labor, and personnel necessary to load the transporter's trucks and/or containers in a timely manner.

#### 3.10 SUBGRADE PREPARATION

# A. General:

- 1. Remove vegetation, debris, unsatisfactory soils/materials, obstructions, and deleterious materials from subgrade surfaces prior to placement of fills.
- 2. Bench, plow, strip, scarify, or break-up sloped surfaces steeper than 1 vertical to 4 horizontal so that fill material will bond with existing surface.

# B. Subgrade Compaction:

- 1. Prior to placing Common Borrow, subgrade surfaces shall be compacted to a firm and unyielding condition, as approved by the Engineer.
  - a. The Engineer's subgrade evaluation shall include visual observations, hand-rod probing, and/or compaction testing
- Subgrade surfaces shall be relatively smooth/even, free of loose soil, ponded water, and debris. Any loose, soft, wet, frozen, or otherwise unsuitable/unsatisfactory soils or materials observed should either be recompacted or undercut to a suitable subgrade, as approved by the Engineer.
- 3. Any undercut/excavated material should be replaced/backfilled with Common Borrow, as approved by the Engineer.
  - a. Fill materials shall be placed and compacted as specified herein.

## 3.11 PLACEMENT OF FILL MATERIALS

#### A. General:

- 1. Place specified fill materials in lifts as specified herein as required to achieve specified subgrade elevations.
- 2. Do not place fill material on surfaces that are muddy, frozen, or contain frost or ice.
- 3. Backfill excavations as promptly as work permits, but not until completion of the following:
  - a. Acceptance by Engineer of any construction below finish grade.
  - b. Removal of trash and debris.

#### B. Fill Placement:

- 1. Place fill materials in layers not more than 12 inches (prior to compaction) for material to be compacted by heavy compaction equipment (i.e. vibratory roller, sheepsfoot roller, etc.), unless otherwise specified.
- Place fill materials in layers not more than 8 inches (prior to compaction) for material to be compacted by hand-operated walk-behind equipment, unless otherwise specified.
- Before compaction, moisten or aerate each layer as necessary to provide the optimum moisture content. Compact each layer to required percentage of maximum dry density (Sub-Part 3.12).

#### 3.12 COMPACTION

# A. General:

1. Provide soil compaction during construction as necessary to achieve minimum percent/degree of compaction, as specified herein.

- B. Percent Compaction Requirements:
  - All structural fill shall be compacted to at least 95% maximum dry density as determined by ASTM D 1557, unless otherwise approved by the Engineer.
  - All non-structural fill shall be compacted to at least 90% maximum dry density as determined in accordance with ASTM D 698, unless otherwise approved by the Engineer.

# C. Moisture Control:

- 1. Where the subgrade or a layer of fill/backfill must be moisture-conditioned before compaction, uniformly apply water to the surface, in proper quantities to prevent free water appearing on surface during or subsequent to compaction operations.
- 2. Remove and replace, or scarify and air dry, soil material that is too wet to permit compaction to specified density.
- Soil material that has been removed because it is too wet to permit
  compaction may be stockpiled as specified herein or spread and allowed to
  dry. Assist drying by discing, harrowing, or pulverizing until moisture
  content is reduced to a satisfactory level.

# 3.13 FIELD QUALITY CONTROL TESTING

- A. Quality Control Testing During Construction:
  - Allow testing service to examine and test subgrade surfaces and fill/backfill layers. Before further construction work is performed, test results meeting the requirements of Sub-Parts 3.10 and 3.12 of this Section shall be obtained.
  - Perform field density tests on imported materials in accordance with ASTM D 2922 (nuclear method), or other Engineer approved methods, as applicable.
    - a. For each layer of fill placed, conduct at least 1 compaction test for every 2,500 square feet, but in no case less than 3 tests per lift.
    - b. Re-used on-site historic fill material will not be tested for compaction.
  - 3. If in opinion of Engineer, based on testing service reports and inspection, subgrade soils or fill/backfill materials which have been placed are below specified density, the Contractor shall provide additional compaction and testing at no additional expense to the Honeywell.

#### 3.14 ASPHALT RESTORATION

A. Asphalt areas shall be restored as indicated in the Construction Documents.

#### 3.15 TOPSOILING

Refer to Section 02900, "Topsoil and Seeding".

# 3.16 FINAL GRADING

#### A. General:

 The Contractor shall uniformly grade areas within the Limits of Work/Disturbance, as shown on the Drawings. Smooth finished surface within specified tolerances, with uniform levels or slopes between points where elevations are shown, or between such points and existing grades.

# 3.17 MAINTENANCE

- A. Protection of Graded Areas:
  - Protect newly graded areas from traffic and erosion. Keep free of trash and debris.
- B. Repair and re-establish grades in settled, eroded, and rutted areas to specified tolerances.
- C. Reconditioning Compacted Areas:
  - Where completed compacted areas are disturbed by subsequent construction operations or adverse weather, scarify surface, re-shape, and compact to required density prior to further construction.

-- END OF SECTION--

#### SECTION 02372

# CAP GEOMEMBRANE LINER

#### PART 1 - GENERAL

# 1.01 DESCRIPTION

Work provided in this Section includes furnishing labor, materials, equipment and incidentals required to install a 40-mil textured (both sides) Linear Low Density Polyethylene (LLDPE) geomembrane as part of the multi-layer cap construction as shown on the Drawings and as specified herein.

#### 1.02 RELATED WORK SPECIFIED ELSEWHERE

A. Section 01330: Submittal Procedures

B. Section 02315: Earthwork

C. Section 02374: Geocomposite Drainage Layer

#### 1.03 REFERENCES

The publications listed below, latest edition unless otherwise noted, form a part of this specification to the extent referenced. The publications are referred to in the text by the basic designation only.

# AMERICAN SOCIETY FOR TESTING AND MATERIALS (ASTM)

ASTM D 698	Standard Test Method for Laboratory Compaction Characteristics of Soil Using Standard Effort (12,400 ft-lbs/ft <sup>3</sup> (600 kN-m/m <sup>3</sup> )
ASTM D 792	Standard Test Methods for Density and Specific Gravity (Relative Density) of Plastics by Displacement
ASTM D 1004	Standard Test Method for Initial Tear Resistance of Plastic Film and Sheeting
ASTM D 1238	Standard Test Method for Flow Rates of Thermoplastics by Extrusion Plastometer
ASTM D 1505	Standard Test Method for Density of Plastics by the Density-Gradient Technique
ASTM D 1603	Standard Test Method for Carbon Black in Olefin Plastics
ASTM D 3895	Standard Test Method for Oxidative-Induction Time of Polyolefins By Differential Scanning Calorimetry
ASTM D 4218	Standard Test Method for Determination of Carbon Black Content in Polyethylene Compounds by the Muffle-Furnace Technique

ASTM D 4437	Standard Practice for Determining the Integrity of Field Seams Used in Joining Flexible Polymeric Sheet Geomembranes		
ASTM D 4833	Standard Test Method for Index Puncture Resistance of Geotextile, Geomembranes and Related Products		
ASTM D 5321	Standard Test Method for Determining the Coefficient of Soil and Geosynthetic or Geosynthetic and Geosynthetic Friction by the Direct Shear Method		
ASTM D 5323	Standard Practice for Determination of 2% Secant Modulus for Polyethylene Geomembranes		
ASTM D 5596	Standard Test Method for Microscopic Evaluation of the Dispersion of Carbon Black in Polyolefin Geosynthetics		
ASTM D 5617	Standard Test Method for Multi-Axial Tension Test for Geosynthetics		
ASTM D 5721	Standard Practice for Air-Oven Aging of Polyolefin Geomembranes		
ASTM D 5885	Standard Test method for Oxidative Induction Time of Polyolefin Geosynthetics By High-Pressure Differential Scanning Calorimetry		
ASTM D 5994	Standard Test Method for Measuring the Core Thickness of Textured Geomembrane		
ASTM D 6392	Standard Test Method for Determining the Integrity of Nonreinforced Geomembrane Seams Produced Using Thermo- Fusion Methods		
ASTM D6693	Standard Test Method for Determining Tensile Properties of Nonreinforced Polyethylene and Nonreinforced Flexible Polypropylene Geomembranes		
GEOSYNTHETIC RESEARCH INSTITUTE (GRI) STANDARDS			
GRI GM11	Accelerated Weathering of Geomembranes using a Fluorescent UVA-Condensation Exposure Devise		
GRI GM12	Measurement of the Asperity Height of Textured Geomembranes Using a Depth Gage		
GRI GM17	Test Properties, Testing Frequency and Recommended Warranty for Linear Low Density Polyethylene (LLDPE) Smooth and Textured Geomembranes		

#### 1.04 SUBMITTALS

Submit the following in accordance with Section 01330, "Submittal Procedures".

- A. Submittals relating to liner Manufacturer and liner material:
  - 1. Manufacturing:
    - List of material properties of the liner proposed for the project meeting the requirements herein with attached certified test results.
    - b. Manufacturer's quality control program and manual including description of in-house laboratory facilities.
    - c. A list of ten completed facilities totaling a minimum of ten million square feet, for which the Manufacturer has manufactured LLDPE geomembrane. The following information shall be provided for each facility.
      - 1. Name and purpose of facility, its location and date of installation.
      - Name of Owner, Project Manager, Design Engineer and Installer.
      - 3. Geomembrane thickness and surface area.
    - d. Qualifications statement in accordance with Section 1.06 "Qualifications".
  - 2. The origin of the resin to be used in the manufacturing of geomembrane used on-site including the suppliers name and production plant, as well as brand name and tracking number.
  - 3. Copy of quality control certificates in conformance with Section 2.01. Certifications that the LLDPE geomembrane and extrudate produced for this project have compatible properties. Quality control reports for the time period materials were produced for this project.
  - 4. A "Sample Warranty" in accordance with Section 1.08.
  - 5. Prior to shipment of liner material to the site, provide 5 samples (roll width by 3 feet) from 5 random rolls to be provided. Only ship to site material that is approved by the Contractor.
- B. Submittals relating to the Installer:
  - 1. Installation Capabilities:
    - a. Information on equipment and personnel.
    - b. Anticipated average daily production.
    - c. Number of crews employed and number available for this work.
    - d. Qualifications in accordance with Section 1.06 "Qualifications".
  - 2. A list of five completed facilities totaling 2 million square feet for which the Installer has installed LLDPE geomembrane. The following information shall be provided for each facility:
    - a. Name and purpose of facility, its location and date of installation.
    - b. Name of Owner, Design Engineer, Manufacturer and name and telephone number of Manufacturer's Representative at the facility who can discuss the project.
    - c. Surface area of the installed LLDPE geomembrane.
    - d. Type of seaming, patching and tacking equipment.
    - e. A copy of the Manufacturer's certification or approval letter.

- C. Within 2 days prior to liner installation submit the following:
  - 1. Shop Drawings:
    - a. Proposed panel layout showing the installation layout identifying field seams as well as any variance or additional details which deviate from the Drawings.
    - b. Details of seaming the geomembrane, anchoring, connections, penetrations and other construction details, which deviate from these specifications.
  - 2. Installation Quality Control:
    - a. A quality control manual that specifically defines the quality control program during installation for this project. The manual shall include daily procedures, welding techniques, field testing procedures, lab testing procedures, specific steps that are to be taken in the event of a failure or defect, personnel requirements, levels of authority and other information necessary to ensure a high quality geomembrane installation.
    - b. Resume of the Installation Supervisor to be assigned to and on-site during the project.
    - c. Resume of the Master Seamer to be assigned to and on-site during the project.
    - d. A list of personnel performing field seaming operations along with pertinent experience information.

# 1.05 QUALITY CONTROL

- A. In addition to Manufacturer and Installer requirements for qualifications and certification specified in Paragraph 1.06, Quality Control consists of conformance testing of the material prior to delivery to the site and field quality control during installation.
- B. Manufacturer conformance testing requirements are specified in Paragraph 2.02. The purpose of conformance testing is to verify that the supplied material conforms to the Specifications and to the Manufacturer's quality control certificates.
- C. Field quality control testing requirements are specified in Paragraph 3.06 and 3.07. The purpose of field quality control procedures is to verify that the geomembrane has been installed in accordance with the specifications and Manufacturer's recommendations.
- D. Field Quality Control Forms:

  The forms in attached Appendix A shall be used for field installation documentation. Alternative forms may be used for documentation as submitted and approved by the Contractor.
- E. Geomembrane Quality Control Documentation:
  - 1. Project Files:
    - a. Two duplicate project files shall be maintained. One shall be maintained by the Contractor's Field Representative and the other shall be maintained by the Installer. The Installer shall provide the Contractor's Field Representative with complete daily documentation by the end of the following work day. At the end of each work week, the Contractor and Installer will update and

- check the files to assure that copies of pertinent project information are included in each file.
- b. Blank copies of the project forms shall be available onsite throughout the duration of the project and are included in attached Appendix A.

# 1.06 QUALIFICATIONS

A. Manufacturer:

The Manufacturer of the lining material described hereunder shall have previously demonstrated its ability to produce this geomembrane by having at least 5 years continuous experience in the manufacturing of LLDPE geomembrane and successfully manufactured a minimum of 10 million square feet of similar material for hydraulic liner installations.

B. Installer:

The Installer shall be the Manufacturer or a Manufacturer approved Installer trained to install the Manufacturer's geomembrane. Installation shall be performed under the constant direction of a single Installation Supervisor who shall remain on site and be in responsible charge, through the subgrade approval, geomembrane installation, for geomembrane layout, seaming, patching, testing, repairs and other site activities required by the Installer. The Installer shall also provide a Master Seamer (who may also be the Installation Supervisor). The Installation Supervisor/Master Seamer shall have installed or supervised the installation and seaming of a minimum of two million square feet of LLDPE geomembrane liner.

# 1.07 DELIVERY, STORAGE AND HANDLING

- A. The geomembrane rolls shall be packaged and shipped by appropriate means to prevent damage of the geomembrane rolls. Off-loading, handling, and storage of the geomembrane is the responsibility of the Installer. The Installer shall be responsible for replacing any damaged or unacceptable material at no additional cost to the Contractor.
- B. Roll Identification:

The Manufacturer shall provide geomembrane rolls marked or tagged with the following information:

- 1. Manufacturer's name;
- 2. Product identification;
- 3. Thickness:
- 4. Roll dimensions;
- 5. Manufacturer's roll and lot number; and
- 6. Date of manufacture.
- C Damage during off-loading shall be documented by the Contractor's Field Representative. Damaged rolls must be separated from the undamaged rolls and removed by the Manufacturer.
- D. The geomembrane rolls shall be stored so as to be protected from puncture, dirt, grease, water, mud, mechanical abrasions and excessive heat or cold that may damage the geomembrane material. The rolls shall be stored on a prepared surface (not wooden pallets or hard abrasive surfaces) and shall not be stacked more than two rolls high.

#### 1.08 MATERIAL WARRANTY

The LLDPE geomembrane Manufacturer shall warrant the geomembrane against manufacturing defects and material degradation under outdoor exposure for a period of 5 years on a prorated basis from the date of final payment and acceptance. The Manufacturer shall repair or replace, including material and labor, at no expense to the Owner, any material which fails from the above causes within the warranty period. The Manufacturer shall furnish a written warranty covering the requirements of this Paragraph.

#### 1.09 GUARANTEE

The Installer shall guarantee the LLDPE geomembrane against defects in installation and workmanship for the period of 1 year commencing with the date of final payment and acceptance by the Contractor. The guarantee shall include the services of qualified personnel, all materials required for the repairs and testing at no expense to the Contractor.

#### 1.10 DEFINITIONS AND RESPONSIBILITIES

#### A. Contractor:

The Contractor is the firm or corporation with whom the Owner has entered into agreement to construct the project. The Contractor is responsible for review of submittals by the Manufacturer and the Installer as required by the Specifications. The Contractor is also responsible for scheduling and coordination of the required work with the Manufacturer and the Installer to complete the project.

- B. Contractor's Field Representative:
  - The Contractor's field representative shall oversee the installation of the geomembrane by the Installer. The Contractor's field representative will be responsible for inspections and reviewing testing results for conformance with the specified requirements. The Contractor's field representative will compile QC test results daily and document all QC activities in weekly reports.
- C. Engineer:

The Engineer shall be the individual or firm responsible for the design and preparation of the project's Contract Drawings and Specifications and shall provide technical guidance and review when required.

- D. Manufacturer:
  - The Manufacturer is the firm or corporation contracted by the Contractor for production of the geomembrane material to be used in the project. The Manufacturer shall produce a consistent product meeting or exceeding the project specifications and shall provide quality control documentation for the product specified herein.
- E. Installer:

The Installer is the firm or corporation contracted by the Contractor for installation of the geomembrane. The Installer shall be the Manufacturer or a Manufacturer approved Installer trained and certified to install the Manufacturer's geomembrane. The Installer shall be responsible for field handling, storing, placing, seaming, sampling, testing, protecting and other aspects of the geomembrane installation.

F. Quality Control Laboratory:
An independent Quality Control Laboratory (QCL) hired by the Contractor to perform conformance testing of the liner material with demonstrated qualifications for conducting required testing.

#### PART 2 - PRODUCTS

#### 2.01 MATERIALS

#### A. General:

- The resin from which the geomembrane is made shall generally be in the density range of 0.926 g/cc or lower, and have a melt index value per ASTM D 1238 of less than 1.0 g/10 min. Formulated sheet density shall be 0.939 g/cc or lower.
- 2. The blended resin shall contain two to three percent carbon black, antioxidants and heat stabilizer, but no fillers or extenders. The resin shall be
  virgin material, with no more than ten (10) percent rework. If rework is
  used, it must be of the same formulation as the parent material. No postconsumer resin of any type shall be added to the formulation.
- 3. The geomembrane material shall be so produced as to be free of holes, blisters, thin areas, inconsistent texturing, undispersed raw materials, or any sign of contamination by foreign matter.
- 4. The sheets shall be manufactured in a minimum 15-ft seamless width.

# B. Properties:

- The geomembrane rolls shall be textured LLDPE and shall meet the specified physical, mechanical, and chemical property requirements listed in attached Table 02372-1. Manufacturing Quality Control testing shall be conducted at the frequencies recommended in GRI GM 17 unless otherwise noted.
- 2. Interface Strength Requirements: In addition to the general material properties requirements, the Manufacturer shall provide geomembrane material meeting the following minimum project-specific interface strength requirements when required:

Interface	Peak Shear Strength <sup>1</sup>	Residual Shear Strength <sup>1</sup>
Geocomposite/Geomembrane Geomembrane/Soil <sup>4</sup>	$\delta = 26$ degrees $\delta = 26$ degrees	$\delta$ = 22.5 degrees $\delta$ = 22.5 degrees

#### Notes:

- 1. Conducted in accordance with ASTM D 5321. Cohesion = 0 conditions.
- 2. Site-specific soils taken from samples used for borrow source testing in Specification 02315 will be provided to the QCL along with the Manufacturer provided geomembrane material. The interface friction testing between the Textured Geomembrane to Geocomposite Drainage Material and the Textured Geomembrane to Site-specific Soil used at the site shall be performed in accordance with the requirements of this Section. Both interfaces shall demonstrate adequate interface

friction and cohesion to provide an acceptable factor of safety. The interface friction and cohesion values obtained by the Contractor from quality control testing, as described in this Section, shall be evaluated by the Engineer. Any materials that have been placed and do not provide an acceptable factor of safety shall be removed or reworked by the Installer at no additional cost to the Contractor.

- 3. Site-specific testing shall be conducted at the frequency of 1 test/100,000 square feet per soil material.
- Soils includes base soil (cushion or subgrade) or cover soil where used. Interface
  Friction Textured Geomembrane to Geocomposite and Geomembrane to Site-specific
  Soil
- 5. For textured LLDPE; perform test at normal stresses of 1.5, 3, and 4.5 psi with a displacement rate of at least 0.2 in/min, under inundated conditions, report peak and residual values.
- 6. Site-specific soil material shall be compacted to 90% of density, as a percentage of the maximum dry density as determined by ASTM D 698 with the moisture content of a maximum of 3% wet of optimum.

#### C. Other Materials:

- Extrudate welding rods (for fusion welds) shall be compatible and similar
  to the geomembrane and supplied by the Manufacturer and shall be
  delivered in the original sealed containers. Each container shall have a
  label bearing the brand name, Manufacturer's lot number and complete
  directions as to proper storage.
- Boots and shrouds for pipe penetration shall fit snugly around the pipe.
   Prefabricated material shall be designed to fit site specific conditions for the intended slope and size of pipe and be made of compatible and identical materials as the geomembrane.

# 2.02 CONFORMANCE TESTING

#### A. Tests:

Conformance testing shall be performed by the independent Quality Control Laboratory (QCL) provided and paid for by the Contractor. The Manufacturer shall obtain the samples from the roll, mark the machine direction and identification number and ship the samples to the QCL. The following conformance tests shall be conducted at the laboratory prior to shipment to the site:

- Thickness
- 2. Density
- 3. Tensile properties
- 4. Tear resistance
- 5. Punture resistence
- 6. Carbon black content
- Carbon black dispersion
- 8. Asperity height
- 9. Interface Strength

# B. Frequency:

These conformance tests shall be performed in accordance with Table 02372-1 and paragraph 2.1.B.2 for interface strength, at a frequency of one sample per per 100,000 square feet unless otherwise noted or approved by the Contractor.

C. Acceptance or Rejection:

Conformance test results shall be reviewed by the Contractor and accepted or rejected, prior to shipment of the geomembrane. Test results shall meet, or exceed, the property values listed in Table 02372-1. The course of action implemented for retesting failing tests shall be approved by the Contractor. In case of failing test results, the Manufacturer may request that another sample be retested by the independent laboratory with Manufacturer's technical representative present during the testing procedures. This retesting shall be paid for by the Manufacturer. The Manufacturer may also have the sample retested at two different laboratories approved by the Contractor, paid for by the Manufacturer. If both laboratories report passing results, the material shall be accepted. If both laboratories do not report passing results, geomembrane material from the lot or bracketed square footage representing the failing sample will be considered out of specification and rejected.

#### PART 3 - EXECUTION

# 3.01 SUBGRADE PREPARATION

- A. Preparation of the subgrade using cushion fill for the cover system geomembrane (40-mil geomembrane) shall be as specified in Section 02315, "Earthwork".
- B. The surface of the subgrade shall be smooth, uniform, relatively free from abrupt changes in grade, rocks and stones greater than 1/2-inch for 40-mil geomembrane, sharp objects, debris and deleterious materials. During actual placing and seaming of the geomembrane, the subgrade surface shall be kept free of standing water. If the subgrade below the geomembrane becomes wet and unstable, it shall be recompacted in accordance with Section 02315, "Earthwork". Before the geomembrane installation begins, the Contractor and Installer shall verify and sign off that the surface area to be lined has been properly prepared.

# 3.02 ANCHOR TRENCH

- A. The anchor trench shall be constructed as shown on the Drawings and/or as specified herein.
- B. The anchor trench shall be adequately drained to prevent water ponding and softening of adjacent soils. The anchor trench shall be backfilled and compacted.
- C. Geosynthetic material in the anchor trench shall be temporarily anchored with sandbags or other suitable materials until final approvals are obtained.
- D. Backfilling of the anchor trench shall be conducted when the geomembrane is in its most contracted (taut) state.
- E. Care shall be taken when backfilling and compacting the trenches to prevent any damage to the lining materials.

# 3.03 GEOMEMBRANE PLACEMENT

A. Weather Conditions:

Geomembrane placement shall not proceed at an ambient temperature below 32 degrees F or above 104 degrees F unless otherwise authorized, in writing, by the Contractor. Geomembrane placement shall not be performed during precipitation,

excessive moisture, in an area of ponded water, or excessive winds that adversely affect the geomembrane placement.

# B. Method of Placement:

- 1. Each panel of the geomembrane shall be rolled out and installed in accordance with the approved shop drawings prepared by the Installer. The layout shall be designed to keep field seams of the LLDPE geomembrane liner to a minimum and consistent with proper methods of LLDPE geomembrane installation. Panel layout and deployment shall be such that seams run down slope (i.e., perpendicular to top of slope). End seams across slopes greater than 25 percent shall be avoided. See additional seam requirements in Section 3.04.
- 2. Geomembrane rolls shall be placed in a manner to prevent the material from being stretched during deployment.
- 3. The Contractor's field representative shall inspect each panel, after placement and prior to seaming, for damage and/or defects. Also, inspect geomembrane prior to geocomposite drainage layer installation. Defective or damaged panels shall be replaced or repaired, in accordance with Section 3.7.7 of the specifications.
- 4. The Installer shall avoid dragging the geomembrane sheets on rough soil subgrade.
- 5. Geomembrane shall be anchored as shown on the Drawings and/or consistent with Manufacturer's recommendations.
- 6. Personnel working on the geomembrane shall not smoke, wear damaging shoes or involve themselves in any activity that may damage the geomembrane.
- 7. Edges and large exposed areas of the geomembrane shall be properly weighted to avoid uplift due to wind and to prevent lateral movement of the geomembrane when no anchor trench is to be constructed.
- 8. Vehicular traffic except for proper installation vehicles (ATVs) across the geomembrane shall not be allowed. Any vehicle used prior to or after liner placement shall be first approved by the Contractor's field representative.
- 9. Repaired areas and destructive sample locations shall be recorded and indicated on the as-built drawings.
- 10. When tying into previously installed geomembrane, excavation, if required, adjacent to installed liner shall be performed by hand to prevent damage.
- 11. The geomembrane shall be kept free of debris, unnecessary tools and materials. In general, the geomembrane area shall remain neat in appearance.
- 12. Equipment necessary to perform the installation (generators, compressors, etc) at a minimum shall have a scrap geomembrane sheet placed underneath to protect the installed geomembrane from possible damage.
- 13. No welder or testing equipment shall be allowed to remain on top of the installed geomembrane overnight. Equipment must be removed and stored off the installed geomembrane.
- 14. No fueling of equipment will be allowed on top of the installed geomembrane. No fuel containers shall be allowed on the geomembrane.

# C. Liner Boots (Penetrations):

- LLDPE boots or shrouds for liner penetrations shall be furnished and installed where indicated on the Drawings. Prefabricated material shall be designed to fit site specific conditions for the intended slope and size of pipe and be made of compatible and similar materials as the geomembrane.
- 2. The geomembrane end of the boots shall terminate in a skirt section suitable for welding to the geomembrane liner. The overlap between the boot and the geomembrane shall be approximately 18-in. The boot shall be welded to the geomembrane as specified herein.
- 3. Boots and shrouds shall fit snugly around the pipe, pole, wells or vaults.
- 4. A neoprene rubber gasket and/or silicone caulking shall be used between the boot or shroud and the penetration structure and secured with a 1-in wide stainless steel clamp. An LLDPE sacrificial sheet shall be used between the boot or shroud and the clamp for protection.
- 5. For pipes, poles, wells, vaults larger than 4-in diameter, a second clamp shall be used. The fastener of the second clamp shall be located on the opposite side from the first clamp, to compensate for uneven pressure and elongation.

#### 3.04 FIELD SEAMS

- A. Individual panels of geomembrane shall be laid out and overlapped by a minimum of 4-inches prior to welding. The area to be welded shall be cleaned and prepared in accordance with the quality control welding procedures approved by the Contractor's field representative.
- B. Double track hot wedge fusion welds shall be used for straight long seams to the maximum extent possible.
- C. Extrusion welds shall be used in areas inaccessible for double track hot wedge fusion welding, including patches, repairs and penetration boots.
- D. The welding equipment used shall be capable of continuously monitoring and controlling the temperatures in the zone of contact where the machine is actually fusing the geomembrane material so as to ensure that changes in environmental conditions will not affect the integrity of the weld.
- E. No "fish mouths" or wrinkles will be allowed within the seam area. Where "fish mouths" or wrinkles occur, the material shall be cut, overlapped and an extrusion weld patch shall be applied. Welds upon completion of the work shall be tightly bonded. Any geomembrane area showing injury due to excessive scuffing, puncture, or distress from any cause shall be replaced or repaired with an additional piece of geomembrane. The number of patches per 100-ft length of seam length shall not exceed five. If more than five patches per 100-ft length are necessary, then the entire 100-ft length of seam shall be removed. Further welding will cease at this time and the Contractor's field representative shall be notified.
- F. Seams shall have a seam number that corresponds with the panel layout numbers. The numbering system shall be used in the development of the as-built drawings. Seam numbers shall be derived from the combination of the two panel numbers that are to be welded together. Patches, boots and repairs shall be numbered using a system that includes the panel number where the patch, boot or repair is located.

- G. Fusion welded "T" seams (i.e., the result of the geomembrane panels placed perpendicular to each other) shall be double welded where possible. The extrusion process shall be used for the second weld.
- H. Extrudate shall be free of dirt, dry and protected from damage.
- I. If an extrusion welder is stopped for longer than one minute, it shall be purged to remove heat degraded extrudate. Purged extrudate shall not be placed on the installed geomembrane.
- J. Seams constructed on sloped surfaces shall be perpendicular to the top and toe of the slope (vertical seams).
- K. Panels placed on sloped surfaces (steeper than 25%) shall extend a minimum of 5-ft inward (on the flat) from the top of slope or edge of trench.
- L. End seams shall be staggered a minimum of 5-ft in length between contiguous panels. No end seams are allowed on slopes 25 percent (4 horizontal and 1 vertical) or greater, unless otherwise approved by the Contractor.
- M. To prevent moisture buildup during fusion welding, it may be necessary to place a movable protective layer of plastic (skid sheet) directly below each overlap of geomembrane that is to be seamed.
- N. Seam welds shall extend the full extent into the anchor trench.
- O. Factory seams, field seams and repair welds shall meet seam strength requirements specified in Table 02372-2.
- P. Seams shall be "shingled" or "rain-lapped."

#### 3.05 SEAMING WEATHER CONDITIONS

- A. Normal Weather Conditions:
  - I. The normal required weather conditions for seaming are:
    - Ambient temperature higher than 32 degrees F and lower than 104 degrees F.
    - b. No precipitation or other excessive moisture, such as fog or dew.
    - c. No excessive winds.
  - These weather conditions shall be fulfilled during seaming process.
- B. Cold Weather Conditions:
  - I. If the ambient air temperature is below 32 degrees F, the following procedures shall be implemented:
    - a. Preheating the surface of the geomembrane to achieve normal temperature range.
    - b. Preheating may be waived by the Contractor's field representative if the Installer demonstrates that satisfactory welds of equivalent quality may be obtained without preheating at the expected temperature of installation.
    - c. Preheating devices shall be approved by the Manufacturer.
    - d. Care shall be taken to assure that surface temperatures are not lowered below the minimum required surface temperature for welding due to winds.
    - e. Additional destructive test samples shall be taken at the discretion of the Contractor's field representative.
    - f. Test seams, as described in Paragraph 3.6.1, shall be performed under similar ambient temperature conditions as the actual seams.

# C. Warm Weather Conditions:

- 1. If the ambient air temperature is above 104 degrees F, no seaming of geomembrane shall be permitted unless the Installer can demonstrate, to the satisfaction of the Contractor's field representative that geomembrane seam quality is not adversely impacted.
- 2. Test seams shall be performed under similar ambient air temperature conditions as the actual seams.
- 3. Additional destructive tests shall be taken at the discretion of the Contractor's field representative.

# 3.06 FIELD QUALITY CONTROL

# A. Start-up Testing:

- 1. A test weld 3-ft long from each welding machine shall be run upon the beginning of each shift and every five hours thereafter, under the same conditions as exist for the geomembrane welding. The test weld shall be marked with date, time of day, Seamer's initials, temperature and speed settings (for fusion welds) or temperature and preheat settings (for extrusion welds), and machine number. The Installer shall provide a calibrated tensiometer, on-site before and during geomembrane installation for the purpose of testing samples. Six 1-in wide specimens shall be cut from each test weld and tested on-site in the presence of the Contractor's field representative (three for peel and three for shear strength) in accordance with Table 02372-2. To account for minor variations in conditions, the Seamer may reduce the weld speed by a maximum of 15% without the need to perform additional test welds.
- 2. Test seams shall be performed under the same conditions as the actual seams and shall be at least 3-ft long and 1-ft wide after seaming. Material for test seams shall be cut out of the approved geomembrane rolls.

# B. Nondestructive Seam Testing:

 The Installer shall perform a nondestructive test on field seams over their full length. The purpose of this test is to assure continuity and integrity of the seams. Vacuum and air pressure tests shall be used for nondestructive testing. The vacuum test shall be used for extrusion welds. The air pressure test shall be used for double track fusion welds.

#### Vacuum Testing:

- a. Equipment for testing single wedge fusion seams and extrusion seams shall be comprised of the following:
  - A vacuum box assembly consisting of a rigid housing, a transparent viewing window, a soft rubber gasket attached to the bottom, port hole or valve assembly and a vacuum gauge.
  - 2. A vacuum tank and pump assembly equipped with a pressure controller and pipe connections.
  - 3. A rubber pressure/vacuum hose with fittings and connections.
  - 4. A plastic bucket and wide paint brush or mop.
  - A soapy solution.

- b. The following procedures shall be followed by the Installer:
  - 1. Excess sheet overlap shall be trimmed away.
  - 2. Clean the window, gasket surfaces and check for leaks.
  - 3. Energize the vacuum pump and reduce the tank pressure to approximately 5 psi.
  - 4. Wet a strip of geomembrane approximately 12-in by 48-in (length of box) with the soapy solution.
  - 5. Place the box over the wetted area and compress.
  - 6. Close the bleed valve and open the vacuum valve.
  - 7. Ensure that a leak-tight seal is created.
  - 8. For a minimum period of 10 seconds, examine the geomembrane through the viewing window for the presence of soap bubbles.
  - 9. If no bubbles appear after 10 seconds, close the vacuum valve and open the bleed valve, move the box over the next adjoining area with a minimum of 3-in overlap and repeat the process.
  - 10. Areas where soap bubbles appear shall be marked and repaired in accordance with Paragraph 3.7.7 and then retested.
- c. If the seam is not accessible to vacuum box equipment and cannot be tested prior to final installation, the seaming operations shall be observed by the Contractor's field representative for uniformity and completeness.
- 3. Air Pressure Testing (for double track fusion seams only):
  - a. The following procedures are applicable to those processes which produce a double seam with an enclosed space.
  - b. Equipment for testing double fusion seams shall be comprised of the following:
    - 1. An air pump equipped with pressure gauge capable of generating and sustaining a pressure between 25 and 30 psi and mounted on a cushion to protect the geomembrane.
    - 2. A manometer equipped with a sharp hollow needle, or other approved pressure feed device.
  - c. The following procedures shall be followed by the Installer:
    - 1. Seal both ends of the seam to be tested. The length of seam shall not exceed 500-ft without approval by the Contractor's field representative.
    - 2. Insert needle or other approved pressure feed device into the tunnel created by the double wedge fusion weld.
    - 3. Energize the air pump to a pressure between 25 and 30 psi. After allowing two minutes for relaxation, the pressure shall be monitored over a test period not less than five minutes.
    - 4. If the loss of pressure exceeds 4-psi or the pressure does not stabilize, the weld shall be considered faulty (unless the Installer can demonstrate that monitoring for an additional five minutes does not cause an additional loss in pressure in excess of 1 psi, and that the pressure

- stabilizes within the second monitoring period). Locate the faulty area, repair in accordance with Paragraph 3.7.7 and retest.
- 5. If the pressure loss is less than 4 psi after five minutes, cut the air channel on the opposite end the pressure device to confirm there is no blockage and verify the length of the seam tested. Remove needle of other approved pressured feed device and seal both ends with an extrusion weld. Remove needle or other approved pressure feed device and seal.

### 3.07 DESTRUCTIVE SEAM TESTING

### A. Purpose:

The purpose of the destructive testing is to evaluate seam strength properties. An initial minimum sampling interval of one test per 500-ft of performed seam length shall be used for a minimum start-up batch of 50 samples. With 0 to 1 failures out of 50 samples, the sampling interval may be increased to a maximum of one test per 1000-ft of seam length with the approval of the Contractor's field representative. With more than 4 failures out of 50 samples, the sampling interval may be decreased as determined by the Contractor's field representative. The location of samples shall be determined by the Contractor's field representative. Selection of such locations may be prompted by suspicion of overheating, contamination, or other potential cause that may adversely impact the welds. Location of samples shall not be revealed to Installer in advance. Sampling shall be performed by the Installer. Testing of field samples shall be performed by the Contractor's QCL.

### B. Sampling Procedures:

- 1. Samples shall be cut by the Installer at locations chosen by the Contractor's field representative as the seaming progresses.
- 2. The seams shall not be covered by another material before they have been tested and accepted by Contractor's field representative.
- Upon obtaining each sample, assign a number to the sample and mark it accordingly.
- Record sample location on layout drawing.
- 5. Record purpose of the sample, statistical routine or suspicious weld area.
- 6. Holes in the geomembrane resulting from destructive seam testing shall be immediately repaired in accordance with Paragraph 3.7.7.

### C. Size and Disposition of Samples:

- 1. Two samples, 12-inch wide by 6-inch shall be taken for field testing. Each of these samples shall be cut with a 1-in wide die, with the seam centered parallel to the width. The distance between these two samples shall be 36-in. If all samples pass the field test described in Paragraph 3.7.4, a sample for laboratory testing shall be taken from the 36-inch portion.
- 2. The laboratory sample shall be cut into three parts and distributed as follows:
  - a. One portion to the Installer for optional laboratory testing, 12-in by 12-in.
  - b. One portion for QCL testing, 12-in by 12-in.
  - One portion to the Contractor for archive storage, 12-in by 12-in.

### D. Field Testing:

- 1. The following shall be performed by the Installer in the presence of the Contractor's field representative:
  - The Installer shall cut six 1-in wide replicate specimens from the field testing samples to be tested for shear and peel strength, in accordance with the criteria set in Table 02372-2.
  - b. The Installer shall test three specimens for shear seam strength and three for peel strength. Replicate test specimens shall pass for the seam to be acceptable.
  - c. Samples shall be tested with a tensiometer equipped with a drive/pull apparatus adjusted to a pull rate of 20 inches per minute for both peel and sheer testing in accordance with ASTM D 6392. Each sample shall be tested until film tearing bond (FTB) is achieved. At a minimum, the required pass criteria for peel shall be as specified in Appendix A.

(Note: The machine shall be capable of pulling the geomembrane seams at both 2 or 20 inches per minute. At the start of the first production work day. If the results are similar, both numerically and visually, the specified test speed shall be 20 inches per minute for all field and laboratory destructive seam tests. If it appears that the faster speed may be affecting the testing results, then the specified speed shall be 2 inches per minute for all field and laboratory destructive seam testing.)

- d. Any specimen that fails through the weld or through the fusion at the weld sheet interface is a non-FTB break and shall be considered a failure even if it achieves the acceptable strengths.
- e. A specimen that does not break at the full extent of the test apparatus will be considered a passing test.
- f. Alternate testing to evaluate both sides of dual wedge welds.

### E. Quality Control Laboratory Testing:

- The Installer shall package and ship destructive test samples to the Contractor's independent Quality Control Laboratory (QCL) as directed by the Contractor's field representative by overnight delivery service. Shipping costs and destructive tests are to be paid by the Contractor.
- 2. Laboratory testing shall include shear and peel strength tests performed in accordance with ASTM D 6392. The minimum acceptable values obtained in these tests shall be in accordance with Table 02372-2.
- 3. At least five specimens shall be tested each for shear and peel strength. A passing test shall meet the minimum required values in the five specimens tested for each method.
- 4. The QCL shall provide verbal test results to the Contractor's field representative no more than 24 hours after they receive the samples. The Contractor's field representative shall review the laboratory results as soon as they become available.

### F. Procedures for Destructive Test Failure:

1. The following procedures shall apply whenever a sample fails a destructive test, whether that test is conducted in the field or by the QCL. The Installer has two options:

- a. The Installer can repair the seam between (1/2 distance or as directed by the Contractor's field representative) any two passing test locations in accordance with Paragraph 3.7.7.
- b. The Installer can retrace the welding path to an intermediate location a minimum of 10-ft on each side of the failed sample.
   The sample shall be tested in the field. Subsequent failure of test samples shall cause the testing to move further down the seam until the extent of faulty seam has been determined.
- Acceptable repaired seams shall be bound by two passing locations on each side of the original sample. In cases where repaired seam exceeds 150-ft, a sample taken from the zone in which the seam has been repaired must pass destructive testing. Repairs shall be made in accordance with Paragraph 3.7.7.
- 3. The Contractor's field representative shall document all actions taken in conjunction with destructive test failures.

### G. Repair Procedures:

- Any portion of the geomembrane exhibiting signs of any kind of defect, or failing a destructive or a nondestructive test, shall be repaired. Several procedures exist for the repair of these areas. The final decision as to the appropriate repair procedure shall be made by the Contractor's field representative.
- 2. The repair procedures available include:
  - Patching, used to repair large holes, tears, undispersed raw materials and contamination by foreign matter.
  - b. Spot welding or seaming, used to repair small tears, pinholes, or other minor, localized defects.
  - c. Capping, is used to repair large lengths of failed seams.
  - d. Removing bad seam and replacing with a strip of new material welded in place.
- 3. For any repair method, the following provisions shall be satisfied:
  - a. Surfaces of the geomembrane which are to be repaired using extrusion methods shall be abraded no more than one hour prior to the repair.
  - b. Surfaces shall be clean and dry at the time of the repair.
  - c. Seaming equipment used in repairing procedures shall be qualified.
  - d. Patches and caps shall extend at least 4-inches beyond the edge of the defect.
  - e. Patches shall have rounded corners.

### H. Repair Verification:

Each repair shall be numbered and logged by the Installer. Each repair shall be nondestructively tested using the methods described in Paragraph 3.6.2 as appropriate. Repairs which pass the nondestructive test shall be taken as an indication of an adequate repair. Repairs more than 150-ft long may be of sufficient length to require destructive test sampling, at the discretion of the Contractor's field representative. A failed test of the repaired section indicates that the repair shall be redone and retested until passing test results are achieved. The Contractor's field representative shall observe nondestructive testing of repairs. The Installer shall record the number of each repair, date and test outcome.

### I. Wrinkles:

Large wrinkles that remain in the sheet as result of temperature expansion or uneven surface preparation may need removal as determined by the Contractor's field representative in consideration of applied loads on the wrinkle. Should the wrinkle need removing, the lower down-slope edge of the wrinkle shall be cut, overlapped and repaired as described in 3.7.6. Both ends of the wrinkle repair shall be patched. Caution must be taken in removing any wrinkles. Wrinkles are needed to allow for future contraction of the geomembrane liner, especially in cold weather.

### 3.08 DISPOSAL OF WASTE MATERIAL

Upon completion of installation, the Installer shall properly remove and dispose of all trash, waste material, tools, and equipment used in connection with the performed work and shall leave the premises in a neat and acceptable condition.

### 3.09 AS-BUILT DRAWINGS AND INSTALLATION DOCUMENTATION

The Installer shall prepare and submit to the Contractor an as-built drawing reflecting the actual installation of geomembrane liner, including the location of seams, the location of destructive samples, and the location of repair work. The as-built drawing shall be submitted to the Contractor within seven days of the completion of the geomembrane. In addition, a copy of the complete installation documentation package will accompany the as-built drawing.

TABLE 02372-1 MATERIAL PROPERTIES LINEAR LOW DENSITY POLYETHYLENE (LLDPE) GEOMEMBRANE TEXTURED (Both Sides) SHEET

Property	Unit	Test Method	Value
Thickness – specified	Mils	ASTM D 5994	40
Thickness – min average.	Mils	ASTM D 5994	38
<ul> <li>lowest individual for 8</li> </ul>		1 GTT ( 5 6004	2.6
of 10 values	Mils	ASTM D 5994	36
<ul> <li>lowest individual for</li> </ul>		. CT. ( D. 500.)	2.4
any 10 values	Mils	ASTM D 5994	34
Asperity height (min. avg.)(1.2)	Mils	GRI GM12	10
Tensile Properties (min. avg.)(3)		ASTM D 6693	
1. 0. 1.001	11. /	(Type IV)	60
<ol> <li>Break Strength</li> </ol>	lb/in		60
2. Break Elongation	%		250
Tear			
Resistance (min. avg.)	dl	ASTM D 1004	22 .
· • • • • • • • • • • • • • • • • • • •			
Puneture			
Resistance (min. avg.)	lb	ASTM D 4833	44
Density (max.)	g/cc	ASTM D 1505/D 792	0.939
Carbon Black			
Content (range)	%	ASTM D 1603 <sup>(4)</sup>	2.0 to 3.0
comen (range)	,,		
Carbon Black			
Dispersion	N/A	ASTM D 5596	Note 5
2% Modulus (max.)	lb/in	ASTM D 5323	2400
O Mark - Tall who Till - (OTT)			
Oxidative Induction Time (OIT) (min. avg.) <sup>(6)</sup>			
- Standard OIT		ASTM D 3895	100
or		A31W D 3873	100
- High Pressure OlT		ASTM D 5885	400
riigh riossaro Orr		7.5.1 2 3 d d	
Axi-Symmetric Break Resistance			
Strain (min.)	%	ASTM D 5617	30
	, ,		•
Oven Aging at 85° C - retained		ASTM D 5721	
after 90 days (min. ave.) (9)			
- Standard OIT	%	ASTM D 3895	35
- High Pressure OIT	%	ASTM D 5885	60
-			
UV Resistance - High Pressure			
OIT - retained after 1600 hrs	%	ASTM D 5885	35
(min. ave.) <sup>(7)(8)</sup>			

### Table 02372-1 Notes:

- Of 10 readings, 8 of 10 must be ≥ 7 mils, and the lowest individual reading must be ≥ 5 mils.
- Alternate the measurement side for double sided textured sheet.
- Machine direction (MD) and cross machine direction (XMD) average values should be on the basis of 5 test specimens each direction. Break elongation is calculated using a gage length of 2.0 inches at 2.0 in /min.
- Other methods such as ASTM D 4218 (muffle furnace) or microwave methods are acceptable if an appropriate correlation to ASTM D 1603 (tube furnace) can be established.
- Carbon black dispersion (only near spherical agglomerates) for 10 different views: 9 in Categories 1 or 2 and 1 in Category
   3.
- The manufacturer has the option to select either one of the OIT methods listed to evaluate the antioxidant content in the geomembrane.
- The condition of the test should be 20 hr. UV cycle at 75° C followed by 4 hr. condensation at 60° C.
- 8. UV resistance is based on percent retained value regardless of the original HP-OIT value.
- It is also recommended to evaluate samples at 30 and 60 days to compare with the 90 day response.

The above tests shall be performed by the manufacturer of the LLDPE geomembrane for identification of the manufacturer's product. The above test results shall be submitted to the Contractor for approval of the product. The geomembrane to be supplied for the project shall meet these properties.

### TABLE 02372-2

# SEAM PROPERTIES LINEAR LOW DENSITY POLYETHYLENE (LLDPE) GEOMEMBRANE TEXTURED (Both Sides) SHEET

Property	Unit	Test Method		40-mil Value
Shear Strength (min. avg.)	lb/in	ASTM 6392	D	53
Peel Strength (min. avg.)	lb/in	ASTM 6392	D	44 & FTB

### -- END OF SECTION --

### SECTION 02374

### GEOCOMPOSITE DRAINAGE LAYER

### PART 1 - GENERAL

### 1.01 DESCRIPTION

Furnish labor, materials, tools and equipment and perform operations necessary to furnish, deploy, and install the geocomposite drainage layer (GDL) in the areas indicated on the contract drawings or as required to construct the multi-layer cap.

### 1.02 RELATED WORK SPECIFIED ELSEWHERE

Section 02315: Earthwork

Section 02372: Cap Geomembrane Liner

### 1.03 REFERENCES

The publications listed below, latest edition unless otherwise noted, form a part of this specification to the extent referenced. The publications are referred to in the text by the basic designation only.

### AMERICAN SOCIETY FOR TESTING AND MATERIALS (ASTM)

ASTM D 1238	Standard Test Method for Melt Flow Rates of Thermoplastics by Extrusion Plastometer
ASTM D 1505	Standard Test Method for Density of Plastics by the Density-Gradient Technique
ASTM D 1603	Standard Test Method for Carbon Black in Olefin Plastics
ASTM D 4218	Standard Test Method for Determination of Carbon Black Content in Polyethylene Compounds By the Muffle-Furnace Technique
ASTM D 4355	Standard Test Method for Deterioration of Geotextiles by Exposure to Light, Moisture and Heat in a Xenon Arc Type Apparatus
ASTM D 4491	Standard Test Methods for Water Permeability of Geotextiles by Permittivity
ASTM D 4533	Standard Test Method for Trapezoid Tearing Strength of Geotextiles
ASTM D 4595	Standard Test Method for Tensile Properties of Geotextiles by the Wide-Width Strip Method

ASTM D 4632	Standard Test Method for Grab Breaking Load and Elongation of Geotextiles
ASTM D 4716	Test Method for Determining the (In-plane) Flow Rate per Unit Width and Hydraulic Transmissivity of a Geosynthetic Using a Constant Head
ASTM D 4751	Standard Test Method for Determining Apparent Opening Size of a Geotextile
ASTM D 4833	Standard Test Method for Index Puncture Resistance of Geotextiles, Geomembranes, and Related Products
ASTM D 5035	Standard Test Method for Breaking Force and Elongation of Textile Fabrics (Strip Method)
ASTM D 5199	Standard Test Method for Measuring Nominal Thickness of Geosynthetics
ASTM D 5261	Standard Test Method for Measuring Mass per Unit Area of Geotextiles
ASTM D 5321	Standard Test Method for Determining the Coefficient of Soil and Geosynthetic or Geosynthetic and Geosynthetic Friction by the Direct Shear Method
ASTM F 904	Standard Test Method for Comparison of Bond Strength or Ply Adhesion of Similar laminates Made from Flexible Materials
ASTM G 154	Standard Practice for operating Fluorescent Light Apparatus for UV Exposure of Nonmetallic Materials

# GEOSYNTHETIC RESEARCH INSTITUTE (GRI)

GRI GC-7	Determination of Adhesion and Bond Strength of Geocomposites
GRI GC-8	Determination of the Allowable Flow Rate of a Drainage Geocomposite

# ENVIRONMENTAL PROTECTION AGENCY (EPA)

EPA/600/R-93/182 Daniel, D.E. and R.M. Koerner, (1993), Technical Guidance Document: Quality Assurance and Quality Control for Waste Containment Facilities,

#### 1.04 **DEFINITIONS**

- Engineer: The individual or firm responsible for the design and preparation of the Project's A. Contract Drawings and Specifications.
- В. Geocomposite Manufacturer (Manufacturer): The Manufacturer is the firm or corporation contracted for production of the GDL material to be used in the project. The Manufacturer shall produce a consistent product meeting the project specifications and shall provide quality control documentation for the product specified herein.
- C. Quality Control Laboratory (QCL): Party independent from the Manufacturer and Installer, hired by the Contractor, responsible for conducting laboratory tests on samples of geosynthetics obtained at the site or during manufacturing. The QCL shall have GRI certification.
- D. Installer: The Installer is the firm or corporation contracted by the Contractor for field handling, transporting, storing and deploying the GDL. The Installer shall be the Manufacturer or an approved Installer trained and certified to install the Manufacturer's product. The Installer shall be responsible for field handling, storing, placing, seaming, sampling, testing and other aspects of the GDL.
- E. Lot: A quantity of resin (usually the capacity of one rail car) used to manufacture polyethylene geocomposite rolls. The finished rolls will be identified by a roll number traceable to the resin lot.

#### 1.05 **QUALIFICATIONS**

A. Manufacturer: Manufacturer shall have manufactured a minimum of 10,000,000 square feet of polyethylene geocomposite material during the last year.

#### В Installer:

- 1. Installation shall be performed by a Manufacturer Approved Dealer/Installer and/or the Installer shall have installed a minimum of 1,000,000 square feet of geocomposite in the last 3 years.
- Installer shall have worked in a similar capacity on at least 3 projects similar in 2. complexity to the project described in the contract documents.
- 3. The Installation Supervisor shall have worked in a similar capacity on projects similar in size and complexity to the project described in the Contract Documents.

#### 1.06 MATERIAL LABELING, DELIVERY, STORAGE AND HANDLING

- A. Labeling: Each roll of geocomposite delivered to the site shall be wrapped and labeled by the Manufacturer. The label will identify:
  - 1. manufacturer's name
  - 2. product identification
  - 3. roll dimensions
  - 4. geotextile type
  - 5. finished product lot
  - 6. roll number

- B. Delivery: Rolls of geocomposite will be prepared to ship by appropriate means to prevent damage to the material and to facilitate off-loading.
- C. Storage and Handling: The Installer shall be responsible for the offloading, handling, storage and care of the GDL material from the time of delivery to the site until final acceptance of the completed work by the Contractor. Material storage and handling practices will meet the manufacturer's recommendations. The Installer shall take any necessary precautions to prevent damage to underlying layers during placement of the geocomposite.

#### 1.07 **SUBMITTALS**

Submit the following in accordance with Section 01330, "Submittal Procedures".

- A. Prior to transporting the GDL material to the Site, the Manufacturer shall submit the following information to the Engineer:
  - 1. Mill Certificate - Submit a copy of the mill certificate or affidavit signed by a legally authorized official of the Manufacturer for the GDL attesting that the GDL meets the physical and manufacturing requirements stated in this Specification Section
  - Sample One 12" x 12" sample of the GDL product. 2.
  - A copy of the Manufacturer's product specification data sheet listing test methods 3. and property values as listed in this Specification Section.
- В. The Installer shall submit to the Engineer the following information for the GDL delivered to the site:
  - Manufacturing quality control certificates for each shift's production, signed by the 1. responsible parties employed by the Manufacturer.
  - The quality control certificate shall include: 2.
    - Roll numbers and identification;
    - b. The results of quality control tests, including identification of the test methods, frequency used. As a minimum, the Manufacturing Quality Control test results and frequency of testing shall be as shown in Table 02372-4 in paragraph 2.2.
    - Manufacturer's recommendations for shipping, storage and handling. c.

#### 1.08 WARRANTY

- Material: Material shall be warranted, on a pro-rata basis against defects for a period of 1-A. year from the date of the geocomposite installation.
- В. Installation: Installation shall be warranted against defects in workmanship for a period of 1-year from the date of geocomposite completion.

#### GEOCOMPOSITE DRAINAGE MATERIAL 2.01

#### A. Bi-Planar Geocomposite

The bi-planar geocomposite shall be manufactured by extruding polyethylene two crossing strands to form a bi-planar drainage net structure with a non-woven geotextile bonded to both sides. The locations where bi-planar geocomposite is to be installed are shown on the Drawings. Provide a material meeting the requirements specified in Table 02374-1.

Table 02374-1

Bi-Planar Drainage Geocomposite			
Property	Test Method	Value <sup>(b)</sup>	
	Geonet Component (a)		
Thickness, mil	ASTM D 5199	300 (MAV)	
Density, g/cm <sup>3</sup>	ASTM D 1505	0.94 (MAV)	
Tensile Strength (MD), lb/in	ASTM D 5035	75 (MAV)	
Carbon Black Content, %	ASTM D 1603	2 to 3 (range)	
	or D 4218		
	eotextile Component (a)		
Mass Per Unit Area, oz/yd <sup>2</sup>	ASTM D 5261	6 (MARV)	
AOS, US Sieve (mm)	ASTM D 4751	70 (0.212) (MaxARV)	
Permittivity, sec <sup>-1</sup>	ASTM D 4491	1.5 (MARV)	
Flow Rate, gpm/ft <sup>2</sup>	ASTM D 4491	110 (MARV)	
Grab Tensile, lbs	ASTM D 4632	150 (MARV)	
Puncture Strength, lbs	ASTM D 4833	90 (MARV)	
	ASTM D 4355 or		
UV Resistance, % retained	. G 154	70 (MARV)	
	(after 500 hours)		
Geocomposite			
Ply Adhesion, lb/in (min.)	GRI GC-7 or	. 0.5 (MAV)	
	ASTM F 904 (mod)		
		(MAV)	
Transmissivity <sup>(c)</sup> , m <sup>2</sup> /sec	ASTM D 4716	1.25x10 <sup>-3</sup> @ gradient 0.20	
		1.1x10 <sup>-3</sup> @ gradient 0.33	

### Table 02374-1 Notes:

- (a) Component properties prior to lamination.
- (b) Values: minimum average values (MAV); minimum average roll value (MARV); maximum average roll value (MaxARV).
- (c) The normal compressive load shall be 1000 psf at hydraulic gradients 0.20 and 0.33. Testing boundary conditions shall be steel plate/soil/geocomposite/geomembrane/steel plate with a minimum seating time of 100 hours.

#### В. Resin

Resin shall be new first quality, compounded polyethylene resin. No post-consumer reclaimed polymer shall be added to the resin during the manufacture of the geonet material. Natural resin (without carbon black) shall meet the following additional minimum requirements provided in Table 02374-2.

Table 02374-2

Property	Test Method	Value
Density (g/cm3)	ASTM D 1505	>0.94
Melt Flow Index (g/10 min)	ASTM D 1238	<u>≤</u> 1.0

### C. Ties

Ties used to secure adjacent sheets of GDL shall be plastic fasteners or polymer braid. Metallic ties will not be allowed. Ties shall be yellow or white to facilitate inspection.

### D. Thread

Thread used to seam geotextile portion of GDL material shall be polymeric material with chemical resistance properties equal to or exceeding those of the geotextile. The thread shall be a different color than the geotextile to facilitate inspection.

### 2.02 MANUFACTURING QUALITY CONTROL

The geocomposite shall be manufactured in accordance with the Manufacturer's Quality Control Plan submitted to and approved by the Engineer. The GDL shall be tested according to the test methods and frequencies listed below:

Table 02374-3

GDL Manufacturing Quality Control Test Frequencies			
Characteristics	Test Method	Units	FREQUENCY
			Bi-Planar
Resin		T	
Polymer Density	ASTM D 1505	g/cm <sup>3</sup>	Once Per Lot
Melt Flow Index	ASTM D 1238	g/10 min	Once Per Lot
Geonet Test			
Thickness	ASTM D 5199	Mil	50,000 ft <sup>2</sup>
Carbon Black	ASTM D 4218 or	%	50,000 ft <sup>2</sup>
Tensile Strength, MD	ASTM D 4595	lbs/ ft	50,000 ft <sup>2</sup>
Geotextile Tests			
Mass per Unit Area	ASTM D 5261	oz/yd²	Every 100,000 ft <sup>2</sup>
Grab Tensile	ASTM D 4632	lbs.	Every 100,000 ft <sup>2</sup>
Puncture	ASTM D 4833	lbs.	Every 100,000 ft <sup>2</sup>
AOS, US Sieve	ASTM D 4751	Mm	Every 500,000 ft <sup>2</sup>
Permittivity	ASTM D 4491	sec-1	Every 500,000 ft <sup>2</sup>
UV Resistance	ASTM 4355 or G	%	Once per resin formulation
	154 (after 500 hrs)		
Geocomposite Tests			
Ply Adhesion	GRI GC-7 or ASTM	lbs/ in.	100,000 ft²
-	F 904(mod)		_
Transmissivity	ASTM D 4716	m <sup>2</sup> /sec	200,000 ft <sup>2</sup>

02374-6

### 2.3 SITE-SPECIFIC REQUIREMENTS

Conduct interface friction testing using site-specific soil and geomembrane materials. The test methods and required results shall be as outlined below

Table 02374-4

Drainage Geocomposite Site-Specific Properties <sup>(a)</sup>			
Property	Test Method	Minimum Value	
Interface –	ASTM D 5321	See Section 02372, "Cap	
Geocomposite/Geomembrane(b)(c)		Geomembrane Liner"	
Interface - Geocomposite/Protective	ASTM D 5321	Peak = 26 degrees	
Cover Soil (b)(c)		Residual = 22.5 degrees	
Bi-Planar <sup>(c)(d)(e)</sup>			
Transmissivity, m <sup>2</sup> /sec	ASTM D 4716	Table 02374-1	

### Table 02374-4 notes:

- (a) Site-specific testing shall be conducted at the frequency of 1 test/100,000 square feet unless otherwise noted.
- (b) Perform interface tests at normal stresses of 1.5, 3, and 4.5 psi with a displacement rate of at least 0.2 in/min, under inundated conditions, report peak and residual values.
- (c) Site-specific soils taken from samples used for borrow source testing in Specification 02315 will be provided to the QCL along with the Manufacturer provided geocomposite/geomembrane materials that are proposed to be used at the site. Site-specific soil material shall be compacted to 90% of density, as a percentage of the maximum dry density as determined by ASTM D 698 with the moisture content of a maximum of 3% wet of optimum

### PART 3 - EXECUTION

### 3.01 FAMILIARIZATION

Prior to implementing any of the work in the area to be lined, the Installer shall carefully inspect the installed work of all other areas and verify that work is complete to the point where the installation of the area may properly commence without adverse impact. If the Installer has any concerns regarding the installed work of other areas, he shall notify the Contractor.

### 3.02 PROTECTION

GDL in storage shall not be placed on the ground and shall be covered in such a manner as to keep it dry and out of direct sunlight.

### 3.03 INSTALLATION

A. General: GDL shall be installed in accordance with manufacturer's recommendations and as shown on the contract drawings and specified herein. Folds or excessive wrinkling of deployed GDL material shall be removed to the extent practicable. Minimize dragging of the GDL over the geomembrane during installation. No equipment shall be operated directly on the GDL surface. Cover soil shall be placed in such a manner as to prevent damaging or unnecessarily stressing the GDL.

- B. Handling and Placement:
  - 1. After the geomembrane has been installed, tested, and is approved by the Quality Control field representative, the surface shall be cleaned and free of excess dirt and debris.
  - The Installer shall handle the GDL in such a manner as to ensure it is not damaged.
     Precautions shall also be taken to prevent damage to underlying layers during the GDL placement.
  - 3. The predominant flow direction of the GDL is in the machine direction (roll direction) and the GDL should be installed in the direction of flow (deploying the GDL directly down the slope) unless an alternative drainage path is approved or specified by the Engineer.
  - 4. If the installation contains long, steep slopes, installation shall be conducted by using full length rolls from the top of the slope to the toe. At anchor trench locations, prevent compaction equipment from coming into direct contact with the GDL during trench backfilling.
  - 5. At obstructions or penetrations (pipes, wells, catch basins), the GDL shall be cut in a manner to fit around the object without a gap. Cut lower geotextile and geonet shall be in close contact with the object. Provide excess upper geotextile material at the penetration to allow the excess material to be tucked back under the GDL to protect the geonet core and prevent soil particles from migrating into the geonet core.
- C. Seaming Procedures: In general, no horizontal seams shall be allowed on sideslopes greater than 25 percent thus seams shall be along, not across, the slope, except as part of a patch. If horizontal seams are required, offset adjacent horizontal seams. At a minimum, the following requirements shall be met:
  - 1. Adjacent geocomposite shall be overlapped so that the geonet overlaps by 2 to 3 in, and geotextile overlap by at least 4 in.
  - 2. Tying shall be at a maximum of every 5 feet along the slope, every 6 in. in the anchor trench, and every 12 in. along end-to-end seams.
  - 3. When more than one layer of GDL material is installed, joints shall be staggered.
  - 4. Once geonet is tied, the geotextile of the GDL material shall be seamed on the top geotextile material. Geotextile seams shall be continuously sewn. Thermally bonded seaming may be permitted as approved by the Engineer. Spot sewing or bonding is not allowed. The Installer shall pay particular attention to seams to ensure that no earth cover material could be inadvertently inserted beneath the geotextile if applicable.
  - 5. Any sewing shall be done using polymeric thread with chemical and ultraviolet light resistance properties equal to or exceeding those of the geotextile. Sewing shall be done using sewing machines specifically designed for this purpose as recommended by the GDL manufacturer or as approved in writing by the Engineer.
  - 6. Thermally bonded seams may be bonded using hot plate, hot knife, or ultrasonic devices. Manual or automatic machine driven seaming devices may be used; however, machine driven seaming equipment is preferred. Locations where heat bonding has melted through either geotextile panel shall be repaired. Adjacent geotextile panels shall overlap 6-inches prior to seaming. The geotextile panels shall be completely clean prior to seaming. The geotextile panel edges shall lay flat against each other prior to seaming such that no gaps are formed in the seam. Heat seaming shall not be performed during rain or snow. Ambient temperatures for seaming should be above freezing, i.e. 32°F, unless it can be demonstrated that

satisfactory seams (comparable to seams conducted a higher temperatures without melt through) can be fabricated at lower temperatures. The use of a seaming board or slip sheet is recommended for some seaming operations. A seaming board or slip sheet may be a wood board or piece of geomembrane which is placed below the geotextile panels at the location of seaming. The board or sheet may be pulled with a rope or strap as seaming progresses. The purpose of the seaming board or slip sheet is to provide a firm, clean surface for seaming.

- 7. No end seams shall be installed in areas with 3H:1V slopes unless approved by the Engineer. Provide run-out of a minimum of 8 feet above 3H:1V slopes. Provide adequate anchorage on run-out prior to placing cover on 3H:1V slopes, to prevent sliding of GDL on the geomembrane liner.
- 8. Prior to seaming of the geotextile of the GDL, all ties shall be inspected by the Contractor and the Installer.
- D. Inspection: Prior to covering installed GDL with cover soils, all areas shall be inspected by the Contractor and the Installer. During the inspections, the Installer shall repair defect areas identified to the satisfaction of the Contractor. A surface verification form shall be prepared indicating covering of the GDL can be conducted following a successful inspection.
- E. Repair: Rips, tears, or damaged areas of the GDL shall be removed and patched. The patch for damaged geonet shall be secured to the deployed geonet by tying every 6 inches with plastic fasteners or polymeric braid. The patch shall be extended 12 inches beyond the edges of the damaged area.
- F. Cover Soil Placement:
  - 1. See Section 02315, "Earthwork" for additional requirements.
  - 2. Placement of the cover soil is recommended to proceed immediately. If cover soil placement can not be conducted immediately, cover the GDL with a temporary cover (black plastic sheeting). The GDL shall not be left exposed to sunlight for more than 2 weeks or as recommended by the GDL manufacturer.
- -- END OF SECTION--

# APPENDIX K

WORKER TRAINING MANUAL (Separate Bound Document)

# APPENDIX L

SHALLOW GROUNDWATER DOCUMENT (To be included when finalized)

# APPENDIX M

QUARTERLY GROUNDWATER AND SOIL CHROMIUM REMEDY MONITORING REPORT FORMAT



# Memo

Date:	
From:	
То:	
cc:	
Subject:	Quarterly Monitoring for [Quarter – Year] Study Area 5 – Sites 090/184 and 153 North

Amec Foster Wheeler is transmitting quarterly cap inspection reports, groundwater monitoring results, and Contingent Groundwater Extraction and Treatment System monitoring data [as applicable] for the [Quarter] of [Year] in accordance the Long Term Monitoring Plan (LTMP) for New Jersey City University (Sites 090/184) and the Former Morris Canal (Site 153 North). The attached monitoring records are being submitted in conformance with Section 4.1 of the LTMP.

### **NJCU Commercial AOC Cap Inspection**

The cap inspection reports for [Month and Year] for the NJCU Commercial Area and Site 153 North are provided in **Attachment A**.

[Discussion of inspection results and any disturbances to the cap during the reporting period.]

### **Groundwater Elevation Data**

Groundwater elevations were measured on [Date] to determine current conditions. A table containing groundwater elevation data and the groundwater elevation contour map from [Date] are provided in **Attachment B**.

[Brief discussion of groundwater flow and comparison to past results.]

### **Groundwater Quality Results**

Groundwater quality sampling of the shallow monitoring wells was performed on [Date]. Groundwater sampling results are shown on the figure in **Attachment C**.

[Brief discussion of data and comparison to past trends.]

### **Contingent Groundwater Extraction and Treatment System Monitoring Data**

The Sump B pump was activated on April 20, 2016. Monitoring has been conducted in accordance with the startup procedures as provided in the April 21, 2016 Memorandum (startup memo) regarding Sump B activation.

System monitoring data (e.g. flow rates, volume, and pressure) are provided in **Attachment D**. The average net yield of Sump B (i.e. the yield of the formation around the drain line) averaged approximately [rate] gpm during [Quarter] of [Year]. Pressure within the force main has remained consistent at [pressure] psi.

[Add information on Sump A metrics, if applicable.]
[Add further discussion or comparison to past trends.]

### Attachment A

Cap Inspection Monitoring Reports
[Month Year]

### **Attachment B**

Summary of Groundwater Elevation Data – [Date]
Groundwater Elevation Contour Map – [Date]



# Attachment D

Contingent GW Extraction and Treatment System Monitoring Data